

HISTORIC PRESERVATION ADVISORY **BOARD APPLICATION**

City of Rockwall Planning and Zoning Department 385 S. Goliad Street

CASE NUMBER	R: H2018-022
NOTE: THE APPLICATION IS NO	T CONSIDERED ACCEPTED BY THE
CITY UNTIL THE PLANNING DIR.	ECTOR HAS SIGNED BELOW.
DIRECTOR OF PLANNING	COLUMN TO THE PROPERTY OF THE PARTY OF THE P
DIRECTOR OF PLANNING	S:

Nockwall, Texas 73087	
APPLICATION:	CONTRIBUTING STATUS [SELECT APPLICABLE]: Landmarked Property High Contributing Property Medium Contributing Property Low Contributing Property Non-Contributing Property Won-Contributing Property CURRENT LAND USE OF THE SUBJECT PROPERTY: Residential Commercial
PROPERTY INFORMATION [PLEASE PRINT]	
Address 401 N Fannin St. K	Rockwall Tx 75087
Subdivision BF Boydstun	Lot C Block 122
,	PRINT/CHECK THE PRIMARY CONTACT/ORIGINAL SIGNATURES ARE REQUIRED]
Is the owner of the property the primary contact? 📓 Yes 🗌 No	Applicant(s) is/are: Owner Tenant Non-Profit Resident
Check this box if Owner and Applicant are the same.	Other, Specify: Fence Contractor
Owner(s) Name James + Peggy Ricketts	Applicant(s) Name Jagod Wicker DBA: RGC'S Over-1-
Owner(s) Name James & Peggy Ricketts Address 401 N Fannin St.	Address 4607 CR 2648
Rock wall, Tx 75087	Royse City Tx 75139
Phone (214) 455-6645	Royse (ity Tx 75/89 Phone (972) 400-1195
E-Mail Jricketts @ Wheel-source	
SCOPE OF WORK/REASON FOR EVALUATION REQU	UEST [PLEASE PRINT]
Construction Type [Check One] : Exterior Alteration	New Construction Addition Demolition
Relocations	Dother, Specify: Replace exterior picket fonce
Estimated Cost of Construction/Demolition of the Project (if	Applicable): \$ 9,000; 00
Local Landmark Evaluation & Designation requests indicate any acpresent conditions, status, current or past use(s), etc. Staff recommends with this application.	rate sheet of paper, describe in detail the work that will be performed on site. For dditional information you may have concerning the property, history, significance, mends that photographs of the interior and exterior of the property are submitted
Please see altoe hed memo.	
OWNER & APPLICANT STATEMENT [ORIGINAL SIGNATURI	ES REQUIRED!
I acknowledge that I have read this application and that all in	nformation contained herein is true and correct to the best of my knowledge.
Furthermore understand that it is necessary for me or a represent	ntative to be present at a public hearing for this case to be approved

Owner's Signature	Samo K	ulette	Applicant's Signature		The
-------------------	--------	--------	-----------------------	--	-----



HISTORIC PRESERVATION ADVISORY BOARD **APPLICATION PACKET**

City of Rockwall Planning and Zoning Department 385 S. Goliad Street Rockwall, Texas 75087

NOTE: There is <u>NO APPLICATION FEE</u>, monetary or otherwise, associated with submitting a request to the Historic Preservation Advisory Board.

CERTIFICATE OF APPROPRIATENESS (COA)

A Certificate of Appropriateness (COA) is a document awarded by the Historic Preservation Advisory Board (HPAB) certifying that the proposed actions of a property owner meet the intent of the ordinances and guidelines stipulated by the Unified Development Code (UDC) and approved by the City Council for historic properties. Individuals owning property that is partially or wholly located within a historic district may be required to obtain a COA if the property (1) has been designated as a contributing property or (2) is within 200 feet of a contributing property.

CO. annest mithig 50 days from annist of a second-tell and lighting

board not take action on a COA request within 60 days from receipt of a completed application and supporting documentation. Should the board not take action within a 60 day period the COA shall be automatically referred to City Council for action.
Submittal Criteria: Applicant's Letter: A letter from the owner/applicant explaining the reason for the request. Site Plan, Survey or Plot Plan: Showing the layout and proposed changes of the property. Photographs: Digital or analog photos will be accepted by staff. Building Elevations: showing all the proposed changes to existing buildings on site. Material List: which shows all proposed material (sample boards are encouraged).
REQUEST FOR LOCAL LANDMARK EVALUATION & DESIGNATION
The City Council, upon recommendation by the HPAB and Planning & Zoning Commission, may designate a property as a local landmark through the approval of a zoning ordinance providing the request meets the criteria listed below. When a property has been designated as a local landmark, the site shall bear a medallion on the primary structure identifying it as a historic property.
Upon designation of a property as a local landmark, the designation should be recorded in the tax records of the city, and added to the city's official zoning maps. Staff will provide additional information concerning the designation and the historic medallion award.
Note: Properties that are listed as a Recorded Texas Historical Landmark (RTHL), State Archeological Landmark (SAL) or listed on the National Register of Historic Places (NR) shall be designated as recognized local landmarks.
Submittal Criteria: Applicant's Letter: A letter from the owner/applicant explaining the reason for the request. Site Plan, Survey or Plot Plan: Showing the layout of the property. Photographs: Digital or analog photos will be accepted by staff.
BUILDING PERMIT WAIVER AND REDUCTION PROGRAM
The Building Permit Waiver and Reduction Program grants the HPAB the authority to approve a reduction or a waiver to required building permit fees for properties within the Old Town Rockwall (OTR) Historic District, Planned Development District 50 (PD-50), the Southside Residential Neighborhood Overlay (SRO) District, and the Downtown (DT) District. An eligible property is defined as a commercial property located in the OTR, PD-50, SRO, or DT District or a residential property in the OTR or the SRO that involves a project with minimum investment of \$5,000.00 and includes exterior improvements. Landmarked and Contributing properties shall be eligible for a full waiver of building permit fees. All other Non-Contributing properties shall be eligible for a reduction up to 50% of the required building permit fee.
Submittal Criteria: Applicant's Letter: A letter from the owner/applicant explaining the reason for the request. Scope of Work: Description or construction documents outlining the work being proposed. Supporting Information: Any additional information necessary for the HPAB to make a determination of the request.
SMALL MATCHING GRANTS PROGRAM
The Small Matching Grants Program grants the HPAB the authority to approve small matching grants up to \$1,000.00 to properties within the Old Town Rockwall (OTR) Historic District and Southside Residential Neighborhood Overlay (SRO) District. Properties considered to be <i>Contributing</i> or <i>Landmarked</i> properties shall be eligible for grants up to \$1,000.00, and <i>Non-Contributing</i> properties shall be eligible for grants up to \$500.00.

Projects eligible for this program shall only include those projects proposing improvements to the exterior of a property that will be visible from the s and/or

<u>street.</u> Examples of these projects include but are not limited to landscaping, painting, replacement of windows, replacement of sidewalk
driveways, and etcetera. The program shall be active until all grant money has been allocated for the current fiscal years' budget.
Submittal Criteria:
Applicant's Letter: A letter from the owner/applicant explaining the reason for the request.

Scope of Work: Description or construction documents outlining the work being proposed.

Supporting Information: Any additional information necessary for the HPAB to make a determination of the request.

PLANNING AND ZONING CASE CHECKLIST

City of Rockwall Planning and Zoning Department 385 S. Goliad Street Rockwall, Texas 75087

P&Z DATE CC DATE APPROVED/DENIED ARCHITECTURAL REVIEW BOARD DATE______ HPAB DATE | PARK BOARD DATE_____ ☐ COPY OF ORDINANCE (ORD.#) **ZONING APPLICATION** ☑ APPLICATIONS ☐ RECIEPT ☐ SPECIFIC USE PERMIT ☐ ZONING CHANGE ☐ HOA MAP □ PD CONCEPT PLAN ☐ PON MAP ☐ PD DEVELOPMENT PLAN ☐ FLU MAP □ NEWSPAPTER PUBLIC NOTICE ☐ 500-FT. BUFFER PUBLIC NOTICE ☐ PROJECT REVIEW ☐ STAFF REPORT SITE PLAN APPLICATION ☐ CORRESPONDENCE ☐ SITE PLAN ☐ COPY-ALL PLANS REQUIRED □ LANDSCAPE PLAN ☐ COPY-MARK-UPS ☐ TREESCAPE PLAN ☐ CITY COUNCIL MINUTES-LASERFICHE ☐ PHOTOMETRIC PLAN ☐ MINUTES-LASERFICHE □ BUILDING ELEVATIONS ☐ PLAT FILED DATE_____ ☐ MATERIAL SAMPLES ☐ CABINET #_____ □ COLOR RENDERING ☐ SLIDE #____ NOTES: PLATTING APPLICATION ☐ MASTER PLAT □ PRELIMINARY PLAT ☐ FINAL PLAT ☐ REPLAT ☐ ADMINISTRATIVE/MINOR PLAT ZONING MAP UPDATED □ VACATION PLAT ☐ LANDSCAPE PLAN

☐ TREESCAPE PLAN

CITY OF ROCKWALL HISTORIC PRESERVATION ADVISORY BOARD (HPAB) MEMO

AGENDA DATE: 12/20/2018

APPLICANT: James and Peggy Ricketts

AGENDA ITEM: H2018-024; Small Matching Grant for 401 N. Fannin

SUMMARY:

Hold a public hearing to discuss and consider a request by Jarod B. Wicker of RGC's Over-Hauling on behalf of James and Peggy Ricketts for a Small Matching Grant for an exterior fence replacement on a High-Contributing Property zoned Single-Family 7 (SF-7) District, situated within the Historic Overlay (HOV) District, addressed as 401 N. Fannin Street, further identified as Lot C, Block 122, B. F. Boydston Addition, City of Rockwall, Rockwall County, Texas, and take any action necessary.

CHARACTERISTICS OF THE PROJECT:

The applicant is requesting the approval of a Small Matching Grant in conjunction with a Building Permit Fee Waiver [H2018-023] and a Certificate of Appropriateness (COA) [H2018-022] for the purpose of replacing an exterior fence on a High-Contributing Property that is located within the Old Town Rockwall (OTC) Historic District and addressed as 401 N. Fannin Street.

The subject property is recognized as a *High-Contributing Property*, which indicates the property retains a high degree of architectural and physical integrity, and possesses strong associations with the historic context. The home is approximately 2,447 sq. ft., and – based on the 2017 Historic Resources Survey – the main area was considered to have been constructed in the Folk Victorian style in 1905. The property is zoned Single Family 7 (SF-7) District and is located on the northwest corner of N. Fannin Street and N. Olive Street. The applicant has stated that the purpose of the replacement is to restore the exterior fencing of the subject property which is currently showing significant signs of rot and decay.

In March 2019, the City Council approved *Resolution No. 16-09*, establishing the *Small Neighborhood Matching Grants Program*, allowing matching grants to encourage small projects for *Contributing Properties* or properties located within the City's historic district or the Southside Residential Neighborhood Overlay (SRO) District. In order for a *Contributing Property* to be eligible for the *Small Neighborhood Matching Grants Program*, the proposed project must include improvements to the exterior of the property visible to the street (*e.g. landscaping, replacing windows, painting, etc.*). Based on the applicant's scope of work, and the estimated valuation of approximately \$9,000.00 for the entire project, the fence repair/replacement and the painting of the fence would qualify for a matching grant of up to \$1,000.00. As of December 13, 2018, the Historic Preservation Advisory Board (HPAB) has approved one (1) small matching grant for FY2019. Should this request be approved, the Small Neighborhood Matching Grant funds would be reduced to \$4,000.00.

RECOMMENDATIONS:

Based on the applicant's proposed scope of work and the High Contributing status of the subject property, the applicant is eligible for a small neighborhood matching grant; however, this request is a discretionary decision for the Historic Preservation Advisory Board (HPAB). If the HPAB chooses to approve the request, staff would offer the following condition of approval:

1) Any construction, building or demolition necessary to complete this request must conform to the requirements set forth by the Unified Development Code, the International Building Code, the Rockwall Municipal Code of Ordinances, city adopted engineering and fire codes and with all other applicable regulatory requirements administered and/or enforced by the state and federal government.





City of Rockwall Planning & Zoning Department 385 S. Goliad Street

Planning & Zoning Department 385 S. Goliad Street Rockwall, Texas 75032 (P): (972) 771-7745 (W): www.rockwall.com The City of Rockwall GIS maps are continually under development and therefore subject to change without notice. While we endeavor to provide timely and accurate information, we make no guarantees. The City of Rockwall makes no warranty, express or implied, including warranties of merchantability and fitness for a particular purpose. Use of the information is the sole responsibility of the user.



Attention: Historic Preservation Advisory Board for the City of Rockwall

Property Details:


- Owners: James & Peggy Ricketts
- 401 N Fannin Rockwall Tx 75087
- Property Type Parcel, Residential
- Subdivision B F Boydstun
- Tract C
- Block 122
- Lot C
- Year Built 1905


This letter is being written on behalf of the current property owners, James & Peggy Ricketts. RGC's Over-Hauling is requesting a fence permit for the newly remodeled structure located at the above address. The current fence on the street side of the above address is a 3 foot tall, gothic picket fence which is presently needing to be restored. The linear measurement of the existing picket fence is 280 feet which includes a total of 2 walk gates and 2 sliding gates which will be an upgrade to the current overall design. RGC's Over-Hauling will rebuild the current fence matching the present style and color with some required upgrades in order to stay code compliant. The current posts holding up the fence are a standard 4x4 treated pine which are showing significant signs of rot and decay. RGC's Over-Hauling will set steel galvanized posts on 8 foot centers in a minimum of 2 foot of concrete. Treated 2x4 rails will then be attached to the posts once concrete has cured at which time the gothic picket will be nailed to the rails matching the present design. In reference to the sliding gates at each driveway entrance, the frame will be a welded galvanized steel mounted onto a v track slide system. Each gate will be slightly offset from each other and slide inward to the open position resting in the center area between both driveway's. Rails and pickets will directly match the remainder of the fence for uniformity. Once construction of the new fence has been completed, both sides will be painted a bright white to resemble the current color.

Sincerely,

Jarod B. Wicker RGC's Over-Hauling (972) 400-1195 RGCOH@yahoo.com

Original Town Historic District Contributing Properties City of Rockwall, Texas Planning & Zoning Department VE OA MAP LEGEND Original Town ☐ High Contributing: Landmarked Historic District 501 Austin Street High Contributing 104 N Clark Street PD-50 202 N Clark Street Medium Contributing 311 S Fannin Street 300 Munson Street Low Contributing 410 S Fannin Street 310 S Fannin Street 300 Non-Contributing 302 S Fannin Street 401 N Fannin Street 601 N Fannin Street The City of Rockwall GIS maps are continually under development 506 N Goliad Street and therefore subject to change without notice. While we endeavor 602 Kernodle Street to provide timely and accurate information, we make no guarantees. 501 Kernodle Street The City of Rockwall makes no warranty, express or implied, including 302 Margaret Street warranties of merchantability and fitness for a particular purpose. 301 Margaret Street Use of the information is the sole responsibility of the user. 16 402 Munson Street 17 308 Munson Street 14 105 Olive Street 18 604 E Rusk Street 404 E Rusk Street 401 E Rusk Street 611 E Rusk Street 501 Storrs Street 602 Storrs Street 25 505 E Washington Street 605 E Washington Street 26 20 27 601 Williams Street 28 304 Williams Street 505 Williams Street 504 Williams Street 31 602 Williams Street **Medium Contributing:** 710 Hartman Street 501 Munson Street 408 Munson Street 6 304 Star Street 31 10 402 Williams Street 310 Williams Street 608 Washington Street 307 S Clark Street 201 S Clark Street 306 N Clark Street 407 S Fannin Street 313 S Fannin Street 306 S Fannin Street 601 E Washington Street 609 E Washington Street 605 E Rusk Street 18 16 406 E Rusk Street 603 E Rusk Street 12 602 N Goliad Street 9 25 14 26 702 N Goliad Street 502 N Goliad Street 303 Denison Street □ Low Contributing: 406 Star Street 306 Williams Street 317 S Fannin Street 411 S Fannin Street 301 S Clark Street 401 S Clark Street 602 E Washington Street 405 E Washington Street 503 E Washington Street 8 402 E Washington Street 601 E Rusk Street 502 E Rusk Street 16 5 507 F Rusk Street 17 810 N Goliad Street 305 Denison Street ■ Landmarked Properties: 109 St Marys Street 925 N Goliad Street 908 N Goliad Street 912 N Goliad Street 902 N Goliad Street 102 S Goliad Street 100 E Fannin Street 506 Barnes Street





















February 26, 2019

ATTN: JAROD WICKER JAROD WICKER 4607 CR 2648, Royse City, Tx 75189

RE:

HISTORIC (H2018-024), 401 N. Fannin Street

To Whom It May Concern:

On 12/28/2018, the Historical Preservation Advisory Board (HPAB) voted to approve Case No. H2018-024 with the following conditions of approval:

HISTORIC PRESERVATION ADVISORY BOARD (HPAB):

On December 20, 2018, the Historic Preservation Advisory Board's (HPAB's) motion to approve a small matching grant for the purpose of replacing an existing fence passed by a vote of 4-0 with Board Members Bowlin, Mishler, and Francisco absent.

Please feel free to contact me if you have any additional questions concerning this request. Our office hours are 8:00 a.m. to 5:00 p.m., Monday through Friday, and our phone number is (972) 771-7745. Additionally, our offices are located on the first floor of the City Hall, which is located385 S. Goliad Street, Rockwall, Texas 75087.

Sincerely,

Senior Planner

Planning & Zoning Department

City of Rockwall