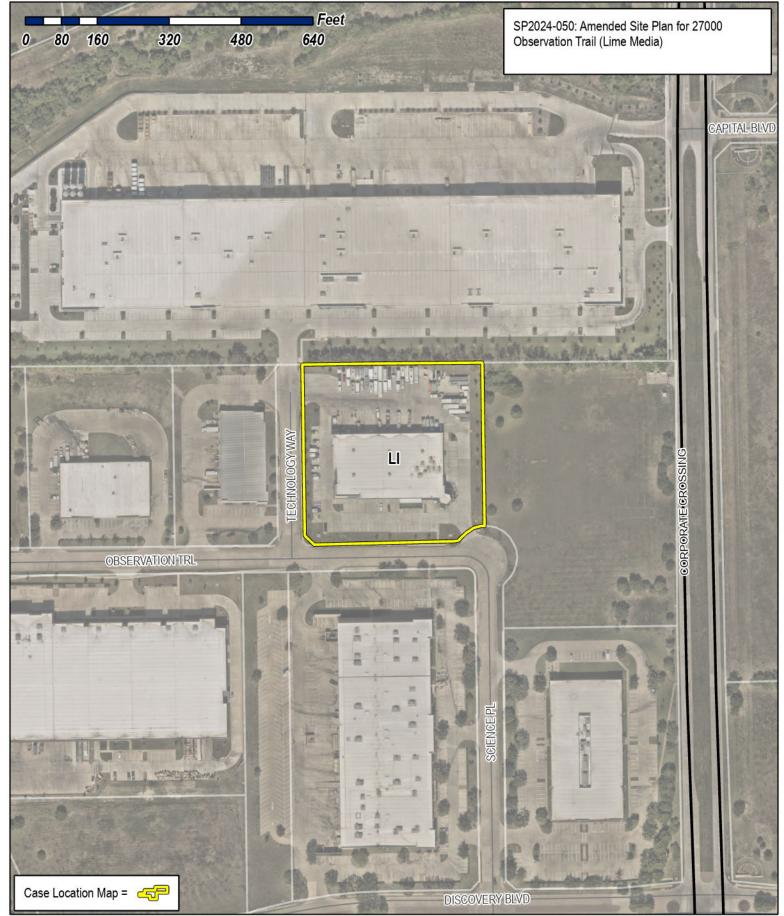
	DEVELOPMENT APPLICA City of Rockwall Planning and Zoning Department 385 S. Goliad Street Rockwall, Texas 75087	TION	PLANN <u>NOTE:</u> CITY U SIGNE DIREC	FF USE ONLY INING & ZONING CASE NO. E: THE APPLICATION IS NOT CONSIDERED ACCEPTED BY THE UNTIL THE PLANNING DIRECTOR AND CITY ENGINEER HAVE IED BELOW. CTOR OF PLANNING: ENGINEER:
PLEASE CHECK THE A	APPROPRIATE BOX BELOW TO INDICATE THE TYPE OF	DEVELOPME	NT REQ	QUEST [SELECT ONLY ONE BOX]:
PRELIMINARY P FINAL PLAT (\$30 REPLAT (\$300.0 AMENDING OR I PLAT REINSTAT SITE PLAN APPLIC SITE PLAN (\$250	\$100.00 + \$15.00 ACRE) <sup>1</sup> PLAT (\$200.00 + \$15.00 ACRE) <sup>1</sup> 00.00 + \$20.00 ACRE) <sup>1</sup> 0 + \$20.00 ACRE) <sup>1</sup> 0 + \$20.00 ACRE) <sup>1</sup> MINOR PLAT (\$150.00) 'EMENT REQUEST (\$100.00)	☐ ZONII ☐ SPEC ☐ PD DE OTHER / ☐ TREE ☐ VARIA NOTES: * IN DETER PER ACRE / * A \$1,000	NG CHAI IFIC USE EVELOPI APPLICA REMOV ANCE RE MINING THI MOUNT. F 00 FEE W	CATION FEES: ANGE (\$200.00 + \$15.00 ACRE) 1 SE PERMIT (\$200.00 + \$15.00 ACRE) 1 * 2 PMENT PLANS (\$200.00 + \$15.00 ACRE) 1 FATION FEES: VAL (\$75.00) REQUEST/SPECIAL EXCEPTIONS (\$100.00) 2 HE FEE, PLEASE USE THE EXACT ACREAGE WHEN MULTIPLYING BY THE FOR REQUESTS ON LESS THAN ONE ACRE, ROUND UP TO ONE (1) ACRE. WILL BE ADDED TO THE APPLICATION FEE FOR ANY REQUEST THAT ICTION WITHOUT OR NOT IN COMPLIANCE TO AN APPROVED BUILDING
PROPERTY INFO	RMATION [PLEASE PRINT]			
ADDRESS	hive offere here	1		
SUBDIVISION	Rochwall Technology P	ack		LOT I BLOCK E
GENERAL LOCATION	Rochward Technology P. Phase I Rochward Tec	hnolog	41	Park
ZONING. SITE PL	AN AND PLATTING INFORMATION [PLEASE	•	/ '	
CURRENT ZONING		CURREN	IT USE	LI
PROPOSED ZONING		PROPOSE	DUSE	4 my incidental display
ACREAGE	3.434 LOTS [CURRENT]			LOTS [PROPOSED]
REGARD TO ITS A	PLATS: BY CHECKING THIS BOX YOU ACKNOWLEDGE THA	T DUE TO TH AFF'S COMME	E PASSA NTS BY	AGE OF <u>HB3167</u> THE CITY NO LONGER HAS FLEXIBILITY WITH THE DATE PROVIDED ON THE DEVELOPMENT CALENDAR WILL
	ANT/AGENT INFORMATION [PLEASE PRINT/CHEC			
	JC4H Hadings, un - una Ha Series		1	Lime Media Group, Inc.
CONTACT PERSON	ficere filoo	ONTACT PER		HEATH HILL
ADDRESS	2700 Observation Teail	ADDI	RESS	2700 observation trais
	hochange 14 18 12	CITY, STATE		1-0-1000
	469-446-4160		2.5	10
E-MAIL	heath @ lime - media. Lom	E	-MAIL	heath @ lime - media. com
	CATION [REQUIRED] SIGNED AUTHORITY, ON THIS DAY PERSONALLY APPEARED ON ON THIS APPLICATION TO BE TRUE AND CERTIFIED THE F	ollowing:		[OWNER] THE UNDERSIGNED, WHO
\$	TO COVER THE COST OF THIS APPLICATION, HAS 20 BY SIGNING THIS APPLICATION, I AGREE	BEEN PAID TO THAT THE CIT LSO AUTHORIZ	THE CITY Y OF ROC ZED AND	CKWALL (I.E. "CITY") IS AUTHORIZED AND PERMITTED TO PROVIDE D PERMITTED TO REPRODUCE ANY COPYRIGHTED INFORMATION
	AND SEAL OF OFFICE ON THIS THE <u>11</u> DAY OF <u>Dec</u> OWNER'S SIGNATURE	cember	20 <u>29</u>	MELINDA JEAN CLARK Notary Public, State of Texas Comm. Expires 01-23-2027 Notary ID 126071873
	VELOPMENT APPLICATION + CITY OF ROCKWALL + 385 SOU	TH GOLIAD ST	REET • R	ROCKWALL TX 75087 • [P] (972) 771-7745



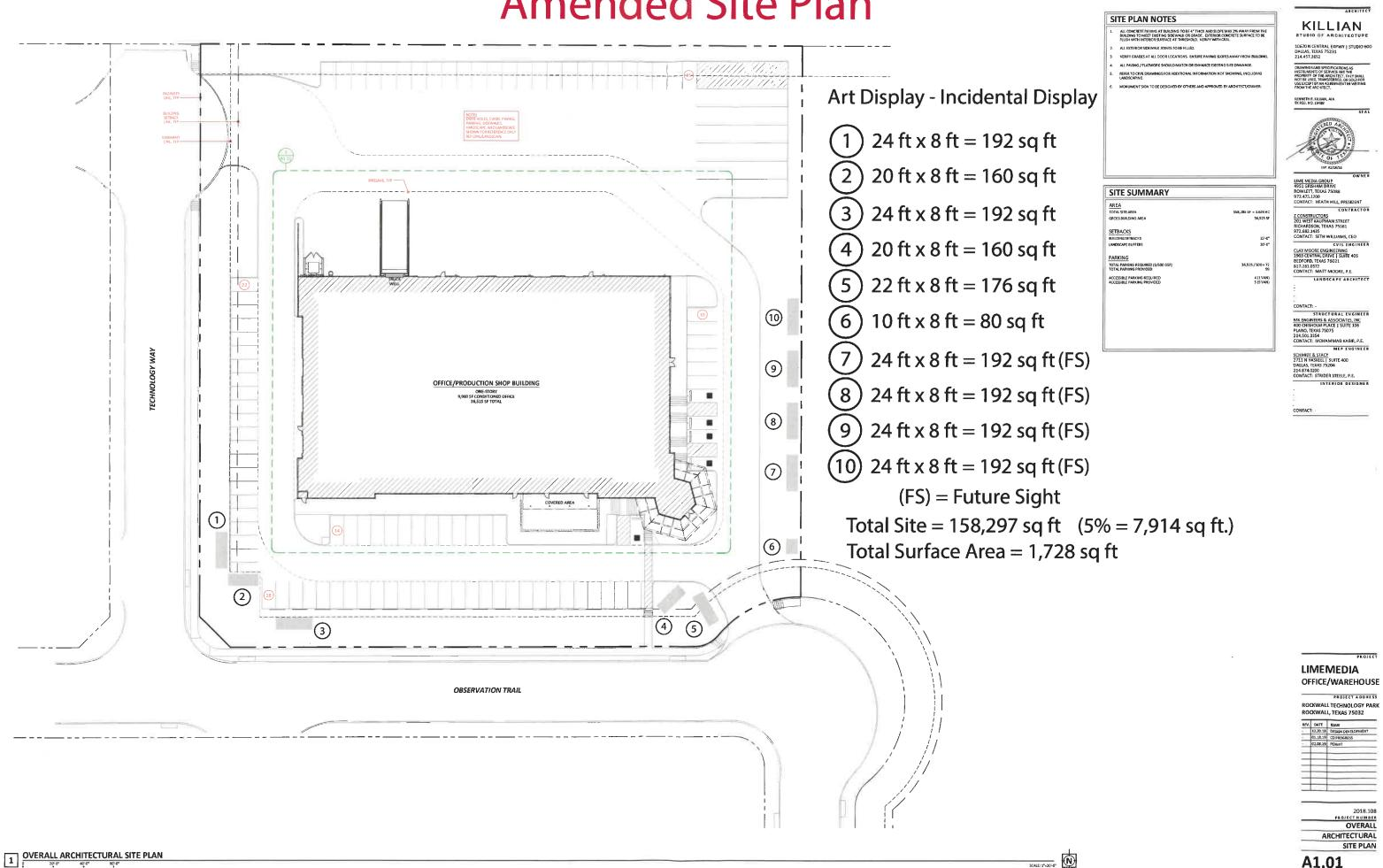


City of Rockwall Planning & Zoning Department 385 S. Goliad Street Rockwall, Texas 75087 (P): (972) 771-7745 (W): www.rockwall.com

The City of Rockwall GIS maps are continually under development and therefore subject to change without notice. While we endeavor to provide timely and accurate information, we make no guarantees. The City of Rockwall makes no warranty, express or implied, including warranties of merchantability and fitness for a particular purpose. Use of the information is the sole responsibility of the user.




## **Amended Site Plan**



PROJECT ADDR				
ROCKWALL TECHNOLOGY P ROCKWALL, TEXAS 75032				
REV.	DATE	KSDF		
	12.20.18	DESIGN DEVELOPMEN		
-	01.18.19	CD PROGRESS		
-	02.08.19	PERMIT		
_				
-3				
_	-			











Netflix's "Spellbound" Monster Trucks







Netflix's "Spellbound" Monster Trucks