

### CASE COVER SHEET

City of Rockwall Planning and Zoning Department 385 S. Goliad Street Rockwall, Texas 75087

PLANNING & ZONING CASE NO.

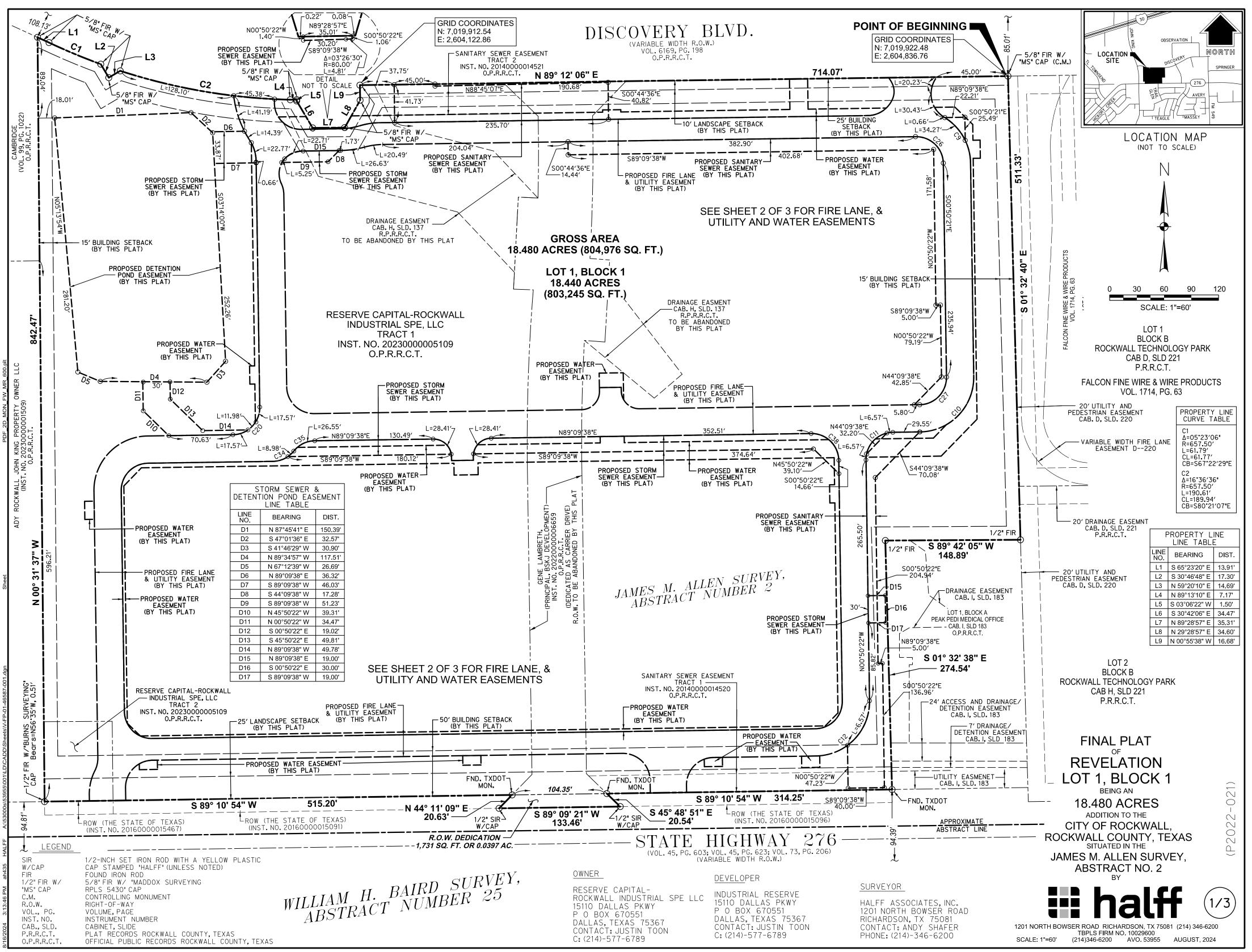
**PLANNING & ZONING FEE** 

PLATTING APPLICATION MASTER PLAT PRELIMINARY PLAT FINAL PLAT REPLAT AMENDING OR MINOR PLAT PLAT REINSTATEMENT REQUEST SITE PLAN APPLICATION SITE PLAN AMENDED SITE PLAN/ELEVATIONS/LANDSCAPING	ZONING APPLICATION ZONING CHANGE SPECIFIC USE PERMIT PD DEVELOPMENT PLAN OTHER APPLICATION TREE REMOVAL VARIANCE REQUEST/SPECIAL EXCEPTIONS
---	---

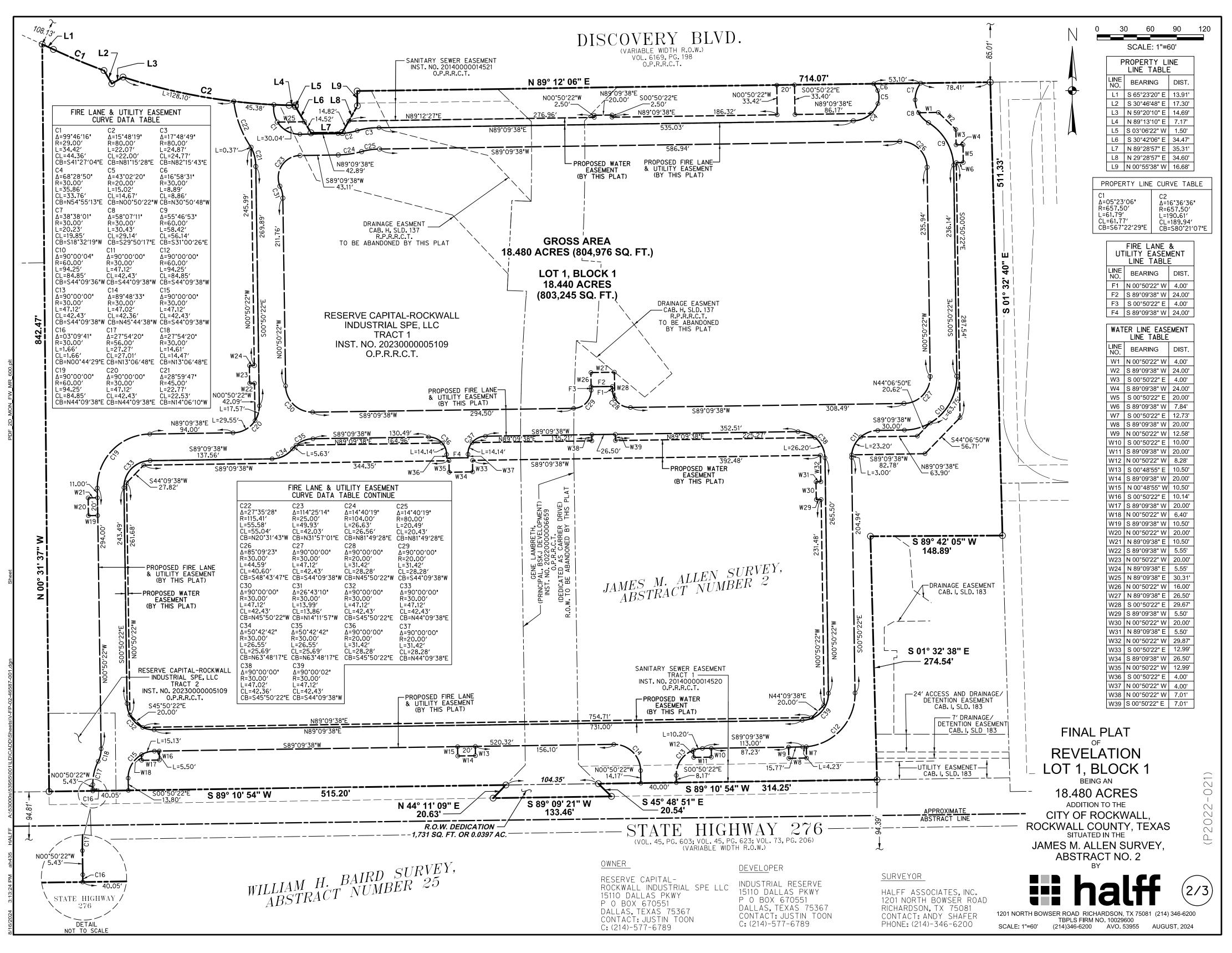
### **RECORD OF RECOMMENDATIONS, VOTING RECORDS, AND CONDITIONS OF APPROVAL**

ARCHITECTURE REVIEW BOARD	CITY COUNCIL READING #2
PLANNING AND ZONING COMMISSION	CONDITIONS OF APPROVAL
CITY COUNCIL READING #1	NOTES

PLEASE CHECK THE	DEVELOPMENT APPLICATION City of Rockwall Planning and Zoning Department 385 S. Goliad Street Rockwall, Texas 75087			STAFF USE ONLY   PLANNING & ZONING CASE NO.   NOTE: THE APPLICATION IS NOT CONSIDERED ACCEPTED BY THE   CITY UNTIL THE PLANNING DIRECTOR AND CITY ENGINEER HAVE   SIGNED BELOW.   DIRECTOR OF PLANNING:   CITY ENGINEER:   NT REQUEST ISELECT ONLY ONE BOXI:					
PLATTING APPLICATION FEES:   MASTER PLAT (\$100.00 + \$15.00 ACRE) 1   PRELIMINARY PLAT (\$200.00 + \$15.00 ACRE) 1   FINAL PLAT (\$300.00 + \$20.00 ACRE) 1   REPLAT (\$300.00 + \$20.00 ACRE) 1   AMENDING OR MINOR PLAT (\$150.00)   PLAT REINSTATEMENT REQUEST (\$100.00)			ZONING APPLICATION FEES:   ZONING CHANGE (\$200.00 + \$15.00 ACRE) 1   SPECIFIC USE PERMIT (\$200.00 + \$15.00 ACRE) 1   PD DEVELOPMENT PLANS (\$200.00 + \$15.00 ACRE) 1   OTHER APPLICATION FEES:   TREE REMOVAL (\$75.00)   VARIANCE REQUEST/SPECIAL EXCEPTIONS (\$100.00) 2						
SITE PLAN APPLICATION FEES:			PER ACRE 2: A \$1,000	amount. Fo . <u>00</u> fee wil	R REQUESTS ON LE	THE EXACT ACREAG ESS THAN ONE ACRE HE APPLICATION FI NOT IN COMPLIANCE	, round up to ( Ee for any re	ONE (1) ACRE. EQUEST THAT	
PROPERTY INFO	ORMATION [PLEASE PRINT]								
ADDRES	1775 STATE HIG	HWAY 276, ROC	CKWALL,	TX 7	5032				
SUBDIVISIO	REVELATION				LOT	1	BLOCK	1	
GENERAL LOCATIO	LAMBRETH TRA	LAMBRETH TRACT EAST OF JOHN KING			WEEN DIS	SCOVERY	BLVD.	& SH 276	
ZONING. SITE PI	LAN AND PLATTING IN		PRINTI						
				IT USE	USE LAND / AG				
PROPOSED ZONING	LIGHT INDUSTRI	AL	PROPOSE						
ACREAGE	18.48	LOTS [CURRENT]	1		LOTS	S [PROPOSED]	1		
REGARD TO ITS	<u>D PLATS</u> : BY CHECKING THIS BO APPROVAL PROCESS, AND FAILU DENIAL OF YOUR CASE.	X YOU ACKNOWLEDGE TH IRE TO ADDRESS ANY OF S	AT DUE TO TH TAFF'S COMMI	E PASSA ENTS BY T	GE OF <u>HB3167</u> T HE DATE PROVI	HE CITY NO LON DED ON THE DE\	NGER HAS FL /ELOPMENT (	exibility with Alendar Will	
OWNER/APPLIC	ANT/AGENT INFORMA	TION [PLEASE PRINT/CHE	CK THE PRIMA	RY CONT/	ACT/ORIGINAL SI	GNATURES ARE	REQUIRED]		
	Reserve Capital - Rover	vall Industrial PE	🗖 APPLI	CANT					
CONTACT PERSON	Justin Toon		CONTACT PE	RSON					
ADDRESS	12404 Park Central	Dr	ADD	RESS					
	Ste 250.5								
CITY, STATE & ZIP	Dallos, TX 75251		CITY, STATE						
PHONE	214-988-1360		PI	IONE					
E-MAIL	Justin@reserve Cappa	rtnes.com	E	-MAIL					
BEFORE ME, THE UNDER	CATION [REQUIRED] RSIGNED AUTHORITY, ON THIS D/ ION ON THIS APPLICATION TO BE			FR	iley	[OWNER]	THE UNDER	signed, who	
SUBMITTED IN CONJUNCT	20 <b>24</b> . By Signing D Within this Application to FION WITH THIS APPLICATION, IF SU AND SEAL OF OFFICE ON THIS T	ST OF THIS APPLICATION, HAS STHIS APPLICATION, I AGREE THE PUBLIC. THE CITY IS CH REPRODUCTION IS ASSOC	BEEN PAID TO THAT THE CIT ALSO AUTHORI CIATED OR IN RE	THE CITY OF Y OF ROCH	F ROCKWALL ON	THIS THE ) IS AUTHORIZED R PUBLIC INFORM Nota State My C	AND PERMITT	DAY OF ED TO PROVIDE ERICK	
	OWNER'S SIGNATURE	John &	M			MISSION EXPIRES	12/1	20/2027	
Di	EVELOPMENT APPLICATION • CI	Y OF ROCKWALL • 385 SOL	JTH GOLIAD ST	REET • RC	CKWALL, TX 750	087 • [P] (972) 7	71-7745		







WHEREAS RESERVE CAPITAL-ROCKWALL INDUSTRIAL SPE, LLC, IS THE OWNER OF A TRACT OF land in the County of Rockwall. State of Texas, said tract being described as follows:

BEING a tract of land situated in the James M. Allen Survey, Abstract Number 2, City of Rockwall, Rockwall County, Texas, and being all of Tract 1 and Tract 2 as described in Special Warranty Deed to Reserve Capital-Rockwall Industrial SPE, LLC as recorded in Instrument Number 20230000005109 of the Official Public Records of Rockwall County, Texas (O.P.R.R.C.T.), and being more particularly described as follows:

BEGINNING at a found 5/8-inch iron rod with plastic cap stamped "Maddox Surveying RPLS 5430" (hereinafter referred to as "with Maddox cap") at the northeast corner of said Tract 1, being the northwest corner of Lot 1, Block B, Rockwall Technology Park, an addition to the City of Rockwall recorded in Cabinet D, Slide 221 P.R.R.C.T. and being in the south right-of-way line of Discovery Boulevard as described in Special Warranty Deed to the City of Rockwall recorded in Volume 6169. Page 198 O.P.R.R.C.T.;

THENCE South 01 degree 32 minutes 40 seconds East, departing said south right-of-way line, with the east line of said Tract 1 and with the west line of said Rockwall Technology Park, passing at a distance of 452.28 feet a found 1/2-inch iron rod with plastic cap stamped Weir & Assoc. Inc." at the southwest corner of said Lot 1 and the northwest corner of Lot 2, of said Block B, and continuing, in all a total distance of 511.33 feet to a found 1/2-inch iron rod for the northeast corner of Lot 1 Block A, Peak Pedi Medical Office, an addition to the City of Rockwall recorded in Cabinet I, Slide 183 O.P.R.R.C.T.:

THENCE South 89 degrees 42 minutes 05 seconds West, with the north line of said Lot 1, Block A, a distance of 148.89 feet, to a found 1/2-inch iron rod for the northwest corner of said Lot 1, Block A;

THENCE South 01 degree 32 minutes 38 seconds East, with the west line of said Lot 1, Block A, a distance of 274.54 feet to a found 5/8-inch iron rod with a pink plastic TxDot cap (hereafter referred to as "found TxDot Monument") for the southeast corner of the herein described tract, and being the northeast corner of a called 0.108 acre Right-of-Way dedication to the State of Texas for FM 276 (a variable width right-of-way) as recorded in Instrument Number 20160000015096 O.P.R.R.C.T.;

**THENCE** with the north right-of-way line of said FM 276 and south line of said Tract 1, the following courses and distances:

South 89 degrees 10 minutes 54 seconds West, a distance of 314.25 feet to a found TxDot Monument in the east line of an abandoned 1.2654 acre right-of-way formerly known as Carrier Drive, and the northwest corner of said 0.108 acre right-of-way dedication;

South 45 degrees 48 minutes 51 seconds East, with said east line and the west line of said 0.108 acre right-of-way dedication, a distance of 20.54 feet to a set 1/2-inch iron rod with a yellow plastic cap stamped "Halff" for corner;

South 89 degrees 09 minutes 21 seconds West, a distance of 133.46 feet to a set 1/2-inch iron rod with a yellow plastic cap stamped "Halff" for corner, being the southeast corner of a called 0.152 acre Right-of-Way dedication to the State of Texas for FM 276 as recorded in Instrument Number 20160000015091 O.P.R.R.C.T., being the southwest corner of said abandoned Carrier Drive;

North 44 degrees 11 minutes 09 seconds East, with the east line of said 0.152 acre right-of-way dedication and west line of said abandoned Carrier Drive, a distance of 20.63 feet to a set 1/2-inch iron rod with a yellow plastic cap stamped "Halff" for the northeast corner of said 0.152 acre right-of-way dedication;

South 89 degrees 10 minutes 54 seconds West, departing said west line, with the north line of said 0.152 acre right-of-way dedication, passing at a called distance of 439.88 feet the northwest corner of said 0.152 acre right-of-way dedication, same being the southwest corner of said Tract 1, the southeast corner of said Tract 2 and the northeast corner of a called 0.026 acre Right-of-Way dedication to the State of Texas for FM 276 as recorded in Instrument Number 20160000015467 O.P.R.R.C.T., and continuing along the south line of said Tract 2 and north line of said 0.026 acre Right-of-way dedication, in all a total distance of 515.20 feet to the southwest corner of said Tract 2, being the northwest corner of said 0.026 acre Right-of-way dedication, and from which point a found 1/2-inch iron rod with a yellow plastic cap stamped "Burns Surveying" bears North 56 degrees 35 minutes West, 0.51 feet, and said point being on the east line of a called 3.682 acre tract of land described in Special Warranty Deed to ADV Rockwall John King Property Owner, LLC, as recorded in Instrument Number 20230000001509, O.P.R.R.C.T.;

THENCE North 00 degrees 31 minutes 37 seconds West, with the west line of Tract 2 and Tract 1 and the east line of said 3.682 acre tract, passing at a distance of 596.21 feet the northeast corner of said 3.682 acre tract, and continuing with said west line of Tract 2, in all a total distance of 842.47 feet to a found 5/8-inch iron rod with Maddox cap at the northwest corner of said Tract 1, and being in the south right-of-way line of said Discovery Boulevard;

THENCE with the south right-of-way line of said Discovery Boulevard and north line of said Tract 1, the following courses and distances:

South 65 degrees 23 minutes 20 seconds East, a distance of 13.91 feet to a found 5/8-inch iron rod with Maddox cap at the beginning of a curve to the left;

With said curve to the left, having a radius of 657.50 feet, through a central angle of 05 degrees 23 minutes 06 seconds, an arc distance of 61.79 feet, and whose chord bears South 67 degrees 22 minutes 29 seconds East 61.77 feet to a found 5/8-inch iron rod with Maddox cap:

South 30 degrees 46 minutes 48 seconds East, a distance of 17.30 feet to a found 5/8-inch iron rod with Maddox cap;

North 59 degrees 20 minutes 10 seconds East, a distance of 14.69 feet to a found 5/8-inch iron rod with Maddox cap at the beginning of a non-tangent curve to the left;

With said curve to the left, having a radius of 657.50 feet, through a central angle of 16 degrees 36 minutes 36 seconds, an arc distance of 190.61 feet and whose chord bears South 80 degrees 21 minutes 07 seconds East, a distance of 189.94 feet to a found 5/8-inch iron rod with Maddox cap:

North 89 degrees 13 minutes 10 seconds East, a distance of 7.17 feet to a found 5/8-inch iron rod with Maddox cap;

South 03 degrees 06 minutes 22 seconds West, a distance of 1.50 feet to a found 5/8-inch iron rod with Maddox cap;

South 30 degrees 42 minutes 06 seconds East, a distance of 34.47 feet to a found 5/8-inch iron rod with Maddox cap:

North 89 degrees 28 minutes 57 seconds East, a distance of 35.31 feet to a found 5/8-inch iron rod with Maddox cap:

North 29 degrees 28 minutes 57 seconds East, a distance of 34.60 feet to a found 5/8-inch iron rod with Maddox cap.

North 00 degrees 55 minutes 38 seconds West, a distance of 16.68 feet to a found 5/8-inch iron rod with Maddox cap;

North 89 degrees 12 minutes 06 seconds East, passing at a distance of 158.53 feet a found 5/8-inch iron rod with plastic cap stamped "Burns Surveying" at the northwest corner of said abandoned Carrier Drive, and continuing with the north line of said Tract 1, in all a total distance of 714.07 feet, to the POINT OF BEGINNING AND CONTAINING 804,976 square feet or 18.480 acres of land more or less.

NOW, THEREFORE, KNOW ALL MEN BY THESE PRESENTS: STATE OF TEXAS

### COUNTY OF ROCKWALL

I (we) the undersigned owner(s) of the land shown on this plat, and designated herein as the REVELATION subdivision to the City of Rockwall, Texas, and whose name is subscribed hereto, hereby dedicate to the use of the public forever all streets, alleys, parks, water courses, drains, easements and public places thereon shown on the purpose and consideration therein expressed. I (we) further certify that all other parties who have a mortgage or lien interest in the REVELATION subdivision have been notified and signed this plat. I (we) understand and do hereby reserve the easement strips shown on this plat for the purposes stated and for the mutual use and accommodation of all utilities desiring to use or using same. I (we) also understand the following;

- 1. No buildings shall be constructed or placed upon, over, or across the utility easements as described herein.
- 2. Any public utility shall have the right to remove and keep removed all or part of any buildings, fences, trees, shrubs, or other growths or improvements which in any way endanger or interfere with construction, maintenance or efficiency of their respective system on any of these easement strips; and any public utility shall at all times have the right of ingress or egress to, from and upon the said easement strips for purpose of construction, reconstruction, inspecting, patrolling, maintaining, and either adding to or removing all or part of their respective system without the necessity of, at any time, procuring the permission of anyone.
- 3. The City of Rockwall will not be responsible for any claims of any nature resulting from or occasioned by the establishment of grade of streets in the subdivision.
- 4. The developer and subdivision engineer shall bear total responsibility for storm drain improvements.
- 5. The developer shall be responsible for the necessary facilities to provide drainage patterns and drainage controls such that properties within the drainage area are not adversely affected by storm drainage from the development.
- 6. No house dwelling unit, or other structure shall be constructed on any lot in this addition by the owner or any other person until the developer and/or owner has complied with all requirements of the Subdivision Regulations of the City of Rockwall regarding improvements with respect to the entire block on the street or streets on which property abuts, including the actual installation of streets with the required base and paving, curb and gutter, water and sewer, drainage structures, storm structures, storm sewers, and alleys, all according to the specifications of the City of Rockwall: or

Until an escrow deposit, sufficient to pay for the cost of such improvements, as determined by the city's engineer and/or city administrator, computed on a private commercial rate basis, has been made with the city secretary, accompanied by an agreement signed by the developer and/or owner, authorizing the city to make such improvements at prevailing private commercial rates, or have the same made by a contractor and pay for the same out of the escrow deposit, should the developer and/or owner fail or refuse to install the required improvements within the time stated in such written agreement, but in no case shall the City be obligated to make such improvements itself. Such deposit may be used by the owner and/or developer as progress payments as the work progresses in making such improvements by making certified requisitions to the city secretary, supported by evidence of work done; or

Until the developer and/or owner files a corporate surety bond with the city secretary in a sum equal to the cost of such improvements for the designated area, guaranteeing the installation thereof within the time stated in the bond, which time shall be fixed by the city council of the City of Rockwall.

I (we) further acknowledge that the dedications and/or exaction's made herein are proportional to the impact of the Subdivision upon the public services required in order that the development will comport with the present and future growth needs of the City, I (we), my (our) successors and assigns hereby waive any claim, damage, or cause of action that I (we) may have as a result of the dedication of exactions made herein.

Property Owner Signature

#### STATE OF TEXAS COUNTY OF ROCKWALL

Before me, the undersigned authority, on this day personally appeared [PROPERTY OWNER], known to me to be the person whose name is subscribed to the foregoing instrument, and acknowledged to me that he executed the same for the purpose and consideration therein stated.

Given upon my hand and seal of office this [DAY] day of [MONTH]. [YEAR].

Notary Public in and for the State of Texas My Commission Expires

Signature of Party with Mortgage or Lien Interest [IF APPLICABLE:]

STATE OF TEXAS COUNTY OF ROCKWALL

Before me, the undersigned authority, on this day personally appeared [LIEN HOLDER], known to me to be the person whose name is subscribed to the foregoing instrument, and acknowledged to me that he executed the same for the purpose and consideration therein stated.

Given upon my hand and seal of office this [DAY] day of [MONTH], [YEAR].

Notary Public in and for the State of Texas My Commission Expires

OWNER

RESERVE CAPITAL-ROCKWALL INDUSTRIAL SPE LLC 15110 DALLAS PKWY P 0 B0X 670551 DALLAS, TEXAS 75367 CONTACT: JUSTIN TOON C: (214)-577-6789

DEVELOPER

INDUSTRIAL RESERVE 15110 DALLAS PKWY P 0 B0X 670551 DALLAS, TEXAS 75367 CONTACT: JUSTIN TOON C: (214)-577-6789

#### **GENERAL NOTES:**

- 1. This survey was performed without the benefit of a commitment for title insurance, the surveyor did not abstract the property for easements, rights-of-way or any other encumbrances,
- 2. The Basis of Bearing is the Texas Coordinate System of 1983, North Central Zone (4202). All distances shown hereon are surface distances.
- 3. By graphical plotting, this property lies within Zone "X" (Unshaded) based on the Flood Insurance Rate Map Rockwall County, Texas and Incorporated Areas, Panel No. 48397C0045L, dated September 26, 2008, published by the Federal Emergency Management Agency. Zone "X" (Unshaded) is defined as "Areas determined to be outside the 0.2% annual chance floodplain. The Surveyor utilizes the above referenced flood plain information for this determination and the Surveyor does not certify that revised flood plain information has or has not been published by the Federal Emergency Management Agency or some other source.
- 4. Selling a portion of this addition by metes and bounds is unlawful and a violation of the Subdivision Ordinance of the City of Rockwall and Chapter 212, Municipal Regulation of Subdivisions and Property Development, of the Texas Local Government Code, and shall be subject to the City of Rockwall withholding utilities and building permits.
- 5. It shall be the policy of the City of Rockwall to withhold issuing building permits until all streets. water, sewer and storm drainage systems have been accepted by the City. The approval of a subdivision plat by the City of Rockwall does not constitute any representation, assurance or guarantee that any building within such subdivision plat shall be approved, authorized or permit issued, nor shall such approval constitute any representation, assurance or guarantee by the City of Rockwall of the adequacy and availability for water and sanitary sewer for personal use and fire protection within such subdivision plat, as required under the Subdivision Ordinance of the City of Rockwall.
- 6. The property owner shall be responsible for maintaining, repairing, and replacing and shall bear sole liability of all systems within the drainage and detention easements.
- 7. All Fire Lanes will be constructed, maintained, repaired and replaced by the property owner. Fire Lanes shall be constructed in accordance with the approved Civil Engineering Plans for both on-site and off-site Fire Lane improvements.
- 8. All decorative signed, posts, or lights installed in public right-of-way shall be installed, maintained, repaired, and replaced by the Homeowner's Association (HOA).
- 9. The property is currently zoned L.I. (Light Industrial)

STANDARD CITY SIGNATURE BLOCK

Planning & Zoning Commission, Chairman

#### **APPROVED:**

SURVEYOR

HALFF ASSOCIATES, INC.

RICHARDSON, TX 75081

PHONE: (214)-346-6200

CONTACT: ANDY SHAFER

1201 NORTH BOWSER ROAD

I hereby certify that the above and foregoing plat of an addition to the City of Rockwall, Texas, was approved by the City Council of the City of Rockwall on the [DAY] day of [MONTH], [YEAR].

Date

This approval shall be invalid unless the approved plat for such addition is recorded in the office of the County Clerk of Rockwall, County, Texas, within one hundred eighty (180) days from said date of final approval. WITNESS OUR HANDS, this [DAY] day of [MONTH], [YEAR].

Mayor, City of Rockwall

City Secretary

**City Engineer** 

#### SURVEYOR'S CERTIFICATE

NOW, THEREFORE KNOW ALL MEN BY THESE PRESENTS:

THAT I, Andrew J. Shafer, do hereby certify that I prepared this plat from an actual and accurate survey of the land, and that the corner monuments shown thereon were properly placed under my personal supervision.

ANDREW J. SHAFER **REGISTERED PROFESSIONAL LAND SURVEYOR TEXAS NO. 5017 TBPELS FIRM NO. 10029600** 

# **FINAL PLAT** REVELATION LOT 1, BLOCK 1

**BEING AN** 18.480 ACRES ADDITION TO THE **CITY OF ROCKWALL** ROCKWALL COUNTY, TEXAS SITUATED IN THE JAMES M. ALLEN SURVEY,

021)

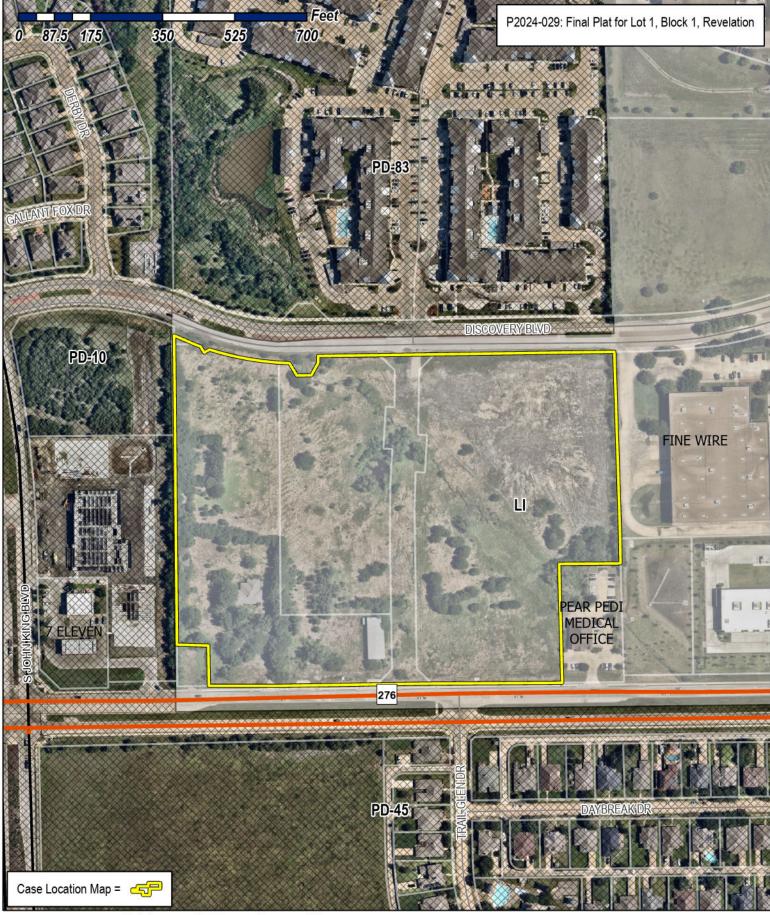
 $\sim$ 02

 $\sim$ 

 $\bigcirc$ 

ABSTRACT NO. 2 3/3 1201 NORTH BOWSER ROAD RICHARDSON, TX 75081 (214) 346-6200 TBPLS FIRM NO. 10029600 SCALE: 1"=60' (214)346-6200 AVO 53955 AUGUST, 2024

PLEASE CHECK THE	DEVELOPMENT APPLICATION City of Rockwall Planning and Zoning Department 385 S. Goliad Street Rockwall, Texas 75087			STAFF USE ONLY   PLANNING & ZONING CASE NO.   NOTE: THE APPLICATION IS NOT CONSIDERED ACCEPTED BY THE   CITY UNTIL THE PLANNING DIRECTOR AND CITY ENGINEER HAVE   SIGNED BELOW.   DIRECTOR OF PLANNING:   CITY ENGINEER:   NT REQUEST ISELECT ONLY ONE BOXI:					
PLATTING APPLICATION FEES:   MASTER PLAT (\$100.00 + \$15.00 ACRE) 1   PRELIMINARY PLAT (\$200.00 + \$15.00 ACRE) 1   FINAL PLAT (\$300.00 + \$20.00 ACRE) 1   REPLAT (\$300.00 + \$20.00 ACRE) 1   AMENDING OR MINOR PLAT (\$150.00)   PLAT REINSTATEMENT REQUEST (\$100.00)			ZONING APPLICATION FEES:   ZONING CHANGE (\$200.00 + \$15.00 ACRE) 1   SPECIFIC USE PERMIT (\$200.00 + \$15.00 ACRE) 1   PD DEVELOPMENT PLANS (\$200.00 + \$15.00 ACRE) 1   OTHER APPLICATION FEES:   TREE REMOVAL (\$75.00)   VARIANCE REQUEST/SPECIAL EXCEPTIONS (\$100.00) 2						
SITE PLAN APPLICATION FEES:			PER ACRE 2: A \$1,000	amount. Fo . <u>00</u> fee wil	R REQUESTS ON LE	THE EXACT ACREAG ESS THAN ONE ACRE HE APPLICATION FI NOT IN COMPLIANCE	, round up to ( Ee for any re	ONE (1) ACRE. EQUEST THAT	
PROPERTY INFO	ORMATION [PLEASE PRINT]								
ADDRES	1775 STATE HIG	HWAY 276, ROC	CKWALL,	TX 7	5032				
SUBDIVISIO	REVELATION				LOT	1	BLOCK	1	
GENERAL LOCATIO	LAMBRETH TRA	LAMBRETH TRACT EAST OF JOHN KING			WEEN DIS	SCOVERY	BLVD.	& SH 276	
ZONING. SITE PI	LAN AND PLATTING IN		PRINTI						
				IT USE	USE LAND / AG				
PROPOSED ZONING	LIGHT INDUSTRI	AL	PROPOSE						
ACREAGE	18.48	LOTS [CURRENT]	1		LOTS	S [PROPOSED]	1		
REGARD TO ITS	<u>D PLATS</u> : BY CHECKING THIS BO APPROVAL PROCESS, AND FAILU DENIAL OF YOUR CASE.	X YOU ACKNOWLEDGE TH IRE TO ADDRESS ANY OF S	AT DUE TO TH TAFF'S COMMI	E PASSA ENTS BY T	GE OF <u>HB3167</u> T HE DATE PROVI	HE CITY NO LON DED ON THE DE\	NGER HAS FL /ELOPMENT (	exibility with Alendar Will	
OWNER/APPLIC	ANT/AGENT INFORMA	TION [PLEASE PRINT/CHE	CK THE PRIMA	RY CONT/	ACT/ORIGINAL SI	GNATURES ARE	REQUIRED]		
	Reserve Capital - Rover	vall Industrial PE	🗖 APPLI	CANT					
CONTACT PERSON	Justin Toon		CONTACT PE	RSON					
ADDRESS	12404 Park Central	Dr	ADD	RESS					
	Ste 250.5								
CITY, STATE & ZIP	Dallos, TX 75251		CITY, STATE						
PHONE	214-988-1360		PI	IONE					
E-MAIL	Justin@reserve Cappa	rtnes.com	E	-MAIL					
BEFORE ME, THE UNDER	CATION [REQUIRED] RSIGNED AUTHORITY, ON THIS D/ ION ON THIS APPLICATION TO BE			FR	iley	[OWNER]	THE UNDER	signed, who	
SUBMITTED IN CONJUNCT	20 <b>24</b> . By Signing D Within this Application to FION WITH THIS APPLICATION, IF SU AND SEAL OF OFFICE ON THIS T	ST OF THIS APPLICATION, HAS STHIS APPLICATION, I AGREE THE PUBLIC. THE CITY IS CH REPRODUCTION IS ASSOC	BEEN PAID TO THAT THE CIT ALSO AUTHORI CIATED OR IN RE	THE CITY OF Y OF ROCH	F ROCKWALL ON	THIS THE ) IS AUTHORIZED R PUBLIC INFORM Nota State My C	AND PERMITT	DAY OF ED TO PROVIDE ERICK	
	OWNER'S SIGNATURE	John &	M			MISSION EXPIRES	12/1	20/2027	
Di	EVELOPMENT APPLICATION • CI	Y OF ROCKWALL • 385 SOL	JTH GOLIAD ST	REET • RC	CKWALL, TX 750	087 • [P] (972) 7	71-7745		







City of Rockwall Planning & Zoning Department 385 S. Goliad Street Rockwall, Texas 75087 (P): (972) 771-7745 (W): www.rockwall.com

The City of Rockwall GIS maps are continually under development and therefore subject to change without notice. While we endeavor to provide timely and accurate information, we make no guarantees. The City of Rockwall makes no warranty, express or implied, including warranties of merchantability and fitness for a particular purpose. Use of the information is the sole responsibility of the user.









WHEREAS RESERVE CAPITAL-ROCKWALL INDUSTRIAL SPE, LLC, IS THE OWNER OF A TRACT OF land in the County of Rockwall. State of Texas, said tract being described as follows:

BEING a tract of land situated in the James M. Allen Survey, Abstract Number 2, City of Rockwall, Rockwall County, Texas, and being all of Tract 1 and Tract 2 as described in Special Warranty Deed to Reserve Capital-Rockwall Industrial SPE, LLC as recorded in Instrument Number 20230000005109 of the Official Public Records of Rockwall County, Texas (O.P.R.R.C.T.), and being more particularly described as follows:

BEGINNING at a found 5/8-inch iron rod with plastic cap stamped "Maddox Surveying RPLS 5430" (hereinafter referred to as "with Maddox cap") at the northeast corner of said Tract 1, being the northwest corner of Lot 1, Block B, Rockwall Technology Park, an addition to the City of Rockwall recorded in Cabinet D, Slide 221 P.R.R.C.T. and being in the south right-of-way line of Discovery Boulevard as described in Special Warranty Deed to the City of Rockwall recorded in Volume 6169. Page 198 O.P.R.R.C.T.;

THENCE South 01 degree 32 minutes 40 seconds East, departing said south right-of-way line, with the east line of said Tract 1 and with the west line of said Rockwall Technology Park, passing at a distance of 452.28 feet a found 1/2-inch iron rod with plastic cap stamped Weir & Assoc. Inc." at the southwest corner of said Lot 1 and the northwest corner of Lot 2, of said Block B, and continuing, in all a total distance of 511.33 feet to a found 1/2-inch iron rod for the northeast corner of Lot 1 Block A, Peak Pedi Medical Office, an addition to the City of Rockwall recorded in Cabinet I, Slide 183 O.P.R.R.C.T.:

THENCE South 89 degrees 42 minutes 05 seconds West, with the north line of said Lot 1, Block A, a distance of 148.89 feet, to a found 1/2-inch iron rod for the northwest corner of said Lot 1, Block A;

THENCE South 01 degree 32 minutes 38 seconds East, with the west line of said Lot 1, Block A, a distance of 274.54 feet to a found 5/8-inch iron rod with a pink plastic TxDot cap (hereafter referred to as "found TxDot Monument") for the southeast corner of the herein described tract, and being the northeast corner of a called 0.108 acre Right-of-Way dedication to the State of Texas for FM 276 (a variable width right-of-way) as recorded in Instrument Number 20160000015096 O.P.R.R.C.T.;

**THENCE** with the north right-of-way line of said FM 276 and south line of said Tract 1, the following courses and distances:

South 89 degrees 10 minutes 54 seconds West, a distance of 314.25 feet to a found TxDot Monument in the east line of an abandoned 1.2654 acre right-of-way formerly known as Carrier Drive, and the northwest corner of said 0.108 acre right-of-way dedication;

South 45 degrees 48 minutes 51 seconds East, with said east line and the west line of said 0.108 acre right-of-way dedication, a distance of 20.54 feet to a set 1/2-inch iron rod with a yellow plastic cap stamped "Halff" for corner;

South 89 degrees 09 minutes 21 seconds West, a distance of 133.46 feet to a set 1/2-inch iron rod with a yellow plastic cap stamped "Halff" for corner, being the southeast corner of a called 0.152 acre Right-of-Way dedication to the State of Texas for FM 276 as recorded in Instrument Number 20160000015091 O.P.R.R.C.T., being the southwest corner of said abandoned Carrier Drive;

North 44 degrees 11 minutes 09 seconds East, with the east line of said 0.152 acre right-of-way dedication and west line of said abandoned Carrier Drive, a distance of 20.63 feet to a set 1/2-inch iron rod with a yellow plastic cap stamped "Halff" for the northeast corner of said 0.152 acre right-of-way dedication;

South 89 degrees 10 minutes 54 seconds West, departing said west line, with the north line of said 0.152 acre right-of-way dedication, passing at a called distance of 439.88 feet the northwest corner of said 0.152 acre right-of-way dedication, same being the southwest corner of said Tract 1, the southeast corner of said Tract 2 and the northeast corner of a called 0.026 acre Right-of-Way dedication to the State of Texas for FM 276 as recorded in Instrument Number 20160000015467 O.P.R.R.C.T., and continuing along the south line of said Tract 2 and north line of said 0.026 acre Right-of-way dedication, in all a total distance of 515.20 feet to the southwest corner of said Tract 2, being the northwest corner of said 0.026 acre Right-of-way dedication, and from which point a found 1/2-inch iron rod with a yellow plastic cap stamped "Burns Surveying" bears North 56 degrees 35 minutes West, 0.51 feet, and said point being on the east line of a called 3.682 acre tract of land described in Special Warranty Deed to ADV Rockwall John King Property Owner, LLC, as recorded in Instrument Number 20230000001509, O.P.R.R.C.T.;

THENCE North 00 degrees 31 minutes 37 seconds West, with the west line of Tract 2 and Tract 1 and the east line of said 3.682 acre tract, passing at a distance of 596.21 feet the northeast corner of said 3.682 acre tract, and continuing with said west line of Tract 2, in all a total distance of 842.47 feet to a found 5/8-inch iron rod with Maddox cap at the northwest corner of said Tract 1, and being in the south right-of-way line of said Discovery Boulevard;

THENCE with the south right-of-way line of said Discovery Boulevard and north line of said Tract 1, the following courses and distances:

South 65 degrees 23 minutes 20 seconds East, a distance of 13.91 feet to a found 5/8-inch iron rod with Maddox cap at the beginning of a curve to the left;

With said curve to the left, having a radius of 657.50 feet, through a central angle of 05 degrees 23 minutes 06 seconds, an arc distance of 61.79 feet, and whose chord bears South 67 degrees 22 minutes 29 seconds East 61.77 feet to a found 5/8-inch iron rod with Maddox cap:

South 30 degrees 46 minutes 48 seconds East, a distance of 17.30 feet to a found 5/8-inch iron rod with Maddox cap;

North 59 degrees 20 minutes 10 seconds East, a distance of 14.69 feet to a found 5/8-inch iron rod with Maddox cap at the beginning of a non-tangent curve to the left;

With said curve to the left, having a radius of 657.50 feet, through a central angle of 16 degrees 36 minutes 36 seconds, an arc distance of 190.61 feet and whose chord bears South 80 degrees 21 minutes 07 seconds East, a distance of 189.94 feet to a found 5/8-inch iron rod with Maddox cap:

North 89 degrees 13 minutes 10 seconds East, a distance of 7.17 feet to a found 5/8-inch iron rod with Maddox cap;

South 03 degrees 06 minutes 22 seconds West, a distance of 1.50 feet to a found 5/8-inch iron rod with Maddox cap;

South 30 degrees 42 minutes 06 seconds East, a distance of 34.47 feet to a found 5/8-inch iron rod with Maddox cap:

North 89 degrees 28 minutes 57 seconds East, a distance of 35.31 feet to a found 5/8-inch iron rod with Maddox cap:

North 29 degrees 28 minutes 57 seconds East, a distance of 34.60 feet to a found 5/8-inch iron rod with Maddox cap.

North 00 degrees 55 minutes 38 seconds West, a distance of 16.68 feet to a found 5/8-inch iron rod with Maddox cap;

North 89 degrees 12 minutes 06 seconds East, passing at a distance of 158.53 feet a found 5/8-inch iron rod with plastic cap stamped "Burns Surveying" at the northwest corner of said abandoned Carrier Drive, and continuing with the north line of said Tract 1, in all a total distance of 714.07 feet, to the POINT OF BEGINNING AND CONTAINING 804,976 square feet or 18.480 acres of land more or less.

NOW, THEREFORE, KNOW ALL MEN BY THESE PRESENTS: STATE OF TEXAS

### COUNTY OF ROCKWALL

I (we) the undersigned owner(s) of the land shown on this plat, and designated herein as the REVELATION subdivision to the City of Rockwall, Texas, and whose name is subscribed hereto, hereby dedicate to the use of the public forever all streets, alleys, parks, water courses, drains, easements and public places thereon shown on the purpose and consideration therein expressed. I (we) further certify that all other parties who have a mortgage or lien interest in the REVELATION subdivision have been notified and signed this plat. I (we) understand and do hereby reserve the easement strips shown on this plat for the purposes stated and for the mutual use and accommodation of all utilities desiring to use or using same. I (we) also understand the following;

- 1. No buildings shall be constructed or placed upon, over, or across the utility easements as described herein.
- 2. Any public utility shall have the right to remove and keep removed all or part of any buildings, fences, trees, shrubs, or other growths or improvements which in any way endanger or interfere with construction, maintenance or efficiency of their respective system on any of these easement strips; and any public utility shall at all times have the right of ingress or egress to, from and upon the said easement strips for purpose of construction, reconstruction, inspecting, patrolling, maintaining, and either adding to or removing all or part of their respective system without the necessity of, at any time, procuring the permission of anyone.
- 3. The City of Rockwall will not be responsible for any claims of any nature resulting from or occasioned by the establishment of grade of streets in the subdivision.
- 4. The developer and subdivision engineer shall bear total responsibility for storm drain improvements.
- 5. The developer shall be responsible for the necessary facilities to provide drainage patterns and drainage controls such that properties within the drainage area are not adversely affected by storm drainage from the development.
- 6. No house dwelling unit, or other structure shall be constructed on any lot in this addition by the owner or any other person until the developer and/or owner has complied with all requirements of the Subdivision Regulations of the City of Rockwall regarding improvements with respect to the entire block on the street or streets on which property abuts, including the actual installation of streets with the required base and paving, curb and gutter, water and sewer, drainage structures, storm structures, storm sewers, and alleys, all according to the specifications of the City of Rockwall: or

Until an escrow deposit, sufficient to pay for the cost of such improvements, as determined by the city's engineer and/or city administrator, computed on a private commercial rate basis, has been made with the city secretary, accompanied by an agreement signed by the developer and/or owner, authorizing the city to make such improvements at prevailing private commercial rates, or have the same made by a contractor and pay for the same out of the escrow deposit, should the developer and/or owner fail or refuse to install the required improvements within the time stated in such written agreement, but in no case shall the City be obligated to make such improvements itself. Such deposit may be used by the owner and/or developer as progress payments as the work progresses in making such improvements by making certified requisitions to the city secretary, supported by evidence of work done; or

Until the developer and/or owner files a corporate surety bond with the city secretary in a sum equal to the cost of such improvements for the designated area, guaranteeing the installation thereof within the time stated in the bond, which time shall be fixed by the city council of the City of Rockwall.

I (we) further acknowledge that the dedications and/or exaction's made herein are proportional to the impact of the Subdivision upon the public services required in order that the development will comport with the present and future growth needs of the City, I (we), my (our) successors and assigns hereby waive any claim, damage, or cause of action that I (we) may have as a result of the dedication of exactions made herein.

Property Owner Signature

#### STATE OF TEXAS COUNTY OF ROCKWALL

Before me, the undersigned authority, on this day personally appeared [PROPERTY OWNER], known to me to be the person whose name is subscribed to the foregoing instrument, and acknowledged to me that he executed the same for the purpose and consideration therein stated.

Given upon my hand and seal of office this [DAY] day of [MONTH]. [YEAR].

Notary Public in and for the State of Texas My Commission Expires

Signature of Party with Mortgage or Lien Interest [IF APPLICABLE:]

STATE OF TEXAS COUNTY OF ROCKWALL

Before me, the undersigned authority, on this day personally appeared [LIEN HOLDER], known to me to be the person whose name is subscribed to the foregoing instrument, and acknowledged to me that he executed the same for the purpose and consideration therein stated.

Given upon my hand and seal of office this [DAY] day of [MONTH], [YEAR].

Notary Public in and for the State of Texas My Commission Expires

OWNER

RESERVE CAPITAL-ROCKWALL INDUSTRIAL SPE LLC 15110 DALLAS PKWY P 0 B0X 670551 DALLAS, TEXAS 75367 CONTACT: JUSTIN TOON C: (214)-577-6789

DEVELOPER

INDUSTRIAL RESERVE 15110 DALLAS PKWY P 0 B0X 670551 DALLAS, TEXAS 75367 CONTACT: JUSTIN TOON C: (214)-577-6789

#### **GENERAL NOTES:**

- 1. This survey was performed without the benefit of a commitment for title insurance, the surveyor did not abstract the property for easements, rights-of-way or any other encumbrances,
- 2. The Basis of Bearing is the Texas Coordinate System of 1983, North Central Zone (4202). All distances shown hereon are surface distances.
- 3. By graphical plotting, this property lies within Zone "X" (Unshaded) based on the Flood Insurance Rate Map Rockwall County, Texas and Incorporated Areas, Panel No. 48397C0045L, dated September 26, 2008, published by the Federal Emergency Management Agency. Zone "X" (Unshaded) is defined as "Areas determined to be outside the 0.2% annual chance floodplain. The Surveyor utilizes the above referenced flood plain information for this determination and the Surveyor does not certify that revised flood plain information has or has not been published by the Federal Emergency Management Agency or some other source.
- 4. Selling a portion of this addition by metes and bounds is unlawful and a violation of the Subdivision Ordinance of the City of Rockwall and Chapter 212, Municipal Regulation of Subdivisions and Property Development, of the Texas Local Government Code, and shall be subject to the City of Rockwall withholding utilities and building permits.
- 5. It shall be the policy of the City of Rockwall to withhold issuing building permits until all streets. water, sewer and storm drainage systems have been accepted by the City. The approval of a subdivision plat by the City of Rockwall does not constitute any representation, assurance or guarantee that any building within such subdivision plat shall be approved, authorized or permit issued, nor shall such approval constitute any representation, assurance or guarantee by the City of Rockwall of the adequacy and availability for water and sanitary sewer for personal use and fire protection within such subdivision plat, as required under the Subdivision Ordinance of the City of Rockwall.
- 6. The property owner shall be responsible for maintaining, repairing, and replacing and shall bear sole liability of all systems within the drainage and detention easements.
- 7. All Fire Lanes will be constructed, maintained, repaired and replaced by the property owner. Fire Lanes shall be constructed in accordance with the approved Civil Engineering Plans for both on-site and off-site Fire Lane improvements.
- 8. All decorative signed, posts, or lights installed in public right-of-way shall be installed, maintained, repaired, and replaced by the Homeowner's Association (HOA).
- 9. The property is currently zoned L.I. (Light Industrial)

STANDARD CITY SIGNATURE BLOCK

Planning & Zoning Commission, Chairman

#### **APPROVED:**

SURVEYOR

HALFF ASSOCIATES, INC.

RICHARDSON, TX 75081

PHONE: (214)-346-6200

CONTACT: ANDY SHAFER

1201 NORTH BOWSER ROAD

I hereby certify that the above and foregoing plat of an addition to the City of Rockwall, Texas, was approved by the City Council of the City of Rockwall on the [DAY] day of [MONTH], [YEAR].

Date

This approval shall be invalid unless the approved plat for such addition is recorded in the office of the County Clerk of Rockwall, County, Texas, within one hundred eighty (180) days from said date of final approval. WITNESS OUR HANDS, this [DAY] day of [MONTH], [YEAR].

Mayor, City of Rockwall

City Secretary

**City Engineer** 

#### SURVEYOR'S CERTIFICATE

NOW, THEREFORE KNOW ALL MEN BY THESE PRESENTS:

THAT I, Andrew J. Shafer, do hereby certify that I prepared this plat from an actual and accurate survey of the land, and that the corner monuments shown thereon were properly placed under my personal supervision.

ANDREW J. SHAFER **REGISTERED PROFESSIONAL LAND SURVEYOR TEXAS NO. 5017 TBPELS FIRM NO. 10029600** 

# **FINAL PLAT** REVELATION LOT 1, BLOCK 1

**BEING AN** 18.480 ACRES ADDITION TO THE **CITY OF ROCKWALL** ROCKWALL COUNTY, TEXAS SITUATED IN THE JAMES M. ALLEN SURVEY,

021)

 $\sim$ 02

 $\sim$ 

 $\bigcirc$ 

ABSTRACT NO. 2 3/3 1201 NORTH BOWSER ROAD RICHARDSON, TX 75081 (214) 346-6200 TBPLS FIRM NO. 10029600 SCALE: 1"=60' (214)346-6200 AVO 53955 AUGUST, 2024



## CITY OF ROCKWALL

PLANNING AND ZONING COMMISSION CASE MEMO

PLANNING AND ZONING DEPARTMENT 385 S. GOLIAD STREET • ROCKWALL, TX 75087 PHONE: (972) 771-7745 • EMAIL: PLANNING@ROCKWALL.COM

TO:	Planning and Zoning Commission
DATE:	August 27, 2024
APPLICANT:	Justin Toon, Reserve Capital
CASE NUMBER:	P2024-029; Final Plat for Lot 1, Block A, Revelation Addition

#### SUMMARY

Consider a request by Justin Toon of Reserve Capital – Rockwall Industrial SPE for the approval of a <u>Final Plat</u> for Lot 1, Block A, Revelation Addition being a 18.480-acre tract of land identified as Tracts 1, 1-3 & 1-7 of the J. M. Allen Survey, Abstract No. 2, City of Rockwall, Rockwall County, Texas, zoned Light Industrial (LI) District, situated within the SH-276 Overlay (SH-276 OV) District, addressed as 1725 SH-276, and take any action necessary.

#### PLAT INFORMATION

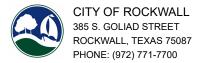
- Purpose. The applicant is requesting approval of a <u>Final Plat</u> for an 18.480-acre tract of land (*i.e. Tracts 1, 1-3, & 1-7 of the J.M. Allen Survey, Abstract No. 2*) for the purpose of establishing the required easements for the development of a Warehouse/Distribution Center.
- Background. The subject property was annexed by the City Council on December 3, 1985 by Ordinance No. 85-69 [Case No. A1985-002]. At the time of annexation, the subject property was zoned Agricultural (AG) District. According to the City's historic zoning maps, at some point between December 7, 1993 and April 5, 2005, the subject property was rezoned from Agricultural (AG) District and Light Industrial (LI) District. On November 20, 2000, the City Council approved a preliminary plat [Case No. PZ2000-097-01] for the subject property. This preliminary plat showed the alignment of Carrier Drive and that the subject property would be split into two (2) parcels of land. The preliminary plat expired on November 20, 2001, due to inactivity. A right-of-way plat [Case No. P2010-013] dedicating Carrier Drive was approved by the City Council on September 20, 2010. This right-of-way was abandoned by the City Council on May 2, 2016 through Resolution No. 16-11. A subsequent preliminary plat [Case No. P2017- 051] was submitted and approved by the City Council on November 20, 2017. This preliminary plat showed the subject property being subdivided into eight (8) lots to facilitate the development of an office park. This preliminary plat expired due to inactivity on November 20, 2018. On May 2, 2022, the City Council approved a preliminary plat [Case No. P2022-021] for the subject property to facilitate the development of a proposed industrial project. On July 26, 2022, the Planning and Zoning Commission approved a site plan for the purpose of establishing a Warehouse/Distribution Center on the subject property. On April 9, 2024, the Planning and Zoning Commission approved an amended site plan granting a variance to the berm requirements along SH-276.
- Conformance to the Subdivision Ordinance. The surveyor has completed the majority of the technical revisions requested by staff, and this <u>Final Plat</u> -- conforming to the requirements for plats as stipulated by the Subdivision Ordinance in the Municipal Code of Ordinances -- is recommended for conditional approval pending the completion of final technical modifications and submittal requirements.
- Conditional Approval. Conditional approval of this <u>Final Plat</u> by the City Council shall constitute approval subject to the conditions stipulated in the Conditions of Approval section below.
- With the exception of the items listed in the *Conditions of Approval* section of this case memo, this plat is in substantial compliance with the requirements of the *Subdivision Ordinance* in the Municipal Code of Ordinances.

### **CONDITIONS OF APPROVAL**

If the Planning and Zoning Commission chooses to recommend approval of the <u>Final Plat</u> for Lot 1, Block A, Revelation Addition, staff would propose the following conditions of approval:

- (1) All technical comments from City Staff (*i.e. Engineering, Planning and Fire Department*) shall be addressed prior to the filing of this *Final Plat*; and,
- (2) Any construction resulting from the approval of this <u>Final Plat</u> shall conform to the requirements set forth by the Unified Development Code (UDC), the International Building Code (IBC), the Rockwall Municipal Code of Ordinances, city adopted engineering and fire codes and with all other applicable regulatory requirements administered and/or enforced by the state and federal government.

# **PROJECT COMMENTS**



#### DATE: 8/23/2024

PROJECT NUMBER:	P2024-029
PROJECT NAME:	Final Plat for Lot 1, Block 1, Revelation
SITE ADDRESS/LOCATIONS:	1775 STATE HIGHWAY 276

CASE CAPTION: Consider a request by Justin Toon of Reserve Capital – Rockwall Industrial SPE for the approval of a Final Plat for Lot 1, Block A, Revelation Addition being a 18.480-acre tract of land identified as Tracts 1, 1-3 & 1-7 of the J. M. Allen Survey, Abstract No. 2, City of Rockwall, Rockwall County, Texas, zoned Light Industrial (LI) District, situated within the SH-276 Overlay (SH-276 OV) District, addressed as 1725 SH-276, and take any action necessary.

DEPARTMENT	REVIEWER	DATE OF REVIEW	STATUS OF PROJECT	
PLANNING	Bethany Ross	08/22/2024	Approved w/ Comments	

08/22/2024: P2024-029: Final Plat for Lot 1, Block A, Revelation Addition

Please address the following comments (M= Mandatory Comments; I = Informational Comments)

I.1 This is a request for the approval of a Final Plat for for Lot 1, Block A, Revelation Addition being a 18.480-acre tract of land identified as Tracts 1, 1-3 & 1-7 of the J. M. Allen Survey, Abstract No. 2, City of Rockwall, Rockwall County, Texas, zoned Light Industrial (LI) District, situated within the SH-276 Overlay (SH-276 OV) District, addressed as 1725 SH-276.

1.2 For questions or comments concerning this case please contact Bethany Ross in the Planning Department at (972) 772-6488 or email bross@rockwall.com.

M.3 For reference, include the case number (P2024-029) in the lower right-hand corner of all pages on future submittals.

M.4 Please correct the Title Block (Section 38-7, Subdivision and Platting Procedures, of the Municipal Code of Ordinances):

FINAL PLAT LOT 1, BLOCK A, REVELATION ADDITION BEING 18.480-ACRES OR 804,988.8 SF SITUATED IN THE JAMES M. ALLEN SURVEY, ABSTRACT NO. 2 CITY OF ROCKWALL, ROCKWALL COUNTY, TEXAS

M.5 Please remove the Planning and Zoning Commission recommendation from the signature block and provide a larger space between the signature line for the City Secretary and City Engineer. (Section 38-7, Subdivision and Platting Procedures, of the Municipal Code of Ordinances)

M.6 Please remove the landscape setbacks from the proposed final plat.

M.7 Please correct the lot and block designation from Lot 1, Block 1 to Lot 1, Block A.

M.8 Please remove all building setbacks from the subdivision plat.

M.8 Please correct the abandonment information concerning Carrier Drive. The right-of-way for this roadway was previously abandoned by Resolution 16-11, and a quitclaim filed by the City of Rockwall (Instrument No. 20220000006659) on March 25, 2022.

M.9 Please amend the standard plat wording from "I (we)" to "I" to reflect the single property owner, and remove the "(s)".

I.10 Staff has identified the aforementioned items necessary to continue the submittal process. Please make all revisions and corrections and return to staff as soon as possible for a subsequent review prior to approval.

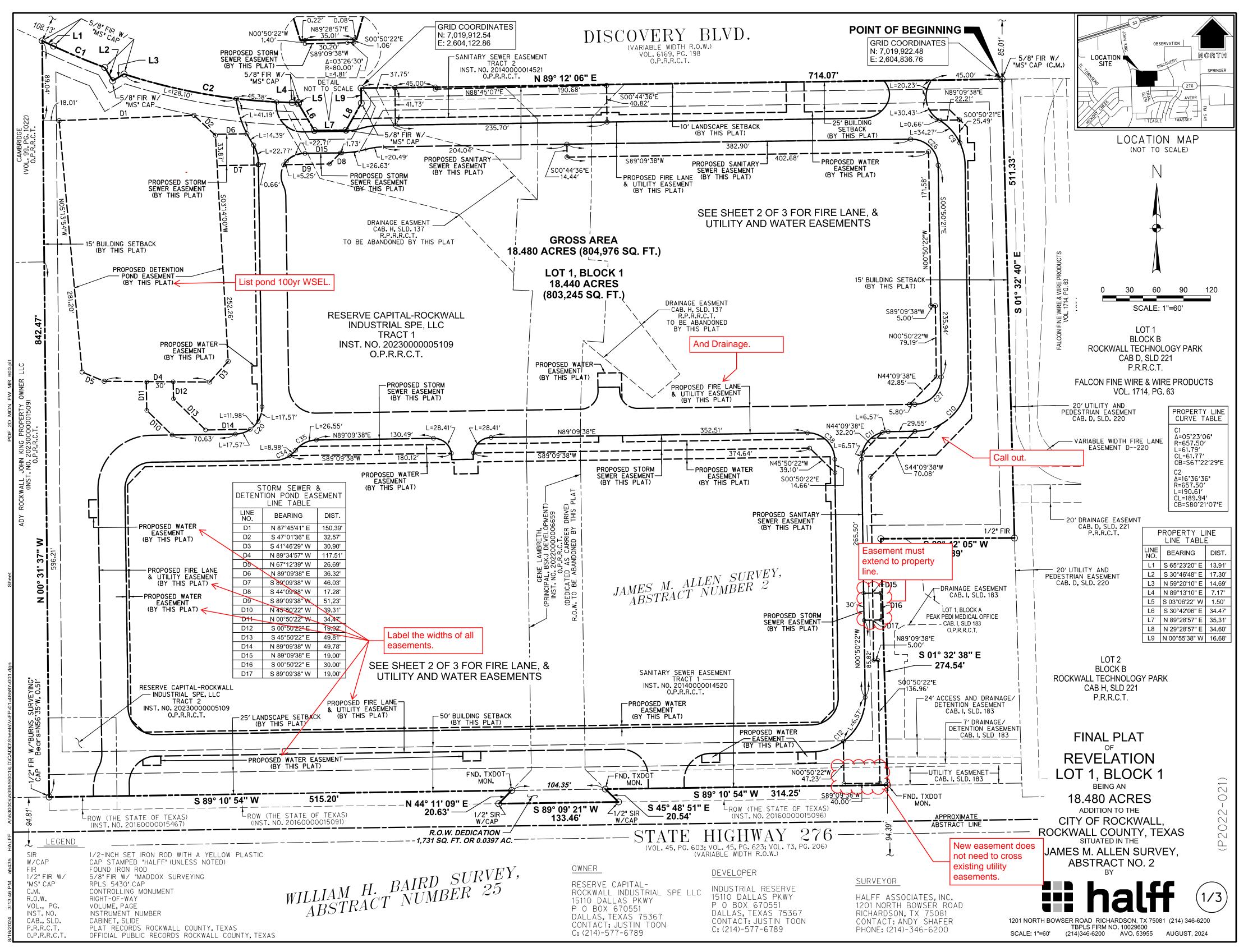
I.11 The projected meeting dates for this case are as follows:

Planning and Zoning Commission: August 27, 2024 City Council: September 3, 2024

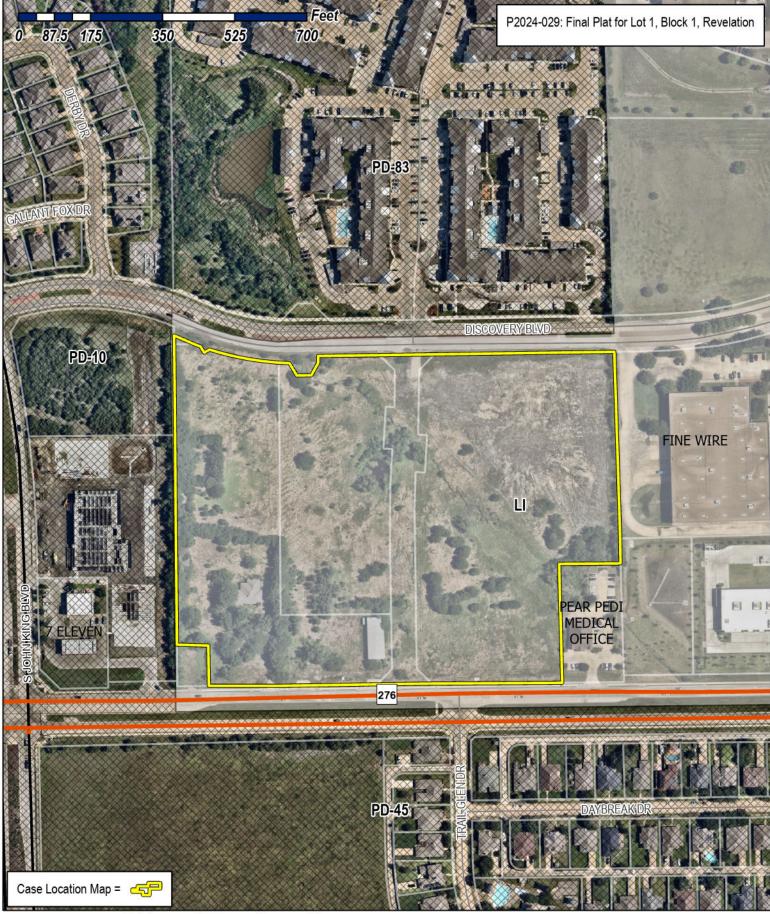
I.12 Please note that once the Final Plat has been approved by the Planning and Zoning Commission and City Council, the case will be considered to be conditionally approved pending all of staff's comments from all City Departments and any applicable conditions of approval contained in staff's case memo are addressed prior to the subdivision plat being filed.

DEPARTMENT	REVIEWER	DATE OF REVIEW	STATUS OF PROJECT	
ENGINEERING	Madelyn Price	08/22/2024	Approved w/ Comments	
08/22/2024: 1. List pond 100y	r WSEL.			
2. Label the widths of all easer	nents.			
3. New easement does not nee	ed to cross existing utility easements.			
4. Easement must extend to pr	operty line.			
5. Call out.				
6. And Drainage.				
DEPARTMENT	REVIEWER	DATE OF REVIEW	STATUS OF PROJECT	
BUILDING	Craig Foshee	08/23/2024	Approved	
08/23/2024: Separate Permits	for the structure, fencing and irrigation require	d		
DEPARTMENT	REVIEWER	DATE OF REVIEW	STATUS OF PROJECT	
FIRE	Ariana Kistner	08/19/2024	Approved	
No Comments				
DEPARTMENT	REVIEWER	DATE OF REVIEW	STATUS OF PROJECT	
GIS	Lance Singleton	08/20/2024	Approved	
No Comments				
DEPARTMENT	REVIEWER	DATE OF REVIEW	STATUS OF PROJECT	
POLICE	Bethany Ross	08/23/2024	N/A	
No Comments				
DEPARTMENT	REVIEWER	DATE OF REVIEW	STATUS OF PROJECT	
PARKS	Travis Sales	08/19/2024	Approved	

No Comments



PLEASE CHECK THE	DEVELOPMENT APPLICATION City of Rockwall Planning and Zoning Department 385 S. Goliad Street Rockwall, Texas 75087			STAFF USE ONLY   PLANNING & ZONING CASE NO.   NOTE: THE APPLICATION IS NOT CONSIDERED ACCEPTED BY THE   CITY UNTIL THE PLANNING DIRECTOR AND CITY ENGINEER HAVE   SIGNED BELOW.   DIRECTOR OF PLANNING:   CITY ENGINEER:   NT REQUEST ISELECT ONLY ONE BOXI:					
PLATTING APPLICATION FEES:   MASTER PLAT (\$100.00 + \$15.00 ACRE) 1   PRELIMINARY PLAT (\$200.00 + \$15.00 ACRE) 1   FINAL PLAT (\$300.00 + \$20.00 ACRE) 1   REPLAT (\$300.00 + \$20.00 ACRE) 1   AMENDING OR MINOR PLAT (\$150.00)   PLAT REINSTATEMENT REQUEST (\$100.00)			ZONING APPLICATION FEES:   ZONING CHANGE (\$200.00 + \$15.00 ACRE) 1   SPECIFIC USE PERMIT (\$200.00 + \$15.00 ACRE) 1   PD DEVELOPMENT PLANS (\$200.00 + \$15.00 ACRE) 1   OTHER APPLICATION FEES:   TREE REMOVAL (\$75.00)   VARIANCE REQUEST/SPECIAL EXCEPTIONS (\$100.00) 2						
SITE PLAN APPLICATION FEES:			PER ACRE 2: A \$1,000	amount. Fo . <u>00</u> fee wil	R REQUESTS ON LE	THE EXACT ACREAG ESS THAN ONE ACRE HE APPLICATION FI NOT IN COMPLIANCE	, round up to ( Ee for any re	ONE (1) ACRE. EQUEST THAT	
PROPERTY INFO	ORMATION [PLEASE PRINT]								
ADDRES	1775 STATE HIG	HWAY 276, ROC	CKWALL,	TX 7	5032				
SUBDIVISIO	REVELATION				LOT	1	BLOCK	1	
GENERAL LOCATIO	LAMBRETH TRA	LAMBRETH TRACT EAST OF JOHN KING			WEEN DIS	SCOVERY	BLVD.	& SH 276	
ZONING. SITE PI	LAN AND PLATTING IN		PRINTI						
				IT USE	USE LAND / AG				
PROPOSED ZONING	LIGHT INDUSTRI	AL	PROPOSE						
ACREAGE	18.48	LOTS [CURRENT]	1		LOTS	S [PROPOSED]	1		
REGARD TO ITS	<u>D PLATS</u> : BY CHECKING THIS BO APPROVAL PROCESS, AND FAILU DENIAL OF YOUR CASE.	X YOU ACKNOWLEDGE TH IRE TO ADDRESS ANY OF S	AT DUE TO TH TAFF'S COMMI	E PASSA ENTS BY T	GE OF <u>HB3167</u> T HE DATE PROVI	HE CITY NO LON DED ON THE DE\	NGER HAS FL /ELOPMENT (	exibility with Alendar Will	
OWNER/APPLIC	ANT/AGENT INFORMA	TION [PLEASE PRINT/CHE	CK THE PRIMA	RY CONT/	ACT/ORIGINAL SI	GNATURES ARE	REQUIRED]		
	Reserve Capital - Rover	vall Industrial PE	🗖 APPLI	CANT					
CONTACT PERSON	Justin Toon		CONTACT PE	RSON					
ADDRESS	12404 Park Central	Dr	ADD	RESS					
	Ste 250.5								
CITY, STATE & ZIP	Dallos, TX 75251		CITY, STATE						
PHONE	214-988-1360		PI	IONE					
E-MAIL	Justin@reserve Cappa	rtnes.com	E	-MAIL					
BEFORE ME, THE UNDER	CATION [REQUIRED] RSIGNED AUTHORITY, ON THIS D/ ION ON THIS APPLICATION TO BE			FR	iley	[OWNER]	THE UNDER	signed, who	
SUBMITTED IN CONJUNCT	20 <b>24</b> . By Signing D Within this Application to FION WITH THIS APPLICATION, IF SU AND SEAL OF OFFICE ON THIS T	ST OF THIS APPLICATION, HAS STHIS APPLICATION, I AGREE THE PUBLIC. THE CITY IS CH REPRODUCTION IS ASSOC	BEEN PAID TO THAT THE CIT ALSO AUTHORI CIATED OR IN RE	THE CITY OF Y OF ROCH	F ROCKWALL ON	THIS THE ) IS AUTHORIZED R PUBLIC INFORM Nota State My C	AND PERMITT	DAY OF ED TO PROVIDE ERICK	
	OWNER'S SIGNATURE	John &	M			MISSION EXPIRES	12/1	20/2027	
Di	EVELOPMENT APPLICATION • CI	Y OF ROCKWALL • 385 SOL	JTH GOLIAD ST	REET • RC	CKWALL, TX 750	087 • [P] (972) 7	71-7745		







City of Rockwall Planning & Zoning Department 385 S. Goliad Street Rockwall, Texas 75087 (P): (972) 771-7745 (W): www.rockwall.com

The City of Rockwall GIS maps are continually under development and therefore subject to change without notice. While we endeavor to provide timely and accurate information, we make no guarantees. The City of Rockwall makes no warranty, express or implied, including warranties of merchantability and fitness for a particular purpose. Use of the information is the sole responsibility of the user.









WHEREAS RESERVE CAPITAL-ROCKWALL INDUSTRIAL SPE, LLC, IS THE OWNER OF A TRACT OF land in the County of Rockwall. State of Texas, said tract being described as follows:

BEING a tract of land situated in the James M. Allen Survey, Abstract Number 2, City of Rockwall, Rockwall County, Texas, and being all of Tract 1 and Tract 2 as described in Special Warranty Deed to Reserve Capital-Rockwall Industrial SPE, LLC as recorded in Instrument Number 20230000005109 of the Official Public Records of Rockwall County, Texas (O.P.R.R.C.T.), and being more particularly described as follows:

BEGINNING at a found 5/8-inch iron rod with plastic cap stamped "Maddox Surveying RPLS 5430" (hereinafter referred to as "with Maddox cap") at the northeast corner of said Tract 1, being the northwest corner of Lot 1, Block B, Rockwall Technology Park, an addition to the City of Rockwall recorded in Cabinet D, Slide 221 P.R.R.C.T. and being in the south right-of-way line of Discovery Boulevard as described in Special Warranty Deed to the City of Rockwall recorded in Volume 6169. Page 198 O.P.R.R.C.T.;

THENCE South 01 degree 32 minutes 40 seconds East, departing said south right-of-way line, with the east line of said Tract 1 and with the west line of said Rockwall Technology Park, passing at a distance of 452.28 feet a found 1/2-inch iron rod with plastic cap stamped Weir & Assoc. Inc." at the southwest corner of said Lot 1 and the northwest corner of Lot 2, of said Block B, and continuing, in all a total distance of 511.33 feet to a found 1/2-inch iron rod for the northeast corner of Lot 1 Block A, Peak Pedi Medical Office, an addition to the City of Rockwall recorded in Cabinet I, Slide 183 O.P.R.R.C.T.:

THENCE South 89 degrees 42 minutes 05 seconds West, with the north line of said Lot 1, Block A, a distance of 148.89 feet, to a found 1/2-inch iron rod for the northwest corner of said Lot 1, Block A;

THENCE South 01 degree 32 minutes 38 seconds East, with the west line of said Lot 1, Block A, a distance of 274.54 feet to a found 5/8-inch iron rod with a pink plastic TxDot cap (hereafter referred to as "found TxDot Monument") for the southeast corner of the herein described tract, and being the northeast corner of a called 0.108 acre Right-of-Way dedication to the State of Texas for FM 276 (a variable width right-of-way) as recorded in Instrument Number 20160000015096 O.P.R.R.C.T.;

**THENCE** with the north right-of-way line of said FM 276 and south line of said Tract 1, the following courses and distances:

South 89 degrees 10 minutes 54 seconds West, a distance of 314.25 feet to a found TxDot Monument in the east line of an abandoned 1.2654 acre right-of-way formerly known as Carrier Drive, and the northwest corner of said 0.108 acre right-of-way dedication;

South 45 degrees 48 minutes 51 seconds East, with said east line and the west line of said 0.108 acre right-of-way dedication, a distance of 20.54 feet to a set 1/2-inch iron rod with a yellow plastic cap stamped "Halff" for corner;

South 89 degrees 09 minutes 21 seconds West, a distance of 133.46 feet to a set 1/2-inch iron rod with a yellow plastic cap stamped "Halff" for corner, being the southeast corner of a called 0.152 acre Right-of-Way dedication to the State of Texas for FM 276 as recorded in Instrument Number 20160000015091 O.P.R.R.C.T., being the southwest corner of said abandoned Carrier Drive;

North 44 degrees 11 minutes 09 seconds East, with the east line of said 0.152 acre right-of-way dedication and west line of said abandoned Carrier Drive, a distance of 20.63 feet to a set 1/2-inch iron rod with a yellow plastic cap stamped "Halff" for the northeast corner of said 0.152 acre right-of-way dedication;

South 89 degrees 10 minutes 54 seconds West, departing said west line, with the north line of said 0.152 acre right-of-way dedication, passing at a called distance of 439.88 feet the northwest corner of said 0.152 acre right-of-way dedication, same being the southwest corner of said Tract 1, the southeast corner of said Tract 2 and the northeast corner of a called 0.026 acre Right-of-Way dedication to the State of Texas for FM 276 as recorded in Instrument Number 20160000015467 O.P.R.R.C.T., and continuing along the south line of said Tract 2 and north line of said 0.026 acre Right-of-way dedication, in all a total distance of 515.20 feet to the southwest corner of said Tract 2, being the northwest corner of said 0.026 acre Right-of-way dedication, and from which point a found 1/2-inch iron rod with a yellow plastic cap stamped "Burns Surveying" bears North 56 degrees 35 minutes West, 0.51 feet, and said point being on the east line of a called 3.682 acre tract of land described in Special Warranty Deed to ADV Rockwall John King Property Owner, LLC, as recorded in Instrument Number 20230000001509, O.P.R.R.C.T.;

THENCE North 00 degrees 31 minutes 37 seconds West, with the west line of Tract 2 and Tract 1 and the east line of said 3.682 acre tract, passing at a distance of 596.21 feet the northeast corner of said 3.682 acre tract, and continuing with said west line of Tract 2, in all a total distance of 842.47 feet to a found 5/8-inch iron rod with Maddox cap at the northwest corner of said Tract 1, and being in the south right-of-way line of said Discovery Boulevard;

THENCE with the south right-of-way line of said Discovery Boulevard and north line of said Tract 1, the following courses and distances:

South 65 degrees 23 minutes 20 seconds East, a distance of 13.91 feet to a found 5/8-inch iron rod with Maddox cap at the beginning of a curve to the left;

With said curve to the left, having a radius of 657.50 feet, through a central angle of 05 degrees 23 minutes 06 seconds, an arc distance of 61.79 feet, and whose chord bears South 67 degrees 22 minutes 29 seconds East 61.77 feet to a found 5/8-inch iron rod with Maddox cap:

South 30 degrees 46 minutes 48 seconds East, a distance of 17.30 feet to a found 5/8-inch iron rod with Maddox cap;

North 59 degrees 20 minutes 10 seconds East, a distance of 14.69 feet to a found 5/8-inch iron rod with Maddox cap at the beginning of a non-tangent curve to the left;

With said curve to the left, having a radius of 657.50 feet, through a central angle of 16 degrees 36 minutes 36 seconds, an arc distance of 190.61 feet and whose chord bears South 80 degrees 21 minutes 07 seconds East, a distance of 189.94 feet to a found 5/8-inch iron rod with Maddox cap:

North 89 degrees 13 minutes 10 seconds East, a distance of 7.17 feet to a found 5/8-inch iron rod with Maddox cap;

South 03 degrees 06 minutes 22 seconds West, a distance of 1.50 feet to a found 5/8-inch iron rod with Maddox cap;

South 30 degrees 42 minutes 06 seconds East, a distance of 34.47 feet to a found 5/8-inch iron rod with Maddox cap:

North 89 degrees 28 minutes 57 seconds East, a distance of 35.31 feet to a found 5/8-inch iron rod with Maddox cap:

North 29 degrees 28 minutes 57 seconds East, a distance of 34.60 feet to a found 5/8-inch iron rod with Maddox cap.

North 00 degrees 55 minutes 38 seconds West, a distance of 16.68 feet to a found 5/8-inch iron rod with Maddox cap;

North 89 degrees 12 minutes 06 seconds East, passing at a distance of 158.53 feet a found 5/8-inch iron rod with plastic cap stamped "Burns Surveying" at the northwest corner of said abandoned Carrier Drive, and continuing with the north line of said Tract 1, in all a total distance of 714.07 feet, to the POINT OF BEGINNING AND CONTAINING 804,976 square feet or 18.480 acres of land more or less.

NOW, THEREFORE, KNOW ALL MEN BY THESE PRESENTS: STATE OF TEXAS

### COUNTY OF ROCKWALL

I (we) the undersigned owner(s) of the land shown on this plat, and designated herein as the REVELATION subdivision to the City of Rockwall, Texas, and whose name is subscribed hereto, hereby dedicate to the use of the public forever all streets, alleys, parks, water courses, drains, easements and public places thereon shown on the purpose and consideration therein expressed. I (we) further certify that all other parties who have a mortgage or lien interest in the REVELATION subdivision have been notified and signed this plat. I (we) understand and do hereby reserve the easement strips shown on this plat for the purposes stated and for the mutual use and accommodation of all utilities desiring to use or using same. I (we) also understand the following;

- 1. No buildings shall be constructed or placed upon, over, or across the utility easements as described herein.
- 2. Any public utility shall have the right to remove and keep removed all or part of any buildings, fences, trees, shrubs, or other growths or improvements which in any way endanger or interfere with construction, maintenance or efficiency of their respective system on any of these easement strips; and any public utility shall at all times have the right of ingress or egress to, from and upon the said easement strips for purpose of construction, reconstruction, inspecting, patrolling, maintaining, and either adding to or removing all or part of their respective system without the necessity of, at any time, procuring the permission of anyone.
- 3. The City of Rockwall will not be responsible for any claims of any nature resulting from or occasioned by the establishment of grade of streets in the subdivision.
- 4. The developer and subdivision engineer shall bear total responsibility for storm drain improvements.
- 5. The developer shall be responsible for the necessary facilities to provide drainage patterns and drainage controls such that properties within the drainage area are not adversely affected by storm drainage from the development.
- 6. No house dwelling unit, or other structure shall be constructed on any lot in this addition by the owner or any other person until the developer and/or owner has complied with all requirements of the Subdivision Regulations of the City of Rockwall regarding improvements with respect to the entire block on the street or streets on which property abuts, including the actual installation of streets with the required base and paving, curb and gutter, water and sewer, drainage structures, storm structures, storm sewers, and alleys, all according to the specifications of the City of Rockwall: or

Until an escrow deposit, sufficient to pay for the cost of such improvements, as determined by the city's engineer and/or city administrator, computed on a private commercial rate basis, has been made with the city secretary, accompanied by an agreement signed by the developer and/or owner, authorizing the city to make such improvements at prevailing private commercial rates, or have the same made by a contractor and pay for the same out of the escrow deposit, should the developer and/or owner fail or refuse to install the required improvements within the time stated in such written agreement, but in no case shall the City be obligated to make such improvements itself. Such deposit may be used by the owner and/or developer as progress payments as the work progresses in making such improvements by making certified requisitions to the city secretary, supported by evidence of work done; or

Until the developer and/or owner files a corporate surety bond with the city secretary in a sum equal to the cost of such improvements for the designated area, guaranteeing the installation thereof within the time stated in the bond, which time shall be fixed by the city council of the City of Rockwall.

I (we) further acknowledge that the dedications and/or exaction's made herein are proportional to the impact of the Subdivision upon the public services required in order that the development will comport with the present and future growth needs of the City, I (we), my (our) successors and assigns hereby waive any claim, damage, or cause of action that I (we) may have as a result of the dedication of exactions made herein.

Property Owner Signature

#### STATE OF TEXAS COUNTY OF ROCKWALL

Before me, the undersigned authority, on this day personally appeared [PROPERTY OWNER], known to me to be the person whose name is subscribed to the foregoing instrument, and acknowledged to me that he executed the same for the purpose and consideration therein stated.

Given upon my hand and seal of office this [DAY] day of [MONTH]. [YEAR].

Notary Public in and for the State of Texas My Commission Expires

Signature of Party with Mortgage or Lien Interest [IF APPLICABLE:]

STATE OF TEXAS COUNTY OF ROCKWALL

Before me, the undersigned authority, on this day personally appeared [LIEN HOLDER], known to me to be the person whose name is subscribed to the foregoing instrument, and acknowledged to me that he executed the same for the purpose and consideration therein stated.

Given upon my hand and seal of office this [DAY] day of [MONTH], [YEAR].

Notary Public in and for the State of Texas My Commission Expires

OWNER

RESERVE CAPITAL-ROCKWALL INDUSTRIAL SPE LLC 15110 DALLAS PKWY P 0 B0X 670551 DALLAS, TEXAS 75367 CONTACT: JUSTIN TOON C: (214)-577-6789

DEVELOPER

INDUSTRIAL RESERVE 15110 DALLAS PKWY P 0 B0X 670551 DALLAS, TEXAS 75367 CONTACT: JUSTIN TOON C: (214)-577-6789

#### **GENERAL NOTES:**

- 1. This survey was performed without the benefit of a commitment for title insurance, the surveyor did not abstract the property for easements, rights-of-way or any other encumbrances,
- 2. The Basis of Bearing is the Texas Coordinate System of 1983, North Central Zone (4202). All distances shown hereon are surface distances.
- 3. By graphical plotting, this property lies within Zone "X" (Unshaded) based on the Flood Insurance Rate Map Rockwall County, Texas and Incorporated Areas, Panel No. 48397C0045L, dated September 26, 2008, published by the Federal Emergency Management Agency. Zone "X" (Unshaded) is defined as "Areas determined to be outside the 0.2% annual chance floodplain. The Surveyor utilizes the above referenced flood plain information for this determination and the Surveyor does not certify that revised flood plain information has or has not been published by the Federal Emergency Management Agency or some other source.
- 4. Selling a portion of this addition by metes and bounds is unlawful and a violation of the Subdivision Ordinance of the City of Rockwall and Chapter 212, Municipal Regulation of Subdivisions and Property Development, of the Texas Local Government Code, and shall be subject to the City of Rockwall withholding utilities and building permits.
- 5. It shall be the policy of the City of Rockwall to withhold issuing building permits until all streets. water, sewer and storm drainage systems have been accepted by the City. The approval of a subdivision plat by the City of Rockwall does not constitute any representation, assurance or guarantee that any building within such subdivision plat shall be approved, authorized or permit issued, nor shall such approval constitute any representation, assurance or guarantee by the City of Rockwall of the adequacy and availability for water and sanitary sewer for personal use and fire protection within such subdivision plat, as required under the Subdivision Ordinance of the City of Rockwall.
- 6. The property owner shall be responsible for maintaining, repairing, and replacing and shall bear sole liability of all systems within the drainage and detention easements.
- 7. All Fire Lanes will be constructed, maintained, repaired and replaced by the property owner. Fire Lanes shall be constructed in accordance with the approved Civil Engineering Plans for both on-site and off-site Fire Lane improvements.
- 8. All decorative signed, posts, or lights installed in public right-of-way shall be installed, maintained, repaired, and replaced by the Homeowner's Association (HOA).
- 9. The property is currently zoned L.I. (Light Industrial)

STANDARD CITY SIGNATURE BLOCK

Planning & Zoning Commission, Chairman

#### **APPROVED:**

SURVEYOR

HALFF ASSOCIATES, INC.

RICHARDSON, TX 75081

PHONE: (214)-346-6200

CONTACT: ANDY SHAFER

1201 NORTH BOWSER ROAD

I hereby certify that the above and foregoing plat of an addition to the City of Rockwall, Texas, was approved by the City Council of the City of Rockwall on the [DAY] day of [MONTH], [YEAR].

Date

This approval shall be invalid unless the approved plat for such addition is recorded in the office of the County Clerk of Rockwall, County, Texas, within one hundred eighty (180) days from said date of final approval. WITNESS OUR HANDS, this [DAY] day of [MONTH], [YEAR].

Mayor, City of Rockwall

City Secretary

**City Engineer** 

#### SURVEYOR'S CERTIFICATE

NOW, THEREFORE KNOW ALL MEN BY THESE PRESENTS:

THAT I, Andrew J. Shafer, do hereby certify that I prepared this plat from an actual and accurate survey of the land, and that the corner monuments shown thereon were properly placed under my personal supervision.

ANDREW J. SHAFER **REGISTERED PROFESSIONAL LAND SURVEYOR TEXAS NO. 5017 TBPELS FIRM NO. 10029600** 

# **FINAL PLAT** REVELATION LOT 1, BLOCK 1

**BEING AN** 18.480 ACRES ADDITION TO THE **CITY OF ROCKWALL** ROCKWALL COUNTY, TEXAS SITUATED IN THE JAMES M. ALLEN SURVEY,

021)

 $\sim$ 02

 $\sim$ 

 $\bigcirc$ 





CITY OF ROCKWALL

CITY COUNCIL COMMISSION CASE MEMO

PLANNING AND ZONING DEPARTMENT 385 S. GOLIAD STREET • ROCKWALL, TX 75087 PHONE: (972) 771-7745 • EMAIL: PLANNING@ROCKWALL.COM

TO:	Mayor and City Council
DATE:	August 27, 2024
APPLICANT:	Justin Toon, Reserve Capital
CASE NUMBER:	P2024-029; Final Plat for Lot 1, Block A, Revelation Addition

#### **SUMMARY**

Consider a request by Justin Toon of Reserve Capital – Rockwall Industrial SPE for the approval of a <u>Final Plat</u> for Lot 1, Block A, Revelation Addition being a 18.480-acre tract of land identified as Tracts 1, 1-3 & 1-7 of the J. M. Allen Survey, Abstract No. 2, City of Rockwall, Rockwall County, Texas, zoned Light Industrial (LI) District, situated within the SH-276 Overlay (SH-276 OV) District, addressed as 1725 SH-276, and take any action necessary.

#### PLAT INFORMATION

- Purpose. The applicant is requesting approval of a <u>Final Plat</u> for an 18.480-acre tract of land (*i.e. Tracts 1, 1-3, & 1-7 of the J.M. Allen Survey, Abstract No. 2*) for the purpose of establishing the required easements for the development of a Warehouse/Distribution Center.
- Background. The subject property was annexed by the City Council on December 3, 1985 by Ordinance No. 85-69 [Case No. A1985-002]. At the time of annexation, the subject property was zoned Agricultural (AG) District. According to the City's historic zoning maps, at some point between December 7, 1993 and April 5, 2005, the subject property was rezoned from Agricultural (AG) District and Light Industrial (LI) District. On November 20, 2000, the City Council approved a preliminary plat [Case No. PZ2000-097-01] for the subject property. This preliminary plat showed the alignment of Carrier Drive and that the subject property would be split into two (2) parcels of land. The preliminary plat expired on November 20, 2001, due to inactivity. A right-of-way plat [Case No. P2010-013] dedicating Carrier Drive was approved by the City Council on September 20, 2010. This right-of-way was abandoned by the City Council on May 2, 2016 through Resolution No. 16-11. A subsequent preliminary plat [Case No. P2017- 051] was submitted and approved by the City Council on November 20, 2017. This preliminary plat showed the subject property being subdivided into eight (8) lots to facilitate the development of an office park. This preliminary plat expired due to inactivity on November 20, 2018. On May 2, 2022, the City Council approved a preliminary plat [Case No. P2022-021] for the subject property to facilitate the development of a proposed industrial project. On July 26, 2022, the Planning and Zoning Commission approved a site plan for the purpose of establishing a Warehouse/Distribution Center on the subject property. On April 9, 2024, the Planning and Zoning Commission approved an amended site plan granting a variance to the berm requirements along SH-276.
- Conformance to the Subdivision Ordinance. The surveyor has completed the majority of the technical revisions requested by staff, and this <u>Final Plat</u> -- conforming to the requirements for plats as stipulated by the Subdivision Ordinance in the Municipal Code of Ordinances -- is recommended for conditional approval pending the completion of final technical modifications and submittal requirements.
- Conditional Approval. Conditional approval of this <u>Final Plat</u> by the City Council shall constitute approval subject to the conditions stipulated in the Conditions of Approval section below.
- With the exception of the items listed in the *Conditions of Approval* section of this case memo, this plat is in substantial compliance with the requirements of the *Subdivision Ordinance* in the Municipal Code of Ordinances.

### **CONDITIONS OF APPROVAL**


If the City Council chooses to approve the *Final Plat* for Lot 1, Block A, Revelation Addition, staff would propose the following conditions of approval:

- (1) All technical comments from City Staff (*i.e. Engineering, Planning and Fire Department*) shall be addressed prior to the filing of this *Final Plat*; and,
- (2) Any construction resulting from the approval of this <u>Final Plat</u> shall conform to the requirements set forth by the Unified Development Code (UDC), the International Building Code (IBC), the Rockwall Municipal Code of Ordinances, city adopted engineering and fire codes and with all other applicable regulatory requirements administered and/or enforced by the state and federal government.

#### PLANNING AND ZONING COMMISSION

On August 27, 2024, the Planning and Zoning Commission approved a motion to approve the *Final Plat* by a vote of 7-0.

	DEVELOPMENT APPLICATION City of Rockwall Planning and Zoning Department 385 S. Goliad Street Rockwall, Texas 75087			PLANN <u>NOTE:</u> CITY U SIGNEL DIRECT CITY EI	STAFF USE ONLY   PLANNING & ZONING CASE NO.   NOTE: THE APPLICATION IS NOT CONSIDERED ACCEPTED BY THE   CITY UNTIL THE PLANNING DIRECTOR AND CITY ENGINEER HAVE   SIGNED BELOW.   DIRECTOR OF PLANNING:   CITY ENGINEER:				
PLEASE CHECK THE APPROPRIATE BOX BELOW TO INDICATE THE TYPE OF DO   PLATTING APPLICATION FEES:   MASTER PLAT (\$100.00 + \$15.00 ACRE) 1   PRELIMINARY PLAT (\$200.00 + \$15.00 ACRE) 1   FINAL PLAT (\$300.00 + \$20.00 ACRE) 1   REPLAT (\$300.00 + \$20.00 ACRE) 1   AMENDING OR MINOR PLAT (\$150.00)   PLAT REINSTATEMENT REQUEST (\$100.00)   SITE PLAN APPLICATION FEES:   SITE PLAN (\$250.00 + \$20.00 ACRE) 1   AMENDED SITE PLAN/ELEVATIONS/LANDSCAPING PLAN (\$100.00)			ZONING     ZONI     ZONI     SPEC     PD D     OTHER     TREE     VARI     NOTES:     N NOTES:	ZONING APPLICATION FEES:   ZONING CHANGE (\$200.00 + \$15.00 ACRE) 1   SPECIFIC USE PERMIT (\$200.00 + \$15.00 ACRE) 1   PD DEVELOPMENT PLANS (\$200.00 + \$15.00 ACRE) 1   OTHER APPLICATION FEES:   TREE REMOVAL (\$75.00)   VARIANCE REQUEST/SPECIAL EXCEPTIONS (\$100.00) 2   NOTES:   ': IN DETERMINING THE FEE, PLEASE USE THE EXACT ACREAGE WHEN MULTIPLYING BY THE PER ACRE AMOUNT. FOR REQUESTS ON LESS THAN ONE ACRE, ROUND UP TO ONE (1) ACRE.   * A \$1.000.00 FEE WILL BE ADDED TO THE APPLICATION FEE FOR ANY REQUEST THAT INVOLVES CONSTRUCTION WITHOUT OR NOT IN COMPLIANCE TO AN APPROVED BUILDING					
	ORMATION [PLEASE PRINT]								
ADDRES		HWAY 276, ROO	CKWALL,	TX 7	5032				
SUBDIVISIO	REVELATION				LOT	1	BLOCK	1	
GENERAL LOCATIO	LAMBRETH TRA	LAMBRETH TRACT EAST OF JOHN KING				COVERY	BLVD. 8	& SH 276	
ZONING SITE P	LAN AND PLATTING IN	FORMATION (PLEASE	PRINTI						
			CURREI	NT USE LAND / AG					
	JIGHT INDUSTRI		PROPOSI	PROPOSED USE LIGHT INDUSTRIAL			L		
	18.48	LOTS [CURRENT]			LOTS	[PROPOSED]	1		
SITE PLANS AND REGARD TO ITS	D PLATS: BY CHECKING THIS BO APPROVAL PROCESS, AND FAILD DENIAL OF YOUR CASE.	X YOU ACKNOWLEDGE TH	IAT DUE TO TH	IE PASSAG ENTS BY T	GE OF <u>HB3167</u> T	HE CITY NO LON	IGER HAS FL	exibility with Xalendar Will	
OWNER/APPLIC	ANT/AGENT INFORMA	TION [PLEASE PRINT/CHE	ECK THE PRIMA		ACT/ORIGINAL SI	GNATURES ARE	REQUIRED]		
	Reserve Capital - Roden	vall Industrial SPE		CANT					
CONTACT PERSON	Justin Toon		CONTACT PE	RSON					
ADDRESS	12404 Park Central	Dr	ADD	RESS					
	Ste 250.5								
CITY, STATE & ZIP	Dallas, TX 75251		CITY, STATE						
	214-988-1360			HONE					
E-MAIL	Justin@reservecappa	rtnes.com	E	-MAIL					
BEFORE ME, THE UNDER	CATION [REQUIRED] RSIGNED AUTHORITY, ON THIS D/ ION ON THIS APPLICATION TO BE	AY PERSONALLY APPEARED	FOLLOWING:	FR	iley	[OWNER]	THE UNDER	rsigned, who	
SUBMITTED IN CONTAINE SUBMITTED IN CONJUNCT	AM THE OWNER FOR THE PURPO TO COVER THE CO 20 <b>2-1</b> . BY SIGNING D WITHIN THIS APPLICATION TO TION WITH THIS APPLICATION, IF SU AND SEAL OF OFFICE ON THIS TH OWNER'S SIGNATURE FOR THE STATE OF TEXAS	ST OF THIS APPLICATION, HAS S THIS APPLICATION, I AGREI THE PUBLIC. THE CITY IS CH REPRODUCTION IS ASSOC	S BEEN PAID TO E THAT THE CIT ALSO AUTHORI CIATED OR IN RE	THE CITY C Y OF ROCH	OF ROCKWALL ON WALL (I.E. "CITY" DERMITTED O A REQUES FO	THIS THE ) IS AUTHORIZED R PUBLIC INFORM Nota	AND PERMITT AND PERMITT ATION FRED ary ID #1346 commission f comber 20,	DAY OF ED TO PROVIDE ERICK	
Di	EVELOPMENT APPLICATION • CI	OF ROCKWALL • 385 SOL	JTH GOLIAD ST	REET • RC	OCKWALL, TX 750	087 • [P] (972) 7	71-7745		







City of Rockwall Planning & Zoning Department 385 S. Goliad Street Rockwall, Texas 75087 (P): (972) 771-7745 (W): www.rockwall.com

The City of Rockwall GIS maps are continually under development and therefore subject to change without notice. While we endeavor to provide timely and accurate information, we make no guarantees. The City of Rockwall makes no warranty, express or implied, including warranties of merchantability and fitness for a particular purpose. Use of the information is the sole responsibility of the user.









WHEREAS RESERVE CAPITAL-ROCKWALL INDUSTRIAL SPE, LLC, IS THE OWNER OF A TRACT OF land in the County of Rockwall. State of Texas, said tract being described as follows:

BEING a tract of land situated in the James M. Allen Survey, Abstract Number 2, City of Rockwall, Rockwall County, Texas, and being all of Tract 1 and Tract 2 as described in Special Warranty Deed to Reserve Capital-Rockwall Industrial SPE, LLC as recorded in Instrument Number 20230000005109 of the Official Public Records of Rockwall County, Texas (O.P.R.R.C.T.), and being more particularly described as follows:

BEGINNING at a found 5/8-inch iron rod with plastic cap stamped "Maddox Surveying RPLS 5430" (hereinafter referred to as "with Maddox cap") at the northeast corner of said Tract 1, being the northwest corner of Lot 1, Block B, Rockwall Technology Park, an addition to the City of Rockwall recorded in Cabinet D, Slide 221 P.R.R.C.T. and being in the south right-of-way line of Discovery Boulevard as described in Special Warranty Deed to the City of Rockwall recorded in Volume 6169. Page 198 O.P.R.R.C.T.;

THENCE South 01 degree 32 minutes 40 seconds East, departing said south right-of-way line, with the east line of said Tract 1 and with the west line of said Rockwall Technology Park, passing at a distance of 452.28 feet a found 1/2-inch iron rod with plastic cap stamped Weir & Assoc. Inc." at the southwest corner of said Lot 1 and the northwest corner of Lot 2, of said Block B, and continuing, in all a total distance of 511.33 feet to a found 1/2-inch iron rod for the northeast corner of Lot 1 Block A, Peak Pedi Medical Office, an addition to the City of Rockwall recorded in Cabinet I, Slide 183 O.P.R.R.C.T.:

THENCE South 89 degrees 42 minutes 05 seconds West, with the north line of said Lot 1, Block A, a distance of 148.89 feet, to a found 1/2-inch iron rod for the northwest corner of said Lot 1, Block A;

THENCE South 01 degree 32 minutes 38 seconds East, with the west line of said Lot 1, Block A, a distance of 274.54 feet to a found 5/8-inch iron rod with a pink plastic TxDot cap (hereafter referred to as "found TxDot Monument") for the southeast corner of the herein described tract, and being the northeast corner of a called 0.108 acre Right-of-Way dedication to the State of Texas for FM 276 (a variable width right-of-way) as recorded in Instrument Number 20160000015096 O.P.R.R.C.T.;

**THENCE** with the north right-of-way line of said FM 276 and south line of said Tract 1, the following courses and distances:

South 89 degrees 10 minutes 54 seconds West, a distance of 314.25 feet to a found TxDot Monument in the east line of an abandoned 1.2654 acre right-of-way formerly known as Carrier Drive, and the northwest corner of said 0.108 acre right-of-way dedication;

South 45 degrees 48 minutes 51 seconds East, with said east line and the west line of said 0.108 acre right-of-way dedication, a distance of 20.54 feet to a set 1/2-inch iron rod with a yellow plastic cap stamped "Halff" for corner;

South 89 degrees 09 minutes 21 seconds West, a distance of 133.46 feet to a set 1/2-inch iron rod with a yellow plastic cap stamped "Halff" for corner, being the southeast corner of a called 0.152 acre Right-of-Way dedication to the State of Texas for FM 276 as recorded in Instrument Number 20160000015091 O.P.R.R.C.T., being the southwest corner of said abandoned Carrier Drive;

North 44 degrees 11 minutes 09 seconds East, with the east line of said 0.152 acre right-of-way dedication and west line of said abandoned Carrier Drive, a distance of 20.63 feet to a set 1/2-inch iron rod with a yellow plastic cap stamped "Halff" for the northeast corner of said 0.152 acre right-of-way dedication;

South 89 degrees 10 minutes 54 seconds West, departing said west line, with the north line of said 0.152 acre right-of-way dedication, passing at a called distance of 439.88 feet the northwest corner of said 0.152 acre right-of-way dedication, same being the southwest corner of said Tract 1, the southeast corner of said Tract 2 and the northeast corner of a called 0.026 acre Right-of-Way dedication to the State of Texas for FM 276 as recorded in Instrument Number 20160000015467 O.P.R.R.C.T., and continuing along the south line of said Tract 2 and north line of said 0.026 acre Right-of-way dedication, in all a total distance of 515.20 feet to the southwest corner of said Tract 2, being the northwest corner of said 0.026 acre Right-of-way dedication, and from which point a found 1/2-inch iron rod with a yellow plastic cap stamped "Burns Surveying" bears North 56 degrees 35 minutes West, 0.51 feet, and said point being on the east line of a called 3.682 acre tract of land described in Special Warranty Deed to ADV Rockwall John King Property Owner, LLC, as recorded in Instrument Number 20230000001509, O.P.R.R.C.T.;

THENCE North 00 degrees 31 minutes 37 seconds West, with the west line of Tract 2 and Tract 1 and the east line of said 3.682 acre tract, passing at a distance of 596.21 feet the northeast corner of said 3.682 acre tract, and continuing with said west line of Tract 2, in all a total distance of 842.47 feet to a found 5/8-inch iron rod with Maddox cap at the northwest corner of said Tract 1, and being in the south right-of-way line of said Discovery Boulevard;

THENCE with the south right-of-way line of said Discovery Boulevard and north line of said Tract 1, the following courses and distances:

South 65 degrees 23 minutes 20 seconds East, a distance of 13.91 feet to a found 5/8-inch iron rod with Maddox cap at the beginning of a curve to the left;

With said curve to the left, having a radius of 657.50 feet, through a central angle of 05 degrees 23 minutes 06 seconds, an arc distance of 61.79 feet, and whose chord bears South 67 degrees 22 minutes 29 seconds East 61.77 feet to a found 5/8-inch iron rod with Maddox cap:

South 30 degrees 46 minutes 48 seconds East, a distance of 17.30 feet to a found 5/8-inch iron rod with Maddox cap;

North 59 degrees 20 minutes 10 seconds East, a distance of 14.69 feet to a found 5/8-inch iron rod with Maddox cap at the beginning of a non-tangent curve to the left;

With said curve to the left, having a radius of 657.50 feet, through a central angle of 16 degrees 36 minutes 36 seconds, an arc distance of 190.61 feet and whose chord bears South 80 degrees 21 minutes 07 seconds East, a distance of 189.94 feet to a found 5/8-inch iron rod with Maddox cap:

North 89 degrees 13 minutes 10 seconds East, a distance of 7.17 feet to a found 5/8-inch iron rod with Maddox cap;

South 03 degrees 06 minutes 22 seconds West, a distance of 1.50 feet to a found 5/8-inch iron rod with Maddox cap;

South 30 degrees 42 minutes 06 seconds East, a distance of 34.47 feet to a found 5/8-inch iron rod with Maddox cap:

North 89 degrees 28 minutes 57 seconds East, a distance of 35.31 feet to a found 5/8-inch iron rod with Maddox cap:

North 29 degrees 28 minutes 57 seconds East, a distance of 34.60 feet to a found 5/8-inch iron rod with Maddox cap.

North 00 degrees 55 minutes 38 seconds West, a distance of 16.68 feet to a found 5/8-inch iron rod with Maddox cap;

North 89 degrees 12 minutes 06 seconds East, passing at a distance of 158.53 feet a found 5/8-inch iron rod with plastic cap stamped "Burns Surveying" at the northwest corner of said abandoned Carrier Drive, and continuing with the north line of said Tract 1, in all a total distance of 714.07 feet, to the POINT OF BEGINNING AND CONTAINING 804,976 square feet or 18.480 acres of land more or less.

NOW, THEREFORE, KNOW ALL MEN BY THESE PRESENTS: STATE OF TEXAS

### COUNTY OF ROCKWALL

I (we) the undersigned owner(s) of the land shown on this plat, and designated herein as the REVELATION subdivision to the City of Rockwall, Texas, and whose name is subscribed hereto, hereby dedicate to the use of the public forever all streets, alleys, parks, water courses, drains, easements and public places thereon shown on the purpose and consideration therein expressed. I (we) further certify that all other parties who have a mortgage or lien interest in the REVELATION subdivision have been notified and signed this plat. I (we) understand and do hereby reserve the easement strips shown on this plat for the purposes stated and for the mutual use and accommodation of all utilities desiring to use or using same. I (we) also understand the following;

- 1. No buildings shall be constructed or placed upon, over, or across the utility easements as described herein.
- 2. Any public utility shall have the right to remove and keep removed all or part of any buildings, fences, trees, shrubs, or other growths or improvements which in any way endanger or interfere with construction, maintenance or efficiency of their respective system on any of these easement strips; and any public utility shall at all times have the right of ingress or egress to, from and upon the said easement strips for purpose of construction, reconstruction, inspecting, patrolling, maintaining, and either adding to or removing all or part of their respective system without the necessity of, at any time, procuring the permission of anyone.
- 3. The City of Rockwall will not be responsible for any claims of any nature resulting from or occasioned by the establishment of grade of streets in the subdivision.
- 4. The developer and subdivision engineer shall bear total responsibility for storm drain improvements.
- 5. The developer shall be responsible for the necessary facilities to provide drainage patterns and drainage controls such that properties within the drainage area are not adversely affected by storm drainage from the development.
- 6. No house dwelling unit, or other structure shall be constructed on any lot in this addition by the owner or any other person until the developer and/or owner has complied with all requirements of the Subdivision Regulations of the City of Rockwall regarding improvements with respect to the entire block on the street or streets on which property abuts, including the actual installation of streets with the required base and paving, curb and gutter, water and sewer, drainage structures, storm structures, storm sewers, and alleys, all according to the specifications of the City of Rockwall: or

Until an escrow deposit, sufficient to pay for the cost of such improvements, as determined by the city's engineer and/or city administrator, computed on a private commercial rate basis, has been made with the city secretary, accompanied by an agreement signed by the developer and/or owner, authorizing the city to make such improvements at prevailing private commercial rates, or have the same made by a contractor and pay for the same out of the escrow deposit, should the developer and/or owner fail or refuse to install the required improvements within the time stated in such written agreement, but in no case shall the City be obligated to make such improvements itself. Such deposit may be used by the owner and/or developer as progress payments as the work progresses in making such improvements by making certified requisitions to the city secretary, supported by evidence of work done; or

Until the developer and/or owner files a corporate surety bond with the city secretary in a sum equal to the cost of such improvements for the designated area, guaranteeing the installation thereof within the time stated in the bond, which time shall be fixed by the city council of the City of Rockwall.

I (we) further acknowledge that the dedications and/or exaction's made herein are proportional to the impact of the Subdivision upon the public services required in order that the development will comport with the present and future growth needs of the City, I (we), my (our) successors and assigns hereby waive any claim, damage, or cause of action that I (we) may have as a result of the dedication of exactions made herein.

Property Owner Signature

#### STATE OF TEXAS COUNTY OF ROCKWALL

Before me, the undersigned authority, on this day personally appeared [PROPERTY OWNER], known to me to be the person whose name is subscribed to the foregoing instrument, and acknowledged to me that he executed the same for the purpose and consideration therein stated.

Given upon my hand and seal of office this [DAY] day of [MONTH]. [YEAR].

Notary Public in and for the State of Texas My Commission Expires

Signature of Party with Mortgage or Lien Interest [IF APPLICABLE:]

STATE OF TEXAS COUNTY OF ROCKWALL

Before me, the undersigned authority, on this day personally appeared [LIEN HOLDER], known to me to be the person whose name is subscribed to the foregoing instrument, and acknowledged to me that he executed the same for the purpose and consideration therein stated.

Given upon my hand and seal of office this [DAY] day of [MONTH], [YEAR].

Notary Public in and for the State of Texas My Commission Expires

OWNER

RESERVE CAPITAL-ROCKWALL INDUSTRIAL SPE LLC 15110 DALLAS PKWY P 0 B0X 670551 DALLAS, TEXAS 75367 CONTACT: JUSTIN TOON C: (214)-577-6789

DEVELOPER

INDUSTRIAL RESERVE 15110 DALLAS PKWY P 0 B0X 670551 DALLAS, TEXAS 75367 CONTACT: JUSTIN TOON C: (214)-577-6789

#### **GENERAL NOTES:**

- 1. This survey was performed without the benefit of a commitment for title insurance, the surveyor did not abstract the property for easements, rights-of-way or any other encumbrances,
- 2. The Basis of Bearing is the Texas Coordinate System of 1983, North Central Zone (4202). All distances shown hereon are surface distances.
- 3. By graphical plotting, this property lies within Zone "X" (Unshaded) based on the Flood Insurance Rate Map Rockwall County, Texas and Incorporated Areas, Panel No. 48397C0045L, dated September 26, 2008, published by the Federal Emergency Management Agency. Zone "X" (Unshaded) is defined as "Areas determined to be outside the 0.2% annual chance floodplain. The Surveyor utilizes the above referenced flood plain information for this determination and the Surveyor does not certify that revised flood plain information has or has not been published by the Federal Emergency Management Agency or some other source.
- 4. Selling a portion of this addition by metes and bounds is unlawful and a violation of the Subdivision Ordinance of the City of Rockwall and Chapter 212, Municipal Regulation of Subdivisions and Property Development, of the Texas Local Government Code, and shall be subject to the City of Rockwall withholding utilities and building permits.
- 5. It shall be the policy of the City of Rockwall to withhold issuing building permits until all streets. water, sewer and storm drainage systems have been accepted by the City. The approval of a subdivision plat by the City of Rockwall does not constitute any representation, assurance or guarantee that any building within such subdivision plat shall be approved, authorized or permit issued, nor shall such approval constitute any representation, assurance or guarantee by the City of Rockwall of the adequacy and availability for water and sanitary sewer for personal use and fire protection within such subdivision plat, as required under the Subdivision Ordinance of the City of Rockwall.
- 6. The property owner shall be responsible for maintaining, repairing, and replacing and shall bear sole liability of all systems within the drainage and detention easements.
- 7. All Fire Lanes will be constructed, maintained, repaired and replaced by the property owner. Fire Lanes shall be constructed in accordance with the approved Civil Engineering Plans for both on-site and off-site Fire Lane improvements.
- 8. All decorative signed, posts, or lights installed in public right-of-way shall be installed, maintained, repaired, and replaced by the Homeowner's Association (HOA).
- 9. The property is currently zoned L.I. (Light Industrial)

STANDARD CITY SIGNATURE BLOCK

Planning & Zoning Commission, Chairman

#### **APPROVED:**

SURVEYOR

HALFF ASSOCIATES, INC.

RICHARDSON, TX 75081

PHONE: (214)-346-6200

CONTACT: ANDY SHAFER

1201 NORTH BOWSER ROAD

I hereby certify that the above and foregoing plat of an addition to the City of Rockwall, Texas, was approved by the City Council of the City of Rockwall on the [DAY] day of [MONTH], [YEAR].

Date

This approval shall be invalid unless the approved plat for such addition is recorded in the office of the County Clerk of Rockwall, County, Texas, within one hundred eighty (180) days from said date of final approval. WITNESS OUR HANDS, this [DAY] day of [MONTH], [YEAR].

Mayor, City of Rockwall

City Secretary

**City Engineer** 

#### SURVEYOR'S CERTIFICATE

NOW, THEREFORE KNOW ALL MEN BY THESE PRESENTS:

THAT I, Andrew J. Shafer, do hereby certify that I prepared this plat from an actual and accurate survey of the land, and that the corner monuments shown thereon were properly placed under my personal supervision.

ANDREW J. SHAFER **REGISTERED PROFESSIONAL LAND SURVEYOR TEXAS NO. 5017 TBPELS FIRM NO. 10029600** 

# **FINAL PLAT** REVELATION LOT 1, BLOCK 1

**BEING AN** 18.480 ACRES ADDITION TO THE **CITY OF ROCKWALL** ROCKWALL COUNTY, TEXAS SITUATED IN THE JAMES M. ALLEN SURVEY,

021)

 $\sim$ 02

 $\sim$ 

 $\bigcirc$ 





- DATE: September 4, 2024
- TO: Justin Toon 12404 Part Central Drive Suite 250-S Dallas, Texas 75251
- FROM: Bethany Ross City of Rockwall Planning and Zoning Department 385 S. Goliad Street Rockwall, TX 75087

SUBJECT: P2024-029; Final Plat for Lot 1, Block A, Revelation Addition

Justin:

This letter serves to notify you that the above referenced platting case that you submitted for consideration by the City of Rockwall was approved by the City Council on September 3, 2024. The following is a record of all recommendations, voting records and conditions of approval:

#### Staff Recommendations

- (1) All technical comments from the Engineering, Planning and Fire Departments shall be addressed prior to the filing of this plat; and,
- (2) Any construction resulting from the approval of this <u>Final Plat</u> shall conform to the requirements set forth by the Unified Development Code (UDC), the International Building Code (IBC), the Rockwall Municipal Code of Ordinances, city adopted engineering and fire codes and with all other applicable regulatory requirements administered and/or enforced by the state and federal government.

#### Planning and Zoning Commission

On August 27, 2024, the Planning and Zoning Commission approved a motion to approve the Final Plat by a vote of 7-0.

City Council

On September 3, 2024, the City Council approved a motion to approve the Final Plat by a vote of 7-0.

Prior to submitting the required materials for filing, please send or submit a physical or digital copy of the plat to allow staff to ensure that all outstanding comments have been addressed. Once staff has verified all comments have been addressed you will be required to submit -- at a minimum -- the following:

- (1) One (1) set(s) of mylar copies of the plat.
- (2) One (1) tax certificate for each property being platted that demonstrates that the current years taxes have been paid.
- (3) A check for the filing fees (See below) made out to the Rockwall County Clerk's Office.

#### FILING FEES:

**Mylars:** \$50.00 per page for the 1<sup>st</sup> set only (*No charge for additional sets*). **Tax Certificates:** \$30.00 for the 1<sup>st</sup> certificate and \$4.00 for each additional certificate.

Please note that the filling fee amount above is only an estimate and that filing fees are subject to change based on the requirements of the *Rockwall County Clerk's Office*. In addition, if you are submitting mylars between <u>September 1<sup>st</sup></u> and <u>December 31<sup>st</sup></u>, you will be required to submit the current year's tax receipt showing that all assessed taxes have been paid. If

taxes have not been assessed on the property being platted, a statement/letter from the Rockwall Central Appraisal District (RCAD) and an additional \$4.00 filing fee will be required to be submitted to staff.

All plats must be submitted to the City with the required filing fees and tax certificates a minimum of 180-days from the approval date. Failure to adhere to this deadline, will result in the plat being expired in accordance with the requirements of Chapter 38, *Subdivisions*, of the Municipal Code of Ordinances. Should you have any questions or concerns regarding your plat or the platting process, please feel free to contact me a (972) 772-6488.

Sincerely,

Bethany Ross, Planner

City of Rockwall Planning and Zoning Department