

CASE COVER SHEET

City of Rockwall Planning and Zoning Department 385 S. Goliad Street Rockwall, Texas 75087

PLANNING & ZONING CASE NO.

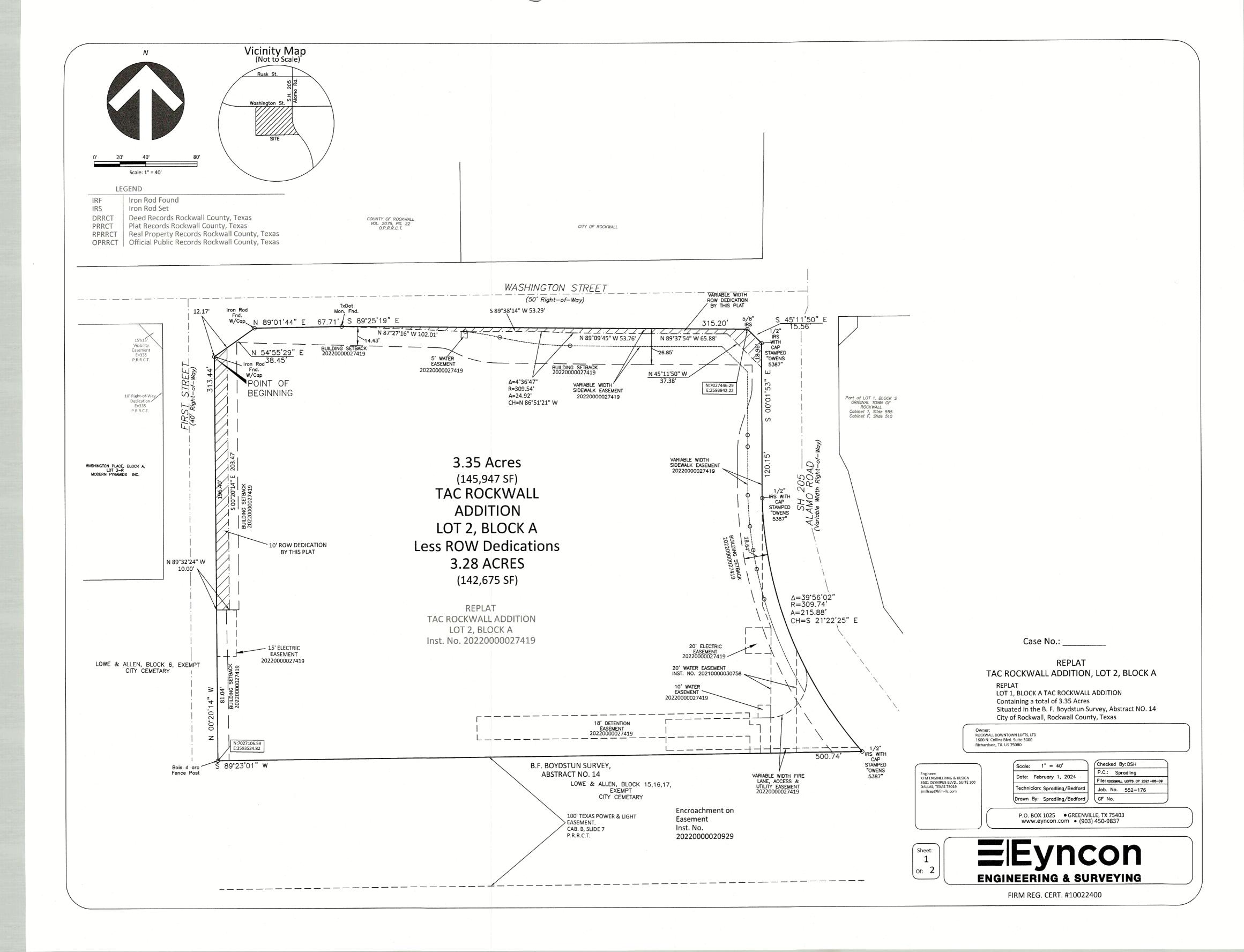
PLANNING & ZONING FEE

| PLATTING APPLICATION MASTER PLAT PRELIMINARY PLAT FINAL PLAT REPLAT AMENDING OR MINOR PLAT PLAT REINSTATEMENT REQUEST SITE PLAN APPLICATION SITE PLAN AMENDED SITE PLAN/ELEVATIONS/LANDSCAPING | ZONING APPLICATION ZONING CHANGE SPECIFIC USE PERMIT PD DEVELOPMENT PLAN OTHER APPLICATION TREE REMOVAL VARIANCE REQUEST/SPECIAL EXCEPTIONS |
|---|---|
|---|---|

RECORD OF RECOMMENDATIONS, VOTING RECORDS, AND CONDITIONS OF APPROVAL

| ARCHITECTURE REVIEW BOARD | CITY COUNCIL READING #2 |
|--------------------------------|-------------------------|
| PLANNING AND ZONING COMMISSION | CONDITIONS OF APPROVAL |
| CITY COUNCIL READING #1 | NOTES |
| | |

| | DEVELOPMENT APPLICA City of Rockwall Planning and Zoning Department 385 S. Goliad Street Rockwall, Texas 75087 | | PLA NOT CITY SIGN DIRE CITY | IFF USE ONLY NNING & ZONING CA E: THE APPLICATIOI UNTIL THE PLANNII VED BELOW. CTOR OF PLANNING COR OF PLANNING | N IS NOT CONSI NG DIRECTOR A | AND CITY ENGI | | |
|---|--|--|--|---|---|-----------------------------------|-------------------------------|--|
| PLEASE CHECK THE | APPROPRIATE BOX BELOW TO INDICATE THE TYPE C | OF DEVELOPMEN | IT RE | QUEST [SELECT C | ONLY ONE BO | X]: | | |
| PLATTING APPLICATION FEES: □ MASTER PLAT (\$100.00 + \$15.00 ACRE) 1 □ PRELIMINARY PLAT (\$200.00 + \$15.00 ACRE) 1 □ FINAL PLAT (\$300.00 + \$20.00 ACRE) 1 □ FINAL PLAT (\$300.00 + \$20.00 ACRE) 1 □ AMENDING OR MINOR PLAT (\$150.00) □ PLAT REINSTATEMENT REQUEST (\$100.00) SITE PLAN (\$250.00 + \$20.00 ACRE) 1 | | | ZONING APPLICATION FEES: ZONING CHANGE (\$200.00 + \$15.00 ACRE) 1 SPECIFIC USE PERMIT (\$200.00 + \$15.00 ACRE) 1 PD DEVELOPMENT PLANS (\$200.00 + \$15.00 ACRE) 1 OTHER APPLICATION FEES: TREE REMOVAL (\$75.00) VARIANCE REQUEST/SPECIAL EXCEPTIONS (\$100.00) 2 NOTES: 'N DETERMINING THE FEE, PLEASE USE THE EXACT ACREAGE WHEN MULTIPLYING BY THE PER ACRE AMOUNT. FOR REQUESTS ON LESS THAN ONE ACRE, ROUND UP TO ONE (1) ACRE. 2: A \$1,000.00 | | | | | |
| | E PLAN/ELEVATIONS/LANDSCAPING PLAN (\$100.00) | INVOLVES CO | ÖNSTRI | JCTION WITHOUT OR N | DT IN COMPLIANC | E TO AN APPROV | ED BUILDING | |
| | | | | | | | | |
| PROPERTY INFO | ORMATION [PLEASE PRINT] | | | | | | | |
| ADDRES | S 201 W. WASHINGTON STREET, ROCKV | VALL, TX 7508 | 37 | | | | | |
| SUBDIVISIO | N TAC ROCKWALL ADDITION | | | LOT | 2 | BLOCK | A | |
| GENERAL LOCATIO | SW INTERSECTION OF WASHINGTON | STREET AND | ALA | MOROAD | | | | |
| ZONING SITE P | LAN AND PLATTING INFORMATION [PLEAS | | | | | | | |
| CURRENT ZONING | | | USE | VACANT/ P | OLICE PAR | | | |
| | | | | | | | | |
| PROPOSED ZONING | NA | PROPOSED | OSE | UNDAIN RESI | DENIAL | | | |
| ACREAGE 3.35 LOTS [CURRENT] 1 LOTS [PROPOSED] 1 | | | | | | | | |
| REGARD TO ITS | <u>D PLATS:</u> BY CHECKING THIS BOX YOU ACKNOWLEDGE T. APPROVAL PROCESS, AND FAILURE TO ADDRESS ANY OF DENIAL OF YOUR CASE. | 'HAT DUE TO THE STAFF'S COMMEN | PASS ITS BY | AGE OF <u>HB3167</u> TH (THE DATE PROVID | IE CITY NO LO IED ON THE DE | NGER HAS FLE VELOPMENT C/ | XIBILITY WITH ALENDAR WILL | |
| OWNER/APPLIC | ANT/AGENT INFORMATION [PLEASE PRINT/CH | ECK THE PRIMAR | YCON | ITACT/ORIGINAL SIC | SNATURES ARE | REQUIRED | | |
| | ROCKWALL DOWNTOWN LOFTS, LTD. | | ANT | KFM ENGINE | ERING & D | ESIGN | | |
| CONTACT PERSON | TONY S. AUSTIN | CONTACT PERS | SON | JOSH MILLSA | P | | | |
| ADDRESS | 1600 N. COLLINS BLVD. SUITE 3000 | ADDR | ESS | 3501 OLYMP | US BLVD. | | | |
| | | | | | | | | |
| CITY, STATE & ZIP | RICHARDSON, TX 75080 | CITY, STATE & | ZIP | DALLAS, TX 7 | 5019 | | | |
| PHONE | 214-507-9055 | PHO | ONE | 469-899-0530 | 5 | | | |
| E-MAIL | tsaustin@tac-inc.net | E-N | 1AIL | jmillsap@kfm | n-llc.com | | | |
| NOTARY VERIFICATION [REQUIRED] BEFORE ME, THE UNDERSIGNED AUTHORITY, ON THIS DAY PERSONALLY APPEARED | | | | | | | | |
| \$APRIL INFORMATION CONTAINE | I AM THE OWNER FOR THE PURPOSE OF THIS APPLICATION; AU TO COVER THE COST OF THIS APPLICATION, HA 2024. BY SIGNING THIS APPLICATION, I AGRE D WITHIN THIS APPLICATION TO THE PUBLIC. THE CITY IS TION WITH THIS APPLICATION, IF SUCH REPRODUCTION IS ASSO | AS BEEN PAID TO TH EE THAT THE CITY ALSO AUTHORIZE | ie cit of RC D ANI | Y OF ROCKWALL ON T OCKWALL (I.E. "CITY") O PERMITTED TO RE | THIS THE IS AUTHORIZED EPRODUCE ANY | 19 AND PERMITTE COPYRIGHTED | DAY OF D TO PROVIDE | |
| GIVEN UNDER MY HAND | AND SEAL OF OFFICE ON THIS THE AND AND OF MAR | IV | 20_2 | 4 1= | | | | |
| | OWNER'S SIGNATURE | | | 110 | YA / | ATHRYN D. I ary Public, Sta | | |
| NOTARY PUBLIC IN AND | FOR THE STATE OF TEXAS Latry | dylia | h | MY | | nm. Expires (Notary ID 6: | 06-02-2028 | |



STATE OF TEXAS COUNTY OF ROCKWALL

BEING a 3.35 acre tract of land situated in the B.F. BOYDSTUN SURVEY, ABSTRACT NO. 14 in the City of Rockwall, Rockwall County, Texas and being all of TAC ROCKWALL ADDITION, LOT 1, BLOCK A as recorded in Clerk File #20210000027157, Official Public Records, Rockwall County, Texas, and being more particularly described as follows:

BEGINNING at an iron rod with cap found for the southerly corner of a corner cut-off line at the intersection of the east line of said FIRST STREET (apparent 30 ' in width) with the south line of WASHINGTON STREET (apparent 50' in width);

THENCE with the south line of said Washington Street with said corner cut-off line, NORTH 54°55'29" EAST a distance of 38.45 feet to an iron rod with cap found for corner;

THENCE with the south line of said Washington Street, NORTH 89°01'44" EAST a distance of 67.71 feet to a TxDot Monument found for corner;

THENCE continuing with the south line of said Washington Street, SOUTH 89°25'19" EAST a distance of 315.20 feet to a 5/8 inch iron rod found for corner for the northerly corner of a corner cut-off line located at the intersection of the west line of State Highway 205 (ALAMO ROAD)(variable width);

THENCE with the west line of State Highway 205 (ALAMO ROAD), SOUTH 45°11'50" EAST a distance of 15.56 feet to a 1/2 inch iron rod with cap stamped Owens found for corner;

THENCE continuing with the west line of said State Highway 205 (ALAMO ROAD), SOUTH 00°01'53" EAST a distance of 120.15 feet to a 1/2 inch iron rod with cap stamped Owens found for the beginning of a curve to the left having a radius of 309.74 feet and a chord bearing of South 21°22'25" East;

THENCE continuing with the west line of said State Highway 205 (ALAMO ROAD) with said curve to the left through a central angle of 39°56'02" for an arc length of 215.88 feet to a 1/2 inch iron rod with cap stamped Owens found for the southeast corner of the herein described tract of land;

THENCE departing the west line of said State Highway 205 (ALAMO ROAD), SOUTH 89°23'01" WEST a distance of 500.74 feet to a Bois-d-arc fence post found for the southwest corner of herein described tract of land and being located in the east line of said FIRST STREET;

THENCE with the east line of said FIRST STREET, NORTH 00°20'14" WEST a distance of 313.44 feet to the POINT OF BEGINNING;

CONTAINING within these metes and bounds 3.35 acres or 145,947 square feet of land more or less.

SURVEYOR'S CERTIFICATE

NOW, THEREFORE KNOW ALL MEN BY THESE PRESENTS:

THAT I, Donald S. Holder, do hereby certify that I prepared this plat from an actual and accurate survey of the land, and that the corner monuments shown thereon were properly placed under my personal supervision. "Preliminary, this document shall not be recorded for any purpose and shall not be used or viewed or relied upon as a final survey document."

Donald S. Holder Registered Professional Land Surveyor No. 5266 sholder@eyncon.com Eyncon Engineering & Surveying PO Box 1025 Greenville, Texas 75403

NOW, THEREFORE, KNOW ALL MEN BY THESE PRESENTS: STATE OF TEXAS COUNTY OF ROCKWALL

We, ROCKWALL DOWNTOWN LOFTS, LTD., the undersigned owner of the land shown on this plat, and designated herein as the TAC ROCKWALL ADDITION subdivision to the City of Rockwall, Texas, and whose name is subscribed hereto, hereby dedicate to the use of the public forever all streets, alleys, parks, water courses, drains, easements and public places thereon shown on the purpose and consideration therein expressed. We further certify that all other parties who have a mortgage or lien interest in the TAC ROCKWALL ADDITION subdivision have been notified and signed this plat. We understand and do hereby reserve the easement strips shown on this plat for the purposes stated and for the mutual use and accommodation of all utilities desiring to use or using same. We also understand the following:

1. No buildings shall be constructed or placed upon, over, or across the utility easements as described herein

2. Any public utility shall have the right to remove and keep removed all or part of any buildings, fences, trees, shrubs, or other growths or improvements which in any way endanger or interfere with construction, maintenance or efficiency of their respective system on any of these easement strips; and any public utility shall at all times have the right of ingress or egress to, from and upon the said easement strips for purpose of construction, reconstruction, inspecting, patrolling, maintaining, and either adding to or removing all or part of their respective system without the necessity of, at any time, procuring the permission of anyone.

3. The City of Rockwall will not be responsible for any claims of any nature resulting from or occasioned by the establishment of grade of streets in the subdivision

4. The developer and subdivision engineer shall bear total responsibility for storm drain improvements.

5. The developer shall be responsible for the necessary facilities to provide drainage patterns and drainage controls such that properties within the drainage area are not adversely affected by storm drainage from the development

6. No house dwelling unit, or other structure shall be constructed on any lot in this addition by the owner or any other person until the developer and/or owner has complied with all requirements of the Subdivision Regulations of the City of Rockwall regarding improvements with respect to the entire block on the street or streets on which property abuts, including the actual installation of streets with the required base and paving, curb and gutter, water and sewer, drainage structures, storm structures, storm sewers, and alleys, all according to the specifications of the City of Rockwall;

7. Property owner is responsible for maintenance, repair, and replacement of all detention/drainage facilities in easements:

8. Abandonment and Conveyance: Notwithstanding anything to the contrary contained herein: (i) the purpose of this plat is to be filed in connection with the conveyance of all of the property shown hereon to Rockwall Downtown Lofts, Ltd., a Texas limited partnership, (ii) all parties hereto agree to execute and deliver all such further documents and instruments necessary to effectuate such conveyance and abandonment any existing right of way to Rockwall Downtown Lofts, Ltd., a Texas limited partnership.

Until an escrow deposit, sufficient to pay for the cost of such improvements, as determined by the city's engineer and/or city administrator, computed on a private commercial rate basis, has been made with the city secretary, accompanied by an agreement signed by the developer and/or owner, authorizing the city to make such improvements at prevailing private commercial rates, or have the same made by a contractor and pay for the same out of the escrow deposit, should the developer and/or owner fail or refuse to install the required improvements within the time stated in such written agreement, but in no case shall the City be obligated to make such improvements itself. Such deposit may be used by the owner and/or developer as progress payments as the work progresses in making such improvements by making certified requisitions to the city secretary, supported by evidence of work done; or

Until the developer and/or owner files a corporate surety bond with the city secretary in a sum equal to the cost of such improvements for the designated area, guaranteeing the installation thereof within the time stated in the bond, which time shall be fixed by the city council of the City of Rockwall.

We further acknowledge that the dedications and/or exaction's made herein are proportional to the impact of the Subdivision upon the public services required in order that the development will comport with the present and future growth needs of the City; We, my (our) successors and assigns hereby waive any claim, damage, or cause of action that We may have as a result of the dedication of exactions made

RECOMMENDED FOR FINAL APPROVAL

Planning and Zoning Commission Date APPROVED

Mayor, City of Rockwall

ROCKWALL DOWNTOWN LOFTS, LTD., a Texas limited partnership

By: ROCKWALL DOWNTOWN LOFTS GP, LP, a Texas limited partnership, General Partner

By: TONY AUSTIN COMPANY, INC., Managing General Partner


By: Tony S. Austin, President

STATE OF TEXAS COUNTY OF ROCKWALL

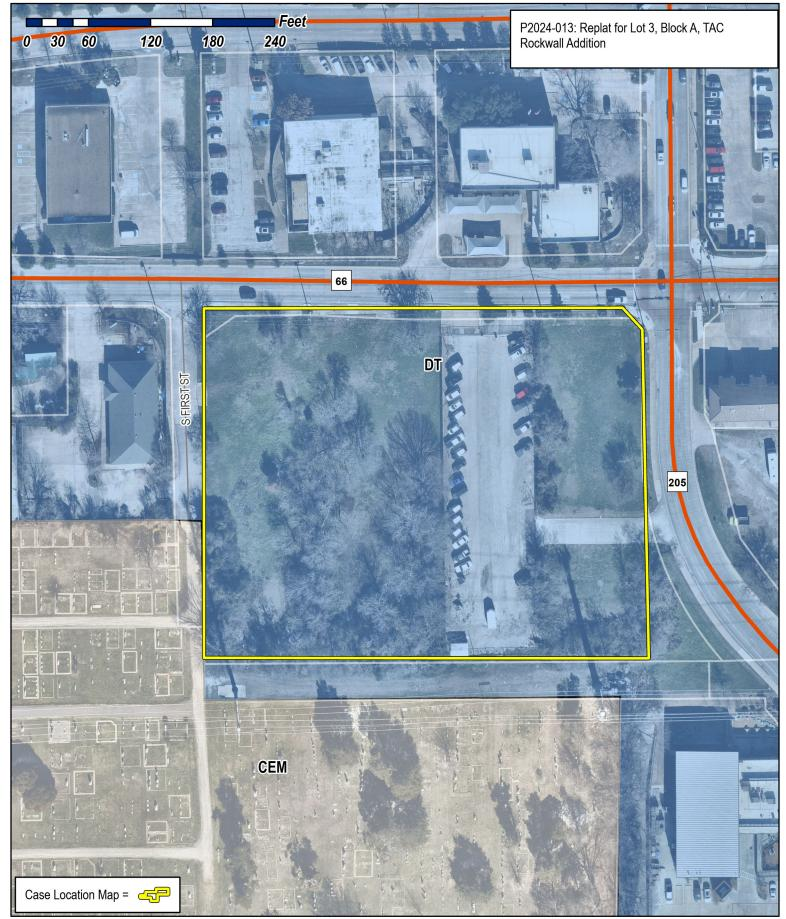
Before me, the undersigned authority, on this day personally appeared Tony Austin, President, known to me to be the person whose name is subscribed to the foregoing instrument, and acknowledged to me that he executed the same for the purpose and consideration therein stated.

Given upon my hand and seal of office this _____ day of _____, 2024

Notary Public in and for the State of Texas



| | DEVELOPMENT APPLICA City of Rockwall Planning and Zoning Department 385 S. Goliad Street Rockwall, Texas 75087 | | PLA NOT CITY SIGN DIRE CITY | IFF USE ONLY NNING & ZONING CA E: THE APPLICATIOI UNTIL THE PLANNII VED BELOW. CTOR OF PLANNING COR OF PLANNING | N IS NOT CONSI NG DIRECTOR A | AND CITY ENGI | | |
|---|--|--|--|---|---|-----------------------------------|-------------------------------|--|
| PLEASE CHECK THE | APPROPRIATE BOX BELOW TO INDICATE THE TYPE C | OF DEVELOPMEN | IT RE | QUEST [SELECT C | ONLY ONE BO | X]: | | |
| PLATTING APPLICATION FEES: □ MASTER PLAT (\$100.00 + \$15.00 ACRE) 1 □ PRELIMINARY PLAT (\$200.00 + \$15.00 ACRE) 1 □ FINAL PLAT (\$300.00 + \$20.00 ACRE) 1 □ FINAL PLAT (\$300.00 + \$20.00 ACRE) 1 □ AMENDING OR MINOR PLAT (\$150.00) □ PLAT REINSTATEMENT REQUEST (\$100.00) SITE PLAN (\$250.00 + \$20.00 ACRE) 1 | | | ZONING APPLICATION FEES: ZONING CHANGE (\$200.00 + \$15.00 ACRE) 1 SPECIFIC USE PERMIT (\$200.00 + \$15.00 ACRE) 1 PD DEVELOPMENT PLANS (\$200.00 + \$15.00 ACRE) 1 OTHER APPLICATION FEES: TREE REMOVAL (\$75.00) VARIANCE REQUEST/SPECIAL EXCEPTIONS (\$100.00) 2 NOTES: 'N DETERMINING THE FEE, PLEASE USE THE EXACT ACREAGE WHEN MULTIPLYING BY THE PER ACRE AMOUNT. FOR REQUESTS ON LESS THAN ONE ACRE, ROUND UP TO ONE (1) ACRE. 2: A \$1,000.00 | | | | | |
| | E PLAN/ELEVATIONS/LANDSCAPING PLAN (\$100.00) | INVOLVES CO | ÖNSTRI | JCTION WITHOUT OR N | DT IN COMPLIANC | E TO AN APPROV | ED BUILDING | |
| | | | | | | | | |
| PROPERTY INFO | ORMATION [PLEASE PRINT] | | | | | | | |
| ADDRES | S 201 W. WASHINGTON STREET, ROCKV | VALL, TX 7508 | 37 | | | | | |
| SUBDIVISIO | N TAC ROCKWALL ADDITION | | | LOT | 2 | BLOCK | A | |
| GENERAL LOCATIO | SW INTERSECTION OF WASHINGTON | STREET AND | ALA | MOROAD | | | | |
| ZONING SITE P | LAN AND PLATTING INFORMATION [PLEAS | | | | | | | |
| CURRENT ZONING | | | USE | VACANT/ P | OLICE PAR | | | |
| | | | | | | | | |
| PROPOSED ZONING | NA | PROPOSED | OSE | UNDAIN RESI | DENIAL | | | |
| ACREAGE 3.35 LOTS [CURRENT] 1 LOTS [PROPOSED] 1 | | | | | | | | |
| REGARD TO ITS | <u>D PLATS:</u> BY CHECKING THIS BOX YOU ACKNOWLEDGE T. APPROVAL PROCESS, AND FAILURE TO ADDRESS ANY OF DENIAL OF YOUR CASE. | 'HAT DUE TO THE STAFF'S COMMEN | PASS ITS BY | AGE OF <u>HB3167</u> TH (THE DATE PROVID | IE CITY NO LO IED ON THE DE | NGER HAS FLE VELOPMENT C/ | XIBILITY WITH ALENDAR WILL | |
| OWNER/APPLIC | ANT/AGENT INFORMATION [PLEASE PRINT/CH | ECK THE PRIMAR | YCON | ITACT/ORIGINAL SIC | SNATURES ARE | REQUIRED | | |
| | ROCKWALL DOWNTOWN LOFTS, LTD. | | ANT | KFM ENGINE | ERING & D | ESIGN | | |
| CONTACT PERSON | TONY S. AUSTIN | CONTACT PERS | SON | JOSH MILLSA | P | | | |
| ADDRESS | 1600 N. COLLINS BLVD. SUITE 3000 | ADDR | ESS | 3501 OLYMP | US BLVD. | | | |
| | | | | | | | | |
| CITY, STATE & ZIP | RICHARDSON, TX 75080 | CITY, STATE & | ZIP | DALLAS, TX 7 | 5019 | | | |
| PHONE | 214-507-9055 | PHO | ONE | 469-899-0530 | 5 | | | |
| E-MAIL | tsaustin@tac-inc.net | E-N | 1AIL | jmillsap@kfm | n-llc.com | | | |
| NOTARY VERIFICATION [REQUIRED] BEFORE ME, THE UNDERSIGNED AUTHORITY, ON THIS DAY PERSONALLY APPEARED | | | | | | | | |
| \$APRIL INFORMATION CONTAINE | I AM THE OWNER FOR THE PURPOSE OF THIS APPLICATION; AU TO COVER THE COST OF THIS APPLICATION, HA 2024. BY SIGNING THIS APPLICATION, I AGRE D WITHIN THIS APPLICATION TO THE PUBLIC. THE CITY IS TION WITH THIS APPLICATION, IF SUCH REPRODUCTION IS ASSO | AS BEEN PAID TO TH EE THAT THE CITY ALSO AUTHORIZE | ie cit of RC D ANI | Y OF ROCKWALL ON T OCKWALL (I.E. "CITY") O PERMITTED TO RE | THIS THE IS AUTHORIZED EPRODUCE ANY | 19 AND PERMITTE COPYRIGHTED | DAY OF D TO PROVIDE | |
| GIVEN UNDER MY HAND | AND SEAL OF OFFICE ON THIS THE AND AND OF MAR | IV | 20_2 | 4 1= | | | | |
| | OWNER'S SIGNATURE | | | 110 | YA / | ATHRYN D. I ary Public, Sta | | |
| NOTARY PUBLIC IN AND | FOR THE STATE OF TEXAS Latry | dylia | h | MY | | nm. Expires (Notary ID 6: | 06-02-2028 | |






City of Rockwall Planning & Zoning Department 385 S. Goliad Street Rockwall, Texas 75087 (P): (972) 771-7745 (W): www.rockwall.com

The City of Rockwall GIS maps are continually under development and therefore subject to change without notice. While we endeavor to provide timely and accurate information, we make no guarantees. The City of Rockwall makes no warranty, express or implied, including warranties of merchantability and fitness for a particular purpose. Use of the information is the sole responsibility of the user.





STATE OF TEXAS COUNTY OF ROCKWALL

BEING a 3.35 acre tract of land situated in the B.F. BOYDSTUN SURVEY, ABSTRACT NO. 14 in the City of Rockwall, Rockwall County, Texas and being all of TAC ROCKWALL ADDITION, LOT 1, BLOCK A as recorded in Clerk File #20210000027157, Official Public Records, Rockwall County, Texas, and being more particularly described as follows:

BEGINNING at an iron rod with cap found for the southerly corner of a corner cut-off line at the intersection of the east line of said FIRST STREET (apparent 30 ' in width) with the south line of WASHINGTON STREET (apparent 50' in width);

THENCE with the south line of said Washington Street with said corner cut-off line, NORTH 54°55'29" EAST a distance of 38.45 feet to an iron rod with cap found for corner;

THENCE with the south line of said Washington Street, NORTH 89°01'44" EAST a distance of 67.71 feet to a TxDot Monument found for corner;

THENCE continuing with the south line of said Washington Street, SOUTH 89°25'19" EAST a distance of 315.20 feet to a 5/8 inch iron rod found for corner for the northerly corner of a corner cut-off line located at the intersection of the west line of State Highway 205 (ALAMO ROAD)(variable width);

THENCE with the west line of State Highway 205 (ALAMO ROAD), SOUTH 45°11'50" EAST a distance of 15.56 feet to a 1/2 inch iron rod with cap stamped Owens found for corner;

THENCE continuing with the west line of said State Highway 205 (ALAMO ROAD), SOUTH 00°01'53" EAST a distance of 120.15 feet to a 1/2 inch iron rod with cap stamped Owens found for the beginning of a curve to the left having a radius of 309.74 feet and a chord bearing of South 21°22'25" East;

THENCE continuing with the west line of said State Highway 205 (ALAMO ROAD) with said curve to the left through a central angle of 39°56'02" for an arc length of 215.88 feet to a 1/2 inch iron rod with cap stamped Owens found for the southeast corner of the herein described tract of land;

THENCE departing the west line of said State Highway 205 (ALAMO ROAD), SOUTH 89°23'01" WEST a distance of 500.74 feet to a Bois-d-arc fence post found for the southwest corner of herein described tract of land and being located in the east line of said FIRST STREET;

THENCE with the east line of said FIRST STREET, NORTH 00°20'14" WEST a distance of 313.44 feet to the POINT OF BEGINNING;

CONTAINING within these metes and bounds 3.35 acres or 145,947 square feet of land more or less.

SURVEYOR'S CERTIFICATE

NOW, THEREFORE KNOW ALL MEN BY THESE PRESENTS:

THAT I, Donald S. Holder, do hereby certify that I prepared this plat from an actual and accurate survey of the land, and that the corner monuments shown thereon were properly placed under my personal supervision. "Preliminary, this document shall not be recorded for any purpose and shall not be used or viewed or relied upon as a final survey document."

Donald S. Holder Registered Professional Land Surveyor No. 5266 sholder@eyncon.com Eyncon Engineering & Surveying PO Box 1025 Greenville, Texas 75403

NOW, THEREFORE, KNOW ALL MEN BY THESE PRESENTS: STATE OF TEXAS COUNTY OF ROCKWALL

We, ROCKWALL DOWNTOWN LOFTS, LTD., the undersigned owner of the land shown on this plat, and designated herein as the TAC ROCKWALL ADDITION subdivision to the City of Rockwall, Texas, and whose name is subscribed hereto, hereby dedicate to the use of the public forever all streets, alleys, parks, water courses, drains, easements and public places thereon shown on the purpose and consideration therein expressed. We further certify that all other parties who have a mortgage or lien interest in the TAC ROCKWALL ADDITION subdivision have been notified and signed this plat. We understand and do hereby reserve the easement strips shown on this plat for the purposes stated and for the mutual use and accommodation of all utilities desiring to use or using same. We also understand the following:

1. No buildings shall be constructed or placed upon, over, or across the utility easements as described herein

2. Any public utility shall have the right to remove and keep removed all or part of any buildings, fences, trees, shrubs, or other growths or improvements which in any way endanger or interfere with construction, maintenance or efficiency of their respective system on any of these easement strips; and any public utility shall at all times have the right of ingress or egress to, from and upon the said easement strips for purpose of construction, reconstruction, inspecting, patrolling, maintaining, and either adding to or removing all or part of their respective system without the necessity of, at any time, procuring the permission of anyone.

3. The City of Rockwall will not be responsible for any claims of any nature resulting from or occasioned by the establishment of grade of streets in the subdivision

4. The developer and subdivision engineer shall bear total responsibility for storm drain improvements.

5. The developer shall be responsible for the necessary facilities to provide drainage patterns and drainage controls such that properties within the drainage area are not adversely affected by storm drainage from the development

6. No house dwelling unit, or other structure shall be constructed on any lot in this addition by the owner or any other person until the developer and/or owner has complied with all requirements of the Subdivision Regulations of the City of Rockwall regarding improvements with respect to the entire block on the street or streets on which property abuts, including the actual installation of streets with the required base and paving, curb and gutter, water and sewer, drainage structures, storm structures, storm sewers, and alleys, all according to the specifications of the City of Rockwall;

7. Property owner is responsible for maintenance, repair, and replacement of all detention/drainage facilities in easements:

8. Abandonment and Conveyance: Notwithstanding anything to the contrary contained herein: (i) the purpose of this plat is to be filed in connection with the conveyance of all of the property shown hereon to Rockwall Downtown Lofts, Ltd., a Texas limited partnership, (ii) all parties hereto agree to execute and deliver all such further documents and instruments necessary to effectuate such conveyance and abandonment any existing right of way to Rockwall Downtown Lofts, Ltd., a Texas limited partnership.

Until an escrow deposit, sufficient to pay for the cost of such improvements, as determined by the city's engineer and/or city administrator, computed on a private commercial rate basis, has been made with the city secretary, accompanied by an agreement signed by the developer and/or owner, authorizing the city to make such improvements at prevailing private commercial rates, or have the same made by a contractor and pay for the same out of the escrow deposit, should the developer and/or owner fail or refuse to install the required improvements within the time stated in such written agreement, but in no case shall the City be obligated to make such improvements itself. Such deposit may be used by the owner and/or developer as progress payments as the work progresses in making such improvements by making certified requisitions to the city secretary, supported by evidence of work done; or

Until the developer and/or owner files a corporate surety bond with the city secretary in a sum equal to the cost of such improvements for the designated area, guaranteeing the installation thereof within the time stated in the bond, which time shall be fixed by the city council of the City of Rockwall.

We further acknowledge that the dedications and/or exaction's made herein are proportional to the impact of the Subdivision upon the public services required in order that the development will comport with the present and future growth needs of the City; We, my (our) successors and assigns hereby waive any claim, damage, or cause of action that We may have as a result of the dedication of exactions made

RECOMMENDED FOR FINAL APPROVAL

Planning and Zoning Commission Date APPROVED

Mayor, City of Rockwall

ROCKWALL DOWNTOWN LOFTS, LTD., a Texas limited partnership

By: ROCKWALL DOWNTOWN LOFTS GP, LP, a Texas limited partnership, General Partner

By: TONY AUSTIN COMPANY, INC., Managing General Partner


By: Tony S. Austin, President

STATE OF TEXAS COUNTY OF ROCKWALL

Before me, the undersigned authority, on this day personally appeared Tony Austin, President, known to me to be the person whose name is subscribed to the foregoing instrument, and acknowledged to me that he executed the same for the purpose and consideration therein stated.

Given upon my hand and seal of office this _____ day of _____, 2024

Notary Public in and for the State of Texas





CITY OF ROCKWALL CITY COUNCIL CASE MEMO

PLANNING AND ZONING DEPARTMENT 385 S. GOLIAD STREET • ROCKWALL, TX 75087

PHONE: (972) 771-7745 • EMAIL: PLANNING@ROCKWALL.COM

| TO: | Mayor and City Council |
|--------------|---|
| DATE: | May 6, 2024 |
| APPLICANT: | Josh Millsap; KFM Engineering & Design |
| CASE NUMBER: | P2024-013; Replat for Lot 3, Block A, TAC Rockwall Addition |

SUMMARY

Consider a request by Josh Milsap of KFM Engineering & Design on behalf of Tony Austin of Rockwall Downtown Lofts, LTD for the approval of a <u>Replat</u> for Lot 3, Block A, TAC Rockwall Addition being a 3.35-acre parcel of land identified as Lot 2, Block A, TAC Rockwall Addition, City of Rockwall, Rockwall County, Texas, zoned Downtown (DT) District, situated within the SH-66 Overlay (SH-66 OV) District, located at the southwest corner of the intersection of S. Goliad Street [*SH-205*] and SH-66, and take any action necessary.

PLAT INFORMATION

- ☑ The applicant is requesting the approval of a replat for a 3.35-acre parcel of land (*i.e. Lot 2, Block A, TAC Rockwall Addition*) in order to replat it into a single lot (*i.e. Lot 3, Block A, TAC Rockwall Addition*) for the purpose of dedicating additional right-of-way (ROW) in order to facilitate the construction of a 263-unit Urban Residential Building (*i.e. Multi-Family Apartment*).
- The majority of the subject property (*i.e. Lots 1, 2, 3, 4, 5, 6, 7, & 8, Block P and Lots 1 & 2, Block AB, Rockwall OT Addition*) is a part of the *Plan of Rockwall -- also known as the Rockwall OT Addition or Rockwall Original Town Addition --,* which was recorded on September 27, 1861. The remainder the of the subject property (*i.e. Lots 4 & 5, Block A and Lots 4 & 5, Block B, Lowe & Allen Addition*) was incorporated with the *Lowe & Allen Subdivision* prior to 1911 based on the May 16, 1911 Sanborn Maps. As of the January 3, 1972, the Historic Zoning Maps show the subject property being zoned General Retail (GR) District. This designation remained until the subject property was rezoned to Downtown (DT) District on September 4, 2007 by *Ordinance No. 07-34 (which is also known as the Downtown Regulating Plan*). On June 18, 2021, the applicant submitted a site plan (*i.e. Case No. SP2021-020*) for the subject property proposing a four (4) story, 263-unit apartment complex (*i.e. Rockwall Downtown Lofts*) and a conveyance plat (*i.e. Case No. P2021-035*) combining (13) lots (*i.e. Lots 1, 2, 3, 4, 5, 6, 7, & 8, Block P, Lots 1 & 2, Block AB, Rockwall OT Addition, and Lots 4 & 5, Block A and Lots 4 & 5, Block B, Lowe & Allen Addition*) and conveying the subject property. The conveyance plat was approved by the City Council on July 6, 2021, and the site plan was approved by the Planning and Zoning Commission on July 27, 2021. On July 5, 2022, the City Council approved a replat (*Case No. P2022-033*) that establish easements on the subject property.
- ☑ The surveyor has completed the majority of the technical revisions requested by staff, and this plat -- conforming to the requirements for plats as stipulated by the Chapter 38, Subdivisions, of the Municipal Code of Ordinances -- is recommended for conditional approval pending the completion of final technical modifications and submittal requirements.
- Conditional approval of this plat by the City Council shall constitute approval subject to the conditions stipulated in the *Conditions of Approval* section below.
- ☑ With the exception of the items listed in the *Conditions of Approval* section of this case memo, this plat is in substantial compliance with the requirements of Chapter 38, *Subdivisions*, of the Municipal Code of Ordinances.

CONDITIONS OF APPROVAL


If the City Council chooses to approve the <u>Replat</u> for Lot 3, Block A, TAC Rockwall Addition, staff would propose the following conditions of approval:

- (1) All technical comments from the Engineering, Planning and Fire Departments shall be addressed prior to the filing of this plat; and,
- (2) Any construction resulting from the approval of this plat shall conform to the requirements set forth by the Unified Development Code (UDC), the International Building Code (IBC), the Rockwall Municipal Code of Ordinances, city adopted engineering and fire codes and with all other applicable regulatory requirements administered and/or enforced by the state and federal government.

PLANNING AND ZONING COMMISSION

On April 30, 2024, the Planning and Zoning Commission approved a motion to recommend approval of the replat by a vote of 5-0, with Commissioners Conway and Llewellyn absent.

| | DEVELOPMENT APPLICA City of Rockwall Planning and Zoning Department 385 S. Goliad Street Rockwall, Texas 75087 | | PLA NOT CITY SIGN DIRE CITY | IFF USE ONLY NNING & ZONING CA E: THE APPLICATIOI UNTIL THE PLANNII VED BELOW. CTOR OF PLANNING COR OF PLANNING | N IS NOT CONSI NG DIRECTOR A | AND CITY ENGI | | |
|---|--|--|--|---|---|-----------------------------------|-------------------------------|--|
| PLEASE CHECK THE | APPROPRIATE BOX BELOW TO INDICATE THE TYPE C | OF DEVELOPMEN | IT RE | QUEST [SELECT C | ONLY ONE BO | X]: | | |
| PLATTING APPLICATION FEES: □ MASTER PLAT (\$100.00 + \$15.00 ACRE) 1 □ PRELIMINARY PLAT (\$200.00 + \$15.00 ACRE) 1 □ FINAL PLAT (\$300.00 + \$20.00 ACRE) 1 □ FINAL PLAT (\$300.00 + \$20.00 ACRE) 1 □ AMENDING OR MINOR PLAT (\$150.00) □ PLAT REINSTATEMENT REQUEST (\$100.00) SITE PLAN (\$250.00 + \$20.00 ACRE) 1 | | | ZONING APPLICATION FEES: ZONING CHANGE (\$200.00 + \$15.00 ACRE) 1 SPECIFIC USE PERMIT (\$200.00 + \$15.00 ACRE) 1 PD DEVELOPMENT PLANS (\$200.00 + \$15.00 ACRE) 1 OTHER APPLICATION FEES: TREE REMOVAL (\$75.00) VARIANCE REQUEST/SPECIAL EXCEPTIONS (\$100.00) 2 NOTES: 'N DETERMINING THE FEE, PLEASE USE THE EXACT ACREAGE WHEN MULTIPLYING BY THE PER ACRE AMOUNT. FOR REQUESTS ON LESS THAN ONE ACRE, ROUND UP TO ONE (1) ACRE. 2: A \$1,000.00 | | | | | |
| | E PLAN/ELEVATIONS/LANDSCAPING PLAN (\$100.00) | INVOLVES CO | ÖNSTRI | JCTION WITHOUT OR N | DT IN COMPLIANC | E TO AN APPROV | ED BUILDING | |
| | | | | | | | | |
| PROPERTY INFO | ORMATION [PLEASE PRINT] | | | | | | | |
| ADDRES | S 201 W. WASHINGTON STREET, ROCKV | VALL, TX 7508 | 37 | | | | | |
| SUBDIVISIO | N TAC ROCKWALL ADDITION | | | LOT | 2 | BLOCK | A | |
| GENERAL LOCATIO | SW INTERSECTION OF WASHINGTON | STREET AND | ALA | MOROAD | | | | |
| ZONING SITE P | LAN AND PLATTING INFORMATION [PLEAS | | | | | | | |
| CURRENT ZONING | | | USE | VACANT/ P | OLICE PAR | | | |
| | | | | | | | | |
| PROPOSED ZONING | NA | PROPOSED | OSE | UNDAIN RESI | DENIAL | | | |
| ACREAGE 3.35 LOTS [CURRENT] 1 LOTS [PROPOSED] 1 | | | | | | | | |
| REGARD TO ITS | <u>D PLATS:</u> BY CHECKING THIS BOX YOU ACKNOWLEDGE T. APPROVAL PROCESS, AND FAILURE TO ADDRESS ANY OF DENIAL OF YOUR CASE. | 'HAT DUE TO THE STAFF'S COMMEN | PASS ITS BY | AGE OF <u>HB3167</u> TH (THE DATE PROVID | IE CITY NO LO IED ON THE DE | NGER HAS FLE VELOPMENT C/ | XIBILITY WITH ALENDAR WILL | |
| OWNER/APPLIC | ANT/AGENT INFORMATION [PLEASE PRINT/CH | ECK THE PRIMAR | YCON | ITACT/ORIGINAL SIC | SNATURES ARE | REQUIRED | | |
| | ROCKWALL DOWNTOWN LOFTS, LTD. | | ANT | KFM ENGINE | ERING & D | ESIGN | | |
| CONTACT PERSON | TONY S. AUSTIN | CONTACT PERS | SON | JOSH MILLSA | P | | | |
| ADDRESS | 1600 N. COLLINS BLVD. SUITE 3000 | ADDR | ESS | 3501 OLYMP | US BLVD. | | | |
| | | | | | | | | |
| CITY, STATE & ZIP | RICHARDSON, TX 75080 | CITY, STATE & | ZIP | DALLAS, TX 7 | 5019 | | | |
| PHONE | 214-507-9055 | PHO | ONE | 469-899-0530 | 5 | | | |
| E-MAIL | tsaustin@tac-inc.net | E-N | 1AIL | jmillsap@kfm | n-llc.com | | | |
| NOTARY VERIFICATION [REQUIRED] BEFORE ME, THE UNDERSIGNED AUTHORITY, ON THIS DAY PERSONALLY APPEARED | | | | | | | | |
| \$APRIL INFORMATION CONTAINE | I AM THE OWNER FOR THE PURPOSE OF THIS APPLICATION; AU TO COVER THE COST OF THIS APPLICATION, HA 2024. BY SIGNING THIS APPLICATION, I AGRE D WITHIN THIS APPLICATION TO THE PUBLIC. THE CITY IS TION WITH THIS APPLICATION, IF SUCH REPRODUCTION IS ASSO | AS BEEN PAID TO TH EE THAT THE CITY ALSO AUTHORIZE | ie cit of RC D ANI | Y OF ROCKWALL ON T OCKWALL (I.E. "CITY") O PERMITTED TO RE | THIS THE IS AUTHORIZED EPRODUCE ANY | 19 AND PERMITTE COPYRIGHTED | DAY OF D TO PROVIDE | |
| GIVEN UNDER MY HAND | AND SEAL OF OFFICE ON THIS THE AND AND OF MAR | IV | 20_2 | 4 1= | | | | |
| | OWNER'S SIGNATURE | | | 110 | YA / | ATHRYN D. I ary Public, Sta | | |
| NOTARY PUBLIC IN AND | FOR THE STATE OF TEXAS Latry | dylia | h | MY | | nm. Expires (Notary ID 6: | 06-02-2028 | |






City of Rockwall Planning & Zoning Department 385 S. Goliad Street Rockwall, Texas 75087 (P): (972) 771-7745 (W): www.rockwall.com

The City of Rockwall GIS maps are continually under development and therefore subject to change without notice. While we endeavor to provide timely and accurate information, we make no guarantees. The City of Rockwall makes no warranty, express or implied, including warranties of merchantability and fitness for a particular purpose. Use of the information is the sole responsibility of the user.





STATE OF TEXAS COUNTY OF ROCKWALL

BEING a 3.35 acre tract of land situated in the B.F. BOYDSTUN SURVEY, ABSTRACT NO. 14 in the City of Rockwall, Rockwall County, Texas and being all of TAC ROCKWALL ADDITION, LOT 1, BLOCK A as recorded in Clerk File #20210000027157, Official Public Records, Rockwall County, Texas, and being more particularly described as follows:

BEGINNING at an iron rod with cap found for the southerly corner of a corner cut-off line at the intersection of the east line of said FIRST STREET (apparent 30 ' in width) with the south line of WASHINGTON STREET (apparent 50' in width);

THENCE with the south line of said Washington Street with said corner cut-off line, NORTH 54°55'29" EAST a distance of 38.45 feet to an iron rod with cap found for corner;

THENCE with the south line of said Washington Street, NORTH 89°01'44" EAST a distance of 67.71 feet to a TxDot Monument found for corner;

THENCE continuing with the south line of said Washington Street, SOUTH 89°25'19" EAST a distance of 315.20 feet to a 5/8 inch iron rod found for corner for the northerly corner of a corner cut-off line located at the intersection of the west line of State Highway 205 (ALAMO ROAD)(variable width);

THENCE with the west line of State Highway 205 (ALAMO ROAD), SOUTH 45°11'50" EAST a distance of 15.56 feet to a 1/2 inch iron rod with cap stamped Owens found for corner;

THENCE continuing with the west line of said State Highway 205 (ALAMO ROAD), SOUTH 00°01'53" EAST a distance of 120.15 feet to a 1/2 inch iron rod with cap stamped Owens found for the beginning of a curve to the left having a radius of 309.74 feet and a chord bearing of South 21°22'25" East;

THENCE continuing with the west line of said State Highway 205 (ALAMO ROAD) with said curve to the left through a central angle of 39°56'02" for an arc length of 215.88 feet to a 1/2 inch iron rod with cap stamped Owens found for the southeast corner of the herein described tract of land;

THENCE departing the west line of said State Highway 205 (ALAMO ROAD), SOUTH 89°23'01" WEST a distance of 500.74 feet to a Bois-d-arc fence post found for the southwest corner of herein described tract of land and being located in the east line of said FIRST STREET;

THENCE with the east line of said FIRST STREET, NORTH 00°20'14" WEST a distance of 313.44 feet to the POINT OF BEGINNING;

CONTAINING within these metes and bounds 3.35 acres or 145,947 square feet of land more or less.

SURVEYOR'S CERTIFICATE

NOW, THEREFORE KNOW ALL MEN BY THESE PRESENTS:

THAT I, Donald S. Holder, do hereby certify that I prepared this plat from an actual and accurate survey of the land, and that the corner monuments shown thereon were properly placed under my personal supervision. "Preliminary, this document shall not be recorded for any purpose and shall not be used or viewed or relied upon as a final survey document."

Donald S. Holder Registered Professional Land Surveyor No. 5266 sholder@eyncon.com Eyncon Engineering & Surveying PO Box 1025 Greenville, Texas 75403

NOW, THEREFORE, KNOW ALL MEN BY THESE PRESENTS: STATE OF TEXAS COUNTY OF ROCKWALL

We, ROCKWALL DOWNTOWN LOFTS, LTD., the undersigned owner of the land shown on this plat, and designated herein as the TAC ROCKWALL ADDITION subdivision to the City of Rockwall, Texas, and whose name is subscribed hereto, hereby dedicate to the use of the public forever all streets, alleys, parks, water courses, drains, easements and public places thereon shown on the purpose and consideration therein expressed. We further certify that all other parties who have a mortgage or lien interest in the TAC ROCKWALL ADDITION subdivision have been notified and signed this plat. We understand and do hereby reserve the easement strips shown on this plat for the purposes stated and for the mutual use and accommodation of all utilities desiring to use or using same. We also understand the following:

1. No buildings shall be constructed or placed upon, over, or across the utility easements as described herein

2. Any public utility shall have the right to remove and keep removed all or part of any buildings, fences, trees, shrubs, or other growths or improvements which in any way endanger or interfere with construction, maintenance or efficiency of their respective system on any of these easement strips; and any public utility shall at all times have the right of ingress or egress to, from and upon the said easement strips for purpose of construction, reconstruction, inspecting, patrolling, maintaining, and either adding to or removing all or part of their respective system without the necessity of, at any time, procuring the permission of anyone.

3. The City of Rockwall will not be responsible for any claims of any nature resulting from or occasioned by the establishment of grade of streets in the subdivision

4. The developer and subdivision engineer shall bear total responsibility for storm drain improvements.

5. The developer shall be responsible for the necessary facilities to provide drainage patterns and drainage controls such that properties within the drainage area are not adversely affected by storm drainage from the development

6. No house dwelling unit, or other structure shall be constructed on any lot in this addition by the owner or any other person until the developer and/or owner has complied with all requirements of the Subdivision Regulations of the City of Rockwall regarding improvements with respect to the entire block on the street or streets on which property abuts, including the actual installation of streets with the required base and paving, curb and gutter, water and sewer, drainage structures, storm structures, storm sewers, and alleys, all according to the specifications of the City of Rockwall;

7. Property owner is responsible for maintenance, repair, and replacement of all detention/drainage facilities in easements:

8. Abandonment and Conveyance: Notwithstanding anything to the contrary contained herein: (i) the purpose of this plat is to be filed in connection with the conveyance of all of the property shown hereon to Rockwall Downtown Lofts, Ltd., a Texas limited partnership, (ii) all parties hereto agree to execute and deliver all such further documents and instruments necessary to effectuate such conveyance and abandonment any existing right of way to Rockwall Downtown Lofts, Ltd., a Texas limited partnership.

Until an escrow deposit, sufficient to pay for the cost of such improvements, as determined by the city's engineer and/or city administrator, computed on a private commercial rate basis, has been made with the city secretary, accompanied by an agreement signed by the developer and/or owner, authorizing the city to make such improvements at prevailing private commercial rates, or have the same made by a contractor and pay for the same out of the escrow deposit, should the developer and/or owner fail or refuse to install the required improvements within the time stated in such written agreement, but in no case shall the City be obligated to make such improvements itself. Such deposit may be used by the owner and/or developer as progress payments as the work progresses in making such improvements by making certified requisitions to the city secretary, supported by evidence of work done; or

Until the developer and/or owner files a corporate surety bond with the city secretary in a sum equal to the cost of such improvements for the designated area, guaranteeing the installation thereof within the time stated in the bond, which time shall be fixed by the city council of the City of Rockwall.

We further acknowledge that the dedications and/or exaction's made herein are proportional to the impact of the Subdivision upon the public services required in order that the development will comport with the present and future growth needs of the City; We, my (our) successors and assigns hereby waive any claim, damage, or cause of action that We may have as a result of the dedication of exactions made

RECOMMENDED FOR FINAL APPROVAL

Planning and Zoning Commission Date APPROVED

Mayor, City of Rockwall

ROCKWALL DOWNTOWN LOFTS, LTD., a Texas limited partnership

By: ROCKWALL DOWNTOWN LOFTS GP, LP, a Texas limited partnership, General Partner

By: TONY AUSTIN COMPANY, INC., Managing General Partner


By: Tony S. Austin, President

STATE OF TEXAS COUNTY OF ROCKWALL

Before me, the undersigned authority, on this day personally appeared Tony Austin, President, known to me to be the person whose name is subscribed to the foregoing instrument, and acknowledged to me that he executed the same for the purpose and consideration therein stated.

Given upon my hand and seal of office this _____ day of _____, 2024

Notary Public in and for the State of Texas





CITY OF ROCKWALL CITY COUNCIL CASE MEMO

PLANNING AND ZONING DEPARTMENT 385 S. GOLIAD STREET • ROCKWALL, TX 75087

PHONE: (972) 771-7745 • EMAIL: PLANNING@ROCKWALL.COM

| TO: | Mayor and City Council |
|--------------|---|
| DATE: | May 6, 2024 |
| APPLICANT: | Josh Millsap; KFM Engineering & Design |
| CASE NUMBER: | P2024-013; Replat for Lot 3, Block A, TAC Rockwall Addition |

SUMMARY

Consider a request by Josh Milsap of KFM Engineering & Design on behalf of Tony Austin of Rockwall Downtown Lofts, LTD for the approval of a <u>Replat</u> for Lot 3, Block A, TAC Rockwall Addition being a 3.35-acre parcel of land identified as Lot 2, Block A, TAC Rockwall Addition, City of Rockwall, Rockwall County, Texas, zoned Downtown (DT) District, situated within the SH-66 Overlay (SH-66 OV) District, located at the southwest corner of the intersection of S. Goliad Street [*SH-205*] and SH-66, and take any action necessary.

PLAT INFORMATION

- ☑ The applicant is requesting the approval of a replat for a 3.35-acre parcel of land (*i.e. Lot 2, Block A, TAC Rockwall Addition*) in order to replat it into a single lot (*i.e. Lot 3, Block A, TAC Rockwall Addition*) for the purpose of dedicating additional right-of-way (ROW) in order to facilitate the construction of a 263-unit Urban Residential Building (*i.e. Multi-Family Apartment*).
- The majority of the subject property (*i.e. Lots 1, 2, 3, 4, 5, 6, 7, & 8, Block P and Lots 1 & 2, Block AB, Rockwall OT Addition*) is a part of the *Plan of Rockwall -- also known as the Rockwall OT Addition or Rockwall Original Town Addition --,* which was recorded on September 27, 1861. The remainder the of the subject property (*i.e. Lots 4 & 5, Block A and Lots 4 & 5, Block B, Lowe & Allen Addition*) was incorporated with the *Lowe & Allen Subdivision* prior to 1911 based on the May 16, 1911 Sanborn Maps. As of the January 3, 1972, the Historic Zoning Maps show the subject property being zoned General Retail (GR) District. This designation remained until the subject property was rezoned to Downtown (DT) District on September 4, 2007 by *Ordinance No. 07-34 (which is also known as the Downtown Regulating Plan*). On June 18, 2021, the applicant submitted a site plan (*i.e. Case No. SP2021-020*) for the subject property proposing a four (4) story, 263-unit apartment complex (*i.e. Rockwall Downtown Lofts*) and a conveyance plat (*i.e. Case No. P2021-035*) combining (13) lots (*i.e. Lots 1, 2, 3, 4, 5, 6, 7, & 8, Block P, Lots 1 & 2, Block AB, Rockwall OT Addition, and Lots 4 & 5, Block A and Lots 4 & 5, Block B, Lowe & Allen Addition*) and conveying the subject property. The conveyance plat was approved by the City Council on July 6, 2021, and the site plan was approved by the Planning and Zoning Commission on July 27, 2021. On July 5, 2022, the City Council approved a replat (*Case No. P2022-033*) that establish easements on the subject property.
- ☑ The surveyor has completed the majority of the technical revisions requested by staff, and this plat -- conforming to the requirements for plats as stipulated by the Chapter 38, Subdivisions, of the Municipal Code of Ordinances -- is recommended for conditional approval pending the completion of final technical modifications and submittal requirements.
- Conditional approval of this plat by the City Council shall constitute approval subject to the conditions stipulated in the *Conditions of Approval* section below.
- ☑ With the exception of the items listed in the *Conditions of Approval* section of this case memo, this plat is in substantial compliance with the requirements of Chapter 38, *Subdivisions*, of the Municipal Code of Ordinances.

CONDITIONS OF APPROVAL


If the City Council chooses to approve the <u>Replat</u> for Lot 3, Block A, TAC Rockwall Addition, staff would propose the following conditions of approval:

- (1) All technical comments from the Engineering, Planning and Fire Departments shall be addressed prior to the filing of this plat; and,
- (2) Any construction resulting from the approval of this plat shall conform to the requirements set forth by the Unified Development Code (UDC), the International Building Code (IBC), the Rockwall Municipal Code of Ordinances, city adopted engineering and fire codes and with all other applicable regulatory requirements administered and/or enforced by the state and federal government.

PLANNING AND ZONING COMMISSION

On April 30, 2024, the Planning and Zoning Commission approved a motion to recommend approval of the replat by a vote of 5-0, with Commissioners Conway and Llewellyn absent.

| | DEVELOPMENT APPLICA City of Rockwall Planning and Zoning Department 385 S. Goliad Street Rockwall, Texas 75087 | | PLA NOT CITY SIGN DIRE CITY | IFF USE ONLY NNING & ZONING CA E: THE APPLICATIOI UNTIL THE PLANNII VED BELOW. CTOR OF PLANNING COR OF PLANNING | N IS NOT CONSI NG DIRECTOR A | AND CITY ENGI | | |
|---|--|--|--|---|---|-----------------------------------|-------------------------------|--|
| PLEASE CHECK THE | APPROPRIATE BOX BELOW TO INDICATE THE TYPE C | OF DEVELOPMEN | IT RE | QUEST [SELECT C | ONLY ONE BO | X]: | | |
| PLATTING APPLICATION FEES: □ MASTER PLAT (\$100.00 + \$15.00 ACRE) 1 □ PRELIMINARY PLAT (\$200.00 + \$15.00 ACRE) 1 □ FINAL PLAT (\$300.00 + \$20.00 ACRE) 1 □ FINAL PLAT (\$300.00 + \$20.00 ACRE) 1 □ AMENDING OR MINOR PLAT (\$150.00) □ PLAT REINSTATEMENT REQUEST (\$100.00) SITE PLAN (\$250.00 + \$20.00 ACRE) 1 | | | ZONING APPLICATION FEES: ZONING CHANGE (\$200.00 + \$15.00 ACRE) 1 SPECIFIC USE PERMIT (\$200.00 + \$15.00 ACRE) 1 PD DEVELOPMENT PLANS (\$200.00 + \$15.00 ACRE) 1 OTHER APPLICATION FEES: TREE REMOVAL (\$75.00) VARIANCE REQUEST/SPECIAL EXCEPTIONS (\$100.00) 2 NOTES: 'N DETERMINING THE FEE, PLEASE USE THE EXACT ACREAGE WHEN MULTIPLYING BY THE PER ACRE AMOUNT. FOR REQUESTS ON LESS THAN ONE ACRE, ROUND UP TO ONE (1) ACRE. 2: A \$1,000.00 | | | | | |
| | E PLAN/ELEVATIONS/LANDSCAPING PLAN (\$100.00) | INVOLVES CO | ÖNSTRI | JCTION WITHOUT OR N | DT IN COMPLIANC | E TO AN APPROV | ED BUILDING | |
| | | | | | | | | |
| PROPERTY INFO | ORMATION [PLEASE PRINT] | | | | | | | |
| ADDRES | S 201 W. WASHINGTON STREET, ROCKV | VALL, TX 7508 | 37 | | | | | |
| SUBDIVISIO | N TAC ROCKWALL ADDITION | | | LOT | 2 | BLOCK | A | |
| GENERAL LOCATIO | SW INTERSECTION OF WASHINGTON | STREET AND | ALA | MOROAD | | | | |
| ZONING SITE P | LAN AND PLATTING INFORMATION [PLEAS | | | | | | | |
| CURRENT ZONING | | | USE | VACANT/ P | OLICE PAR | | | |
| | | | | | | | | |
| PROPOSED ZONING | NA | PROPOSED | OSE | UNDAIN RESI | DENIAL | | | |
| ACREAGE 3.35 LOTS [CURRENT] 1 LOTS [PROPOSED] 1 | | | | | | | | |
| REGARD TO ITS | <u>D PLATS:</u> BY CHECKING THIS BOX YOU ACKNOWLEDGE T. APPROVAL PROCESS, AND FAILURE TO ADDRESS ANY OF DENIAL OF YOUR CASE. | 'HAT DUE TO THE STAFF'S COMMEN | PASS ITS BY | AGE OF <u>HB3167</u> TH (THE DATE PROVID | IE CITY NO LO IED ON THE DE | NGER HAS FLE VELOPMENT C/ | XIBILITY WITH ALENDAR WILL | |
| OWNER/APPLIC | ANT/AGENT INFORMATION [PLEASE PRINT/CH | ECK THE PRIMAR | YCON | ITACT/ORIGINAL SIC | SNATURES ARE | REQUIRED | | |
| | ROCKWALL DOWNTOWN LOFTS, LTD. | | ANT | KFM ENGINE | ERING & D | ESIGN | | |
| CONTACT PERSON | TONY S. AUSTIN | CONTACT PERS | SON | JOSH MILLSA | P | | | |
| ADDRESS | 1600 N. COLLINS BLVD. SUITE 3000 | ADDR | ESS | 3501 OLYMP | US BLVD. | | | |
| | | | | | | | | |
| CITY, STATE & ZIP | RICHARDSON, TX 75080 | CITY, STATE & | ZIP | DALLAS, TX 7 | 5019 | | | |
| PHONE | 214-507-9055 | PHO | ONE | 469-899-0530 | 5 | | | |
| E-MAIL | tsaustin@tac-inc.net | E-N | 1AIL | jmillsap@kfm | n-llc.com | | | |
| NOTARY VERIFICATION [REQUIRED] BEFORE ME, THE UNDERSIGNED AUTHORITY, ON THIS DAY PERSONALLY APPEARED | | | | | | | | |
| \$APRIL INFORMATION CONTAINE | I AM THE OWNER FOR THE PURPOSE OF THIS APPLICATION; AU TO COVER THE COST OF THIS APPLICATION, HA 2024. BY SIGNING THIS APPLICATION, I AGRE D WITHIN THIS APPLICATION TO THE PUBLIC. THE CITY IS TION WITH THIS APPLICATION, IF SUCH REPRODUCTION IS ASSO | AS BEEN PAID TO TH EE THAT THE CITY ALSO AUTHORIZE | ie cit of RC D ANI | Y OF ROCKWALL ON T OCKWALL (I.E. "CITY") O PERMITTED TO RE | THIS THE IS AUTHORIZED EPRODUCE ANY | 19 AND PERMITTE COPYRIGHTED | DAY OF | |
| GIVEN UNDER MY HAND | AND SEAL OF OFFICE ON THIS THE AND AND OF MAR | IV | 20_2 | 4 1= | | | | |
| | OWNER'S SIGNATURE | | | 110 | YA / | ATHRYN D. I ary Public, Sta | | |
| NOTARY PUBLIC IN AND | FOR THE STATE OF TEXAS Latry | dylia | h | MY | | nm. Expires (Notary ID 6: | 06-02-2028 | |






City of Rockwall Planning & Zoning Department 385 S. Goliad Street Rockwall, Texas 75087 (P): (972) 771-7745 (W): www.rockwall.com

The City of Rockwall GIS maps are continually under development and therefore subject to change without notice. While we endeavor to provide timely and accurate information, we make no guarantees. The City of Rockwall makes no warranty, express or implied, including warranties of merchantability and fitness for a particular purpose. Use of the information is the sole responsibility of the user.





STATE OF TEXAS COUNTY OF ROCKWALL

BEING a 3.35 acre tract of land situated in the B.F. BOYDSTUN SURVEY, ABSTRACT NO. 14 in the City of Rockwall, Rockwall County, Texas and being all of TAC ROCKWALL ADDITION, LOT 1, BLOCK A as recorded in Clerk File #20210000027157, Official Public Records, Rockwall County, Texas, and being more particularly described as follows:

BEGINNING at an iron rod with cap found for the southerly corner of a corner cut-off line at the intersection of the east line of said FIRST STREET (apparent 30 ' in width) with the south line of WASHINGTON STREET (apparent 50' in width);

THENCE with the south line of said Washington Street with said corner cut-off line, NORTH 54°55'29" EAST a distance of 38.45 feet to an iron rod with cap found for corner;

THENCE with the south line of said Washington Street, NORTH 89°01'44" EAST a distance of 67.71 feet to a TxDot Monument found for corner;

THENCE continuing with the south line of said Washington Street, SOUTH 89°25'19" EAST a distance of 315.20 feet to a 5/8 inch iron rod found for corner for the northerly corner of a corner cut-off line located at the intersection of the west line of State Highway 205 (ALAMO ROAD)(variable width);

THENCE with the west line of State Highway 205 (ALAMO ROAD), SOUTH 45°11'50" EAST a distance of 15.56 feet to a 1/2 inch iron rod with cap stamped Owens found for corner;

THENCE continuing with the west line of said State Highway 205 (ALAMO ROAD), SOUTH 00°01'53" EAST a distance of 120.15 feet to a 1/2 inch iron rod with cap stamped Owens found for the beginning of a curve to the left having a radius of 309.74 feet and a chord bearing of South 21°22'25" East;

THENCE continuing with the west line of said State Highway 205 (ALAMO ROAD) with said curve to the left through a central angle of 39°56'02" for an arc length of 215.88 feet to a 1/2 inch iron rod with cap stamped Owens found for the southeast corner of the herein described tract of land;

THENCE departing the west line of said State Highway 205 (ALAMO ROAD), SOUTH 89°23'01" WEST a distance of 500.74 feet to a Bois-d-arc fence post found for the southwest corner of herein described tract of land and being located in the east line of said FIRST STREET;

THENCE with the east line of said FIRST STREET, NORTH 00°20'14" WEST a distance of 313.44 feet to the POINT OF BEGINNING;

CONTAINING within these metes and bounds 3.35 acres or 145,947 square feet of land more or less.

SURVEYOR'S CERTIFICATE

NOW, THEREFORE KNOW ALL MEN BY THESE PRESENTS:

THAT I, Donald S. Holder, do hereby certify that I prepared this plat from an actual and accurate survey of the land, and that the corner monuments shown thereon were properly placed under my personal supervision. "Preliminary, this document shall not be recorded for any purpose and shall not be used or viewed or relied upon as a final survey document."

Donald S. Holder Registered Professional Land Surveyor No. 5266 sholder@eyncon.com Eyncon Engineering & Surveying PO Box 1025 Greenville, Texas 75403

NOW, THEREFORE, KNOW ALL MEN BY THESE PRESENTS: STATE OF TEXAS COUNTY OF ROCKWALL

We, ROCKWALL DOWNTOWN LOFTS, LTD., the undersigned owner of the land shown on this plat, and designated herein as the TAC ROCKWALL ADDITION subdivision to the City of Rockwall, Texas, and whose name is subscribed hereto, hereby dedicate to the use of the public forever all streets, alleys, parks, water courses, drains, easements and public places thereon shown on the purpose and consideration therein expressed. We further certify that all other parties who have a mortgage or lien interest in the TAC ROCKWALL ADDITION subdivision have been notified and signed this plat. We understand and do hereby reserve the easement strips shown on this plat for the purposes stated and for the mutual use and accommodation of all utilities desiring to use or using same. We also understand the following:

1. No buildings shall be constructed or placed upon, over, or across the utility easements as described herein

2. Any public utility shall have the right to remove and keep removed all or part of any buildings, fences, trees, shrubs, or other growths or improvements which in any way endanger or interfere with construction, maintenance or efficiency of their respective system on any of these easement strips; and any public utility shall at all times have the right of ingress or egress to, from and upon the said easement strips for purpose of construction, reconstruction, inspecting, patrolling, maintaining, and either adding to or removing all or part of their respective system without the necessity of, at any time, procuring the permission of anyone.

3. The City of Rockwall will not be responsible for any claims of any nature resulting from or occasioned by the establishment of grade of streets in the subdivision

4. The developer and subdivision engineer shall bear total responsibility for storm drain improvements.

5. The developer shall be responsible for the necessary facilities to provide drainage patterns and drainage controls such that properties within the drainage area are not adversely affected by storm drainage from the development

6. No house dwelling unit, or other structure shall be constructed on any lot in this addition by the owner or any other person until the developer and/or owner has complied with all requirements of the Subdivision Regulations of the City of Rockwall regarding improvements with respect to the entire block on the street or streets on which property abuts, including the actual installation of streets with the required base and paving, curb and gutter, water and sewer, drainage structures, storm structures, storm sewers, and alleys, all according to the specifications of the City of Rockwall;

7. Property owner is responsible for maintenance, repair, and replacement of all detention/drainage facilities in easements:

8. Abandonment and Conveyance: Notwithstanding anything to the contrary contained herein: (i) the purpose of this plat is to be filed in connection with the conveyance of all of the property shown hereon to Rockwall Downtown Lofts, Ltd., a Texas limited partnership, (ii) all parties hereto agree to execute and deliver all such further documents and instruments necessary to effectuate such conveyance and abandonment any existing right of way to Rockwall Downtown Lofts, Ltd., a Texas limited partnership.

Until an escrow deposit, sufficient to pay for the cost of such improvements, as determined by the city's engineer and/or city administrator, computed on a private commercial rate basis, has been made with the city secretary, accompanied by an agreement signed by the developer and/or owner, authorizing the city to make such improvements at prevailing private commercial rates, or have the same made by a contractor and pay for the same out of the escrow deposit, should the developer and/or owner fail or refuse to install the required improvements within the time stated in such written agreement, but in no case shall the City be obligated to make such improvements itself. Such deposit may be used by the owner and/or developer as progress payments as the work progresses in making such improvements by making certified requisitions to the city secretary, supported by evidence of work done; or

Until the developer and/or owner files a corporate surety bond with the city secretary in a sum equal to the cost of such improvements for the designated area, guaranteeing the installation thereof within the time stated in the bond, which time shall be fixed by the city council of the City of Rockwall.

We further acknowledge that the dedications and/or exaction's made herein are proportional to the impact of the Subdivision upon the public services required in order that the development will comport with the present and future growth needs of the City; We, my (our) successors and assigns hereby waive any claim, damage, or cause of action that We may have as a result of the dedication of exactions made

RECOMMENDED FOR FINAL APPROVAL

Planning and Zoning Commission Date APPROVED

I hereby certify that the above and foregoing plat of an addition to the City of Rockwall, Texas, was approved by the City Council of the City of Rockwall on the _____ day of _____

This approval shall be invalid unless the approved plat for such addition is recorded in the office of the County Clerk of Rockwall, County, Texas, within one hundred eighty (180) days from said date of final approval.

WITNESS OUR HANDS, this _____ day of _____, 2024.

Mayor, City of Rockwall

ROCKWALL DOWNTOWN LOFTS, LTD., a Texas limited partnership

By: ROCKWALL DOWNTOWN LOFTS GP, LP, a Texas limited partnership, General Partner

By: TONY AUSTIN COMPANY, INC., Managing General Partner

By: Tony S. Austin, President

STATE OF TEXAS COUNTY OF ROCKWALL

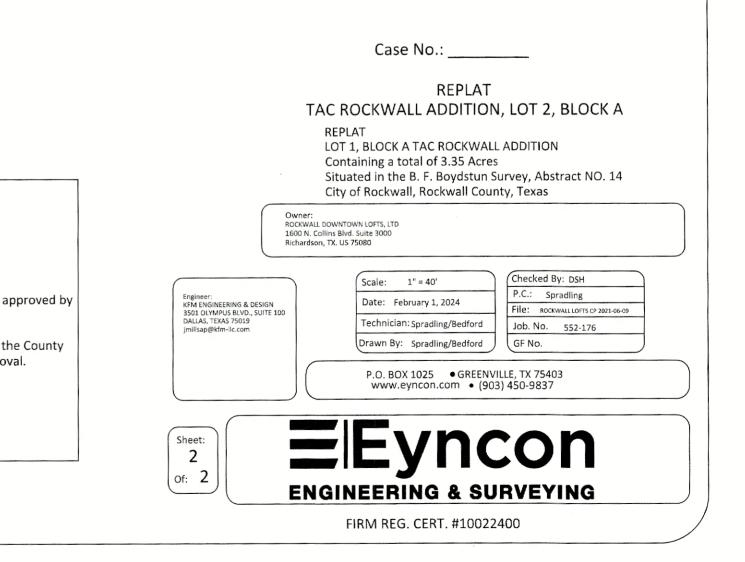
Before me, the undersigned authority, on this day personally appeared Tony Austin, President, known to me to be the person whose name is subscribed to the foregoing instrument, and acknowledged to me that he executed the same for the purpose and consideration therein stated.

. 2024.

City Engineer

Given upon my hand and seal of office this _____ day of _____, 2024

Notary Public in and for the State of Texas



City Secretary



- DATE: May 14, 2024
- TO: Josh Millsap KFM Engineering and Design 3501 Olympus Boulevard Dallas, Texas 75019
- CC: Tony S. Austin Rockwall Downtown Lofts, LTD. 1600 N. Collins Boulevard, Suite 3000 Richardson, Texas 75080
- FROM: Henry Lee, *AICP* City of Rockwall Planning and Zoning Department 385 S. Goliad Street Rockwall, Texas 75087
- SUBJECT: P2024-013; Replat for Lot 2, Block A, TAC Rockwall Addition

Josh Millsap:

This letter serves to notify you that the above referenced platting case that you submitted for consideration by the City of Rockwall was approved by the City Council on May 6, 2024. The following is a record of all recommendations, voting records and conditions of approval:

Staff Recommendations

- (1) All technical comments from the Engineering, Planning and Fire Departments shall be addressed prior to the filing of this plat; and,
- (2) Any construction resulting from the approval of this <u>Final Plat</u> shall conform to the requirements set forth by the Unified Development Code (UDC), the International Building Code (IBC), the Rockwall Municipal Code of Ordinances, city adopted engineering and fire codes and with all other applicable regulatory requirements administered and/or enforced by the state and federal government.

Planning and Zoning Commission

On April 30, 2024, the Planning and Zoning Commission approved a motion to recommend approval of the replat by a vote of 5-0, with Commissioners Conway and Llewellyn absent.

City Council

On May 6, 2024, the City Council approved a motion to approve the Replat by a vote of 5-1, with Council Member McCallum dissenting and Council Member Lewis absent.

Prior to submitting the required materials for filing, please send or submit a physical or digital copy of the plat to allow staff to ensure that all outstanding comments have been addressed. Once staff has verified all comments have been addressed you will be required to submit -- at a minimum -- the following:

- (1) One (1) set(s) of mylar copies of the plat.
- (2) One (1) tax certificate for each property being platted that demonstrates that the current years taxes have been paid.
- (3) A check for the filing fees (See below) made out to the Rockwall County Clerk's Office.

FILING FEES:

Mylars: \$50.00 per page for the 1st set only (*No charge for additional sets*). **Tax Certificates:** \$30.00 for the 1st certificate and \$4.00 for each additional certificate.

Please note that the filling fee amount above is only an estimate and that filing fees are subject to change based on the requirements of the *Rockwall County Clerk's Office*. In addition, if you are submitting mylars between <u>September 1st</u> and <u>December 31st</u>, you will be required to submit the current year's tax receipt showing that all assessed taxes have been paid. If taxes have not been assessed on the property being platted, a statement/letter from the *Rockwall Central Appraisal District (RCAD)* and an additional \$4.00 filing fee will be required to be submitted to staff.

All plats must be submitted to the City with the required filing fees and tax certificates a minimum of 180-days from the approval date. Failure to adhere to this deadline, will result in the plat being expired in accordance with the requirements of Chapter 38, *Subdivisions*, of the Municipal Code of Ordinances. Should you have any questions or concerns regarding your plat or the platting process, please feel free to contact me a (972) 772-6434.

Sincerely,

Henfy Lee, AICP, Senior Planner City of Rockwall Planning and Zoning Department