Page 1 of 2

and search states and share and share and share and share and share a state and the states and share and

(6/87)

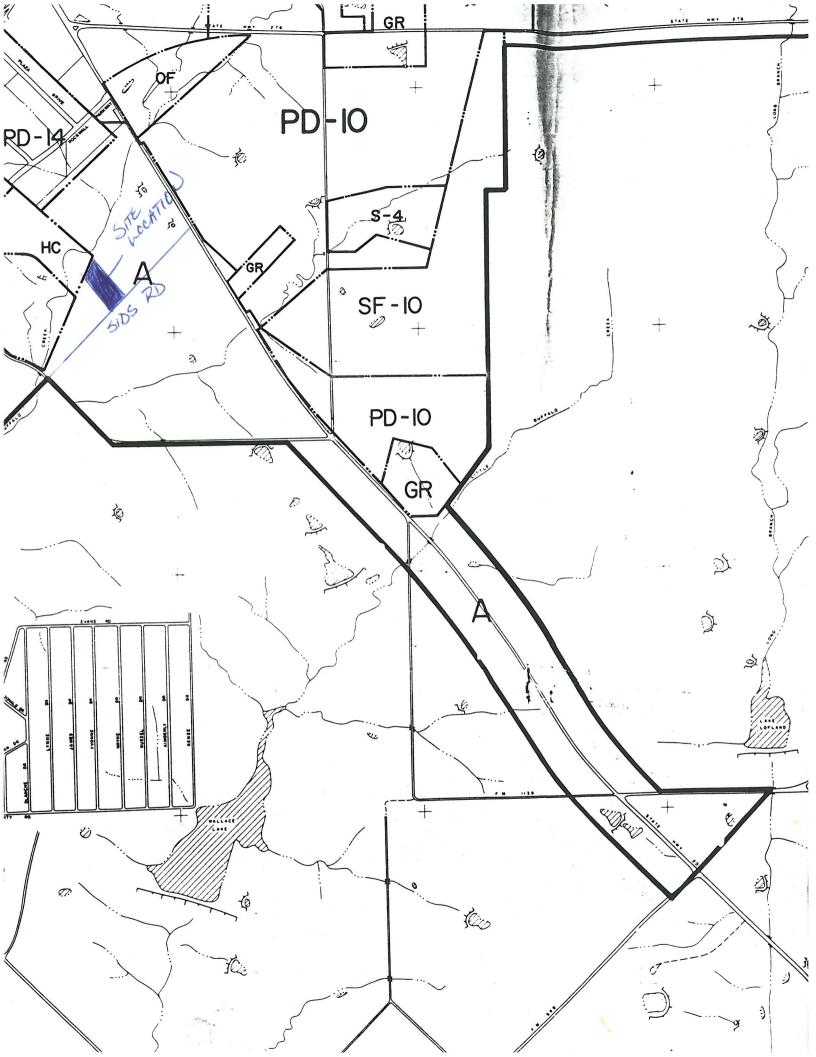
an de la casa

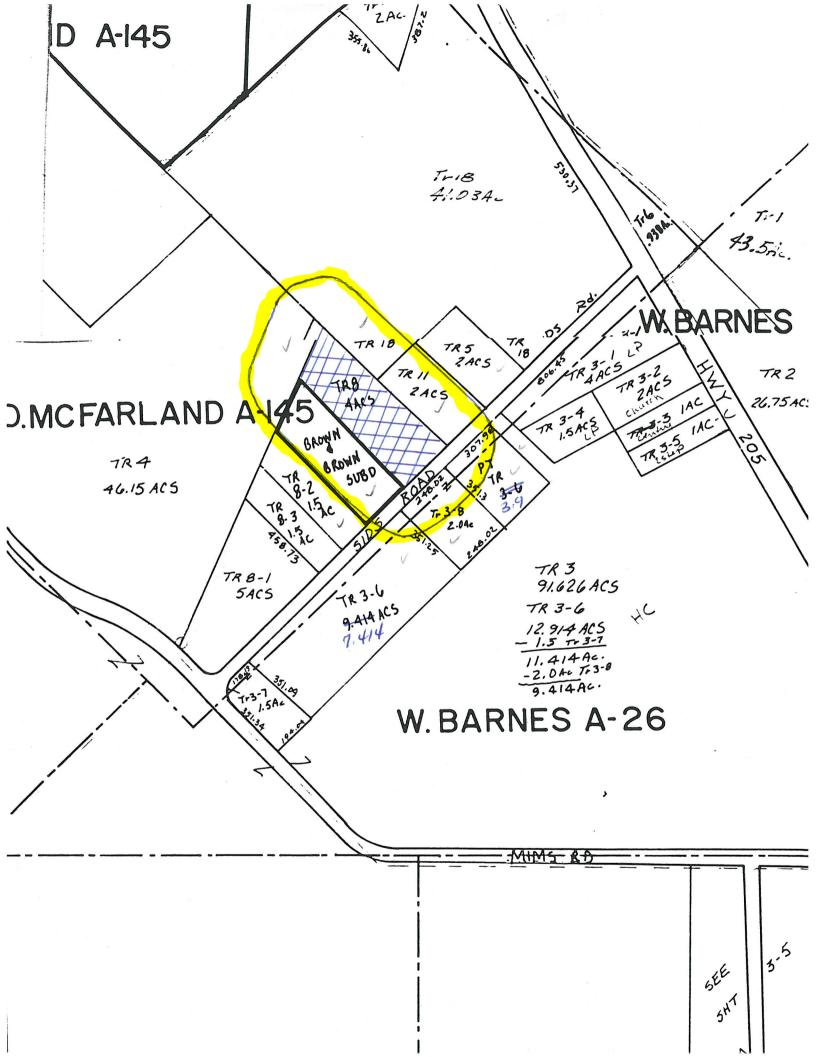
ORIGIONALLy Ross CONCRETE

CITY OF ROCKWALL 205 West Rusk Rockwall, Texas

### ADDITCATION FOR TONING CUANCE

APPLICATION FOR ZONING CHANGE
Case No. 88-57-7 Filing Fee_ <u>\$104.00</u> Date <u>11-15-88</u>
Applicant First Bank of Rowlett Phone 475-3232
Mailing Address P. O. Box 82
Rowlett, Texas 75088
LEGAL DESCRIPTION OF PROPERTY SOUGHT TO BE REZONED: (If additional space is needed for description, the description may be put on a separate sheet and attached hereto.) See attached See attached See attached
I hereby request that the above described property be changed from its present zoning which is
AgriculturalDistrict Classification to
Heavy Commercial District Classification for for the following reasons: (attach separate sheet if necessary)
There (awww) (are not) deed restrictions pertaining to the intended use of the property.
Status of Applicant: <sup>2</sup> Owner <u>X</u> Tenant
Prospective Purchaser
I have attached hereto as Exhibit "A" a plat showing the property which is the subject of this requested zoning change and have read the following concerning the importance of my submitting to the City a sufficient legal description. Signed W. Craig Overstreet W. Craig Overstreet SR. Vice President Agent for Owner :
Tony Rossi Ph. 985-8981 or 771-4333







### CITY OF ROCKWALL

Nº 10520

Date 11-15-87

----

"THE NEW HORIZON" Rockwall, Texas 75087-3628

(214) 771-1111

Cash Receipt

Cash 🗌

Name\_\_\_\_\_

Mailing Address

Job Address

\_

Check

\_\_\_Permit No.\_\_

20-3809

TOTAL OF COLUMN

Received by

Other

	Спеск Ц	Ca			
DESCRIPTION	Acct. Code	Amount	DESCRIPTION	Acct. Code	Amount
Building Permit	01-3601		Water Tap	02-3311	
Fence Permit	01-3602		10% Fee	02-3311	
Electrical Permit	01-3604		Sewer Tap	02-3314	
Plumbing Permit	01-3607		Water Availability	33-3835	
Mechanical Permit	01-3610		Sewer Availability	34-3836	
Zoning, Planning, Board of Adj.	01-3411	1041	Meter Deposit	02-2201	
Subdivision Plats	01-3412		Portable Meter Deposit	02-2202	
Sign Permits	01-3628		Misc. Income	02-3819	
Health Permits	01-3631		NSF Check	02-1128	
Misc. Permits	01-3625		Meter Rent	02-3406	
Misc. Income	01-3819		Penalties	20-3117	
Sale of Supplies	01-3807		Hanger Rent	20-3406	
Municipal Pool	01-3402		Tie Down Fees	20-3407	
Cemetery Receipts	10-3830		Land Lease	20-3804	
Hotel/Motel Tax	15-3206		Sale of Supplies	20-3807	
Marina Lease	08-3810		Exxon Payment	20-1132	

**Fuel Sales** 

Street Assessment

TOTAL OF COLUMN

25-3828

TOTAL DUE

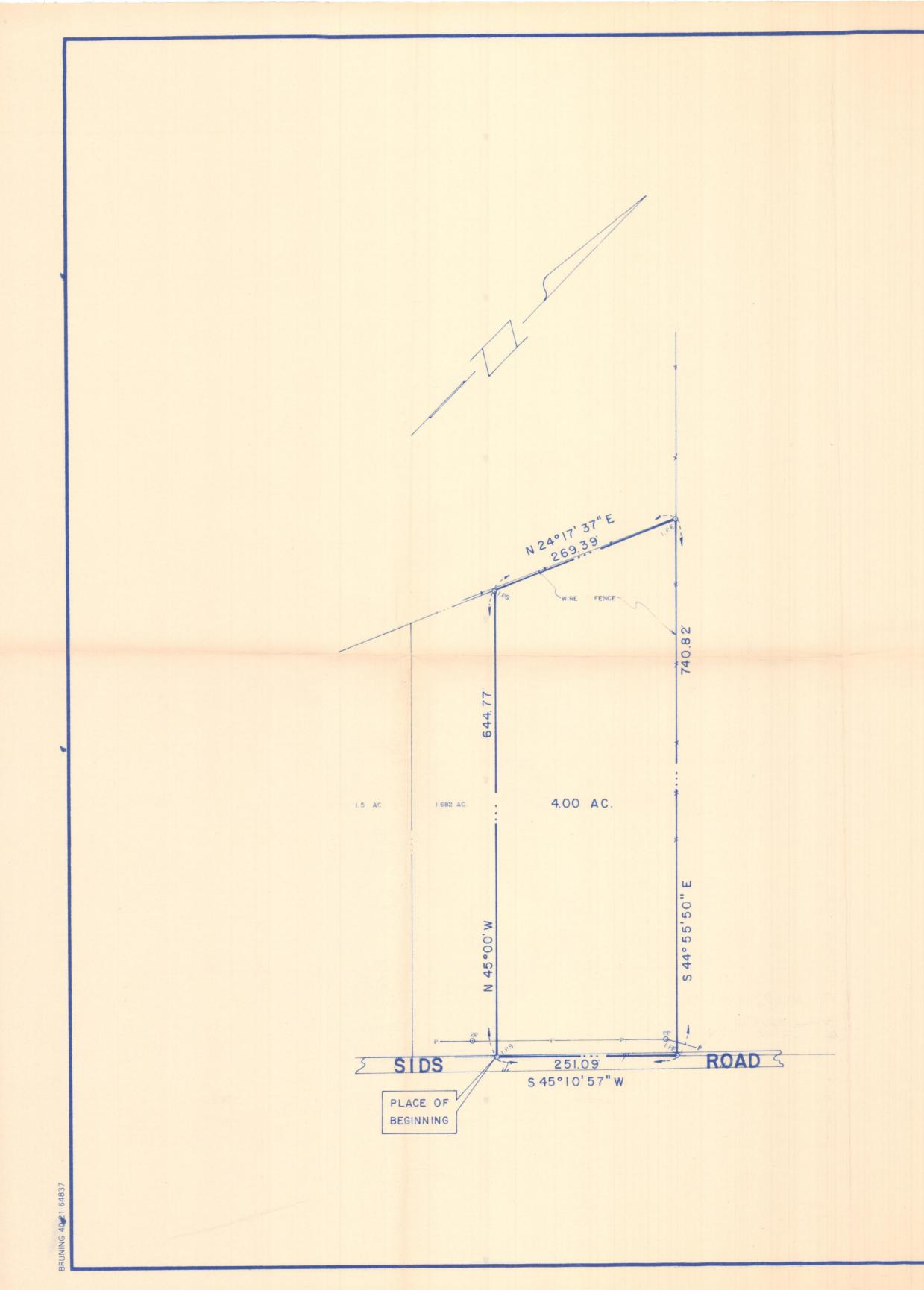
### City of Rockwall Planning and Zoning Applicant Receipt

Date	1/15/88		
Applicant	TORY ROSSI	Phone	
Address _			
Developme	ent		
The followin Administrati		eived on this dat	e by the City of Rockwall

	Site Plan Application	
	Prel. Plat Application	
	Final Plat Application	
4	Zone Change Application	
	Sign Board Application	
	Board of Adj. Application	
	Front Yard Fence Application	
	CUP Application	
-	( )sets/site plans - Submission #	
	( )sets/prel. plats - Submission #	
	( )sets/final plats - Submission #	
	( )sets/executed final plats/mylars	
	( )sets/engineer drawings - Submission #_	
~	Filing fee \$	Er
	Other	- Andrew -

With this application, you are scheduled to appear before the

11	anno	ny janual	1 Carpon	and h
on	Dece	mber 8	,	1988
at	30	P.M. at City I	- all, 205 W.	Rusk, Rockwall,
Texas.			-	
Received	By:	Mary Mic	hals	



### DESCRIPTION

BEING, a tract of land situated in the J.D. McFarland Survey, Abstract No. 145, Rockwall County, Texas, and being part of that tract as recorded in Volume 71, Page 592, Deed Records, Rockwall County, Texas, and being more particularly described as follows:

BEGINNING, at a point on the Northwest line of Sids Road, said point being N.  $45^{\circ}$  10' 57" E., a distance of 1138.75 feet, a  $\frac{1}{2}$ " iron stake set for corner.

THENCE, N.  $45^{\circ}$  00' W., leaving Sids Road, a distance of 644.77 feet to a  $\frac{1}{2}$ " iron stake set for corner.

THENCE, N.  $24^{\circ}$  17' 37" E., a distance of 269.39 feet to a  $\frac{1}{2}$ " iron stake found for corner. THENCE, S.  $44^{\circ}$  55' 50" E., a distance of

740.82 feet to a ½" iron stake found for corner. THENCE, S. 45° 10' 57" W., along Sids Road,

a distance of 251.09 feet to the PLACE OF BEGIN-NING and containing 4.00 acres of land. This description is based on the Land Title survey and Plat made, by Kenneth E. Brown, Registered Public Surveyor on August 12, 1985

### CERTIFICATION

I, <u>Kenneth E. Brown</u>, do hereby certify that this survey was made on the ground, under my direction that this plat correctly represents the facts found at the time of survey and that all corners are marked as shown and there are no visible conflicts or encroachments other than shown and that this service conforms to the current Texas Surveyors Association Standards and Specifications for a category 1-a condition <u>3</u> survey. This plat is for the exclusive use of <u>Rockwall County</u> <u>Abstract and Title Co</u>, wherein<u>Buck Haldeman</u>, grantor, conveyed the subject property to <u>Randy Ross</u> and <u>Associates</u>, grantees, and the undersigned surveyor is not responsible to any others.

Kenheth E. Brown, Registered Public Surveyor

No. 2062

1.	A REAL	
C. C.	2062 CLIC SURVE	

TTTLE			PROJECT NO.
	LAND TITL	E SURVEY	85182
	J.D. Mc FARL	AND SUR. ABST. NO. 145	SCALE  " =   00'
	ROCKWALL	COUNTY, TEXAS	0ATE 8-12-85
ECT			DRAWN BY D. B.
	4.00		NOT ES
			D.D. <b>B</b> .
			DRAMING NO.

SHTS

OF

B.L.S. & ASSOCIATES, INC. 304 W. Rusk P. O. Box 65 ROCKWALL, TEXAS 75087 (214) 722-3036 226-7522



## CITY OF ROCKWALL "THE NEW HORIZON"

December 28, 1988

Mr. Tony Rossi c/o Crawford Utility P. O. Box 579 Rockwall, Texas 75087

Dear Mr. Rossi:

The Planning and Zoning Commission held a public hearing on December 15, 1988, and recommended approval of a change in zoning from "A" Agricultural to"HC" Heavy Commercial on a tract of land located on Sids Road.

The Rockwall City Council will hold a public hearing on Tuesday, January 3, 1989, at 7:00 P.M. In City Hall, 205 West Rusk to consider approval of your request. The Council will also consider approval of an ordinance authorizing the zone change. An ordinance of this nature must be approved at two separate meetings of Council. If approved Tuesday night, the ordinance will be considered on second reading January 16th.

As the applicant, it is important that you attend the January 3rd meeting. Please call me if you have any questions.

Sincerely,

Mary Nichols)

Mary Nichols Administrative Assistant

MN/mmp

205 West Rusk

Rockwall, Texas 75087

(214) 771-1111



# CITY OF ROCKWALL

"THE NEW HORIZON"

January 9, 1989

Mr. Tony Rossi c/o Crawford Utility P. O. Box 579 Rockwall, Texas 75087

Dear Mr. Rossi:

The Rockwall City Council held a public hearing on January 3, 1989, and approved your request for a change in zoning from "A" Agricultural to "HC" Heavy Commercial on a tract of land located on Sids Road.

An ordinance authorizing the change in zoning was approved on first reading. An ordinance of this nature must be approved at two separate meetings of council before becoming effective. The second reading is scheduled for January 16th. It is not necessary that you attend this meeting.

Please call me if you have any questions.

Sincerely,

Mary Michaels

Mary Nichols Administrative Assistant

MN/mmp

205 West Rusk

Rockwall, Texas 75087

(214) 771-1111



## CITY OF ROCKWALL "THE NEW HORIZON"

January 18, 1989

Mr. Tony Rossi c/o Crawford Utility P. O. Box 579 Rockwall, Texas 75087

Dear Mr. Rossi:

An ordinance authorizing a zone change from "A" Agricultural to "HC" Heavy Commercial on 4.0 acres of land on Sids Road west of SH-205 was approved on second reading on January 16, 1989.

This was the last step in the zone change process.

Please call me if you have any questions.

Sincerely,

Mary Nichols

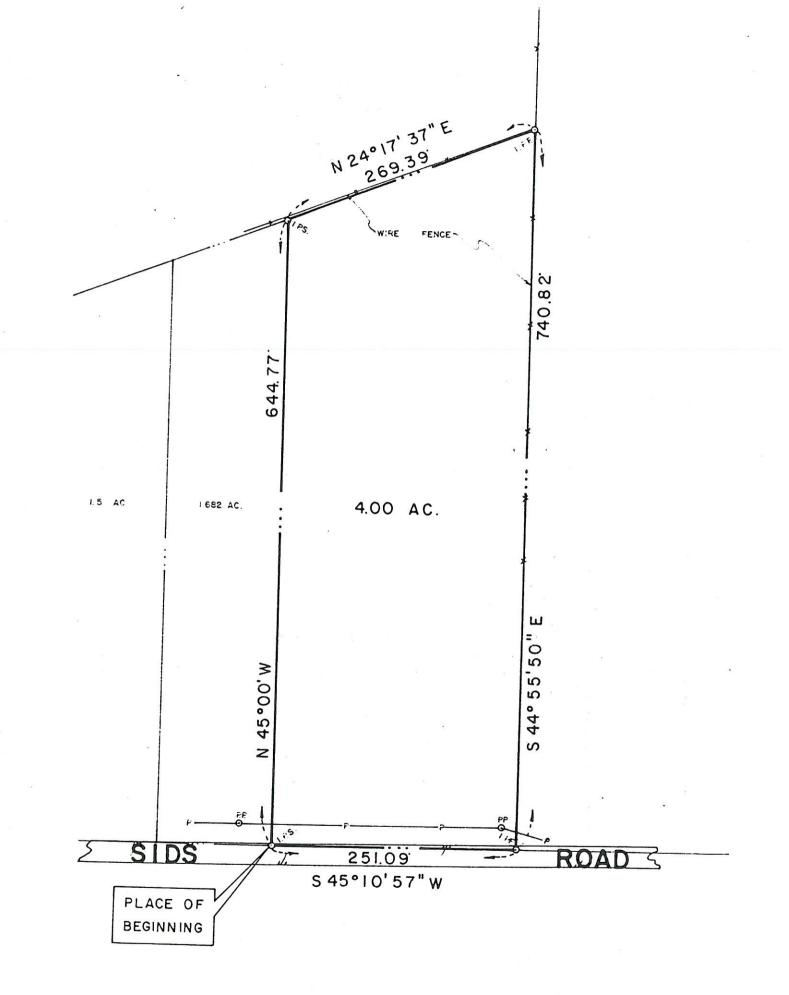
Mary Nichols Administrative Assistant

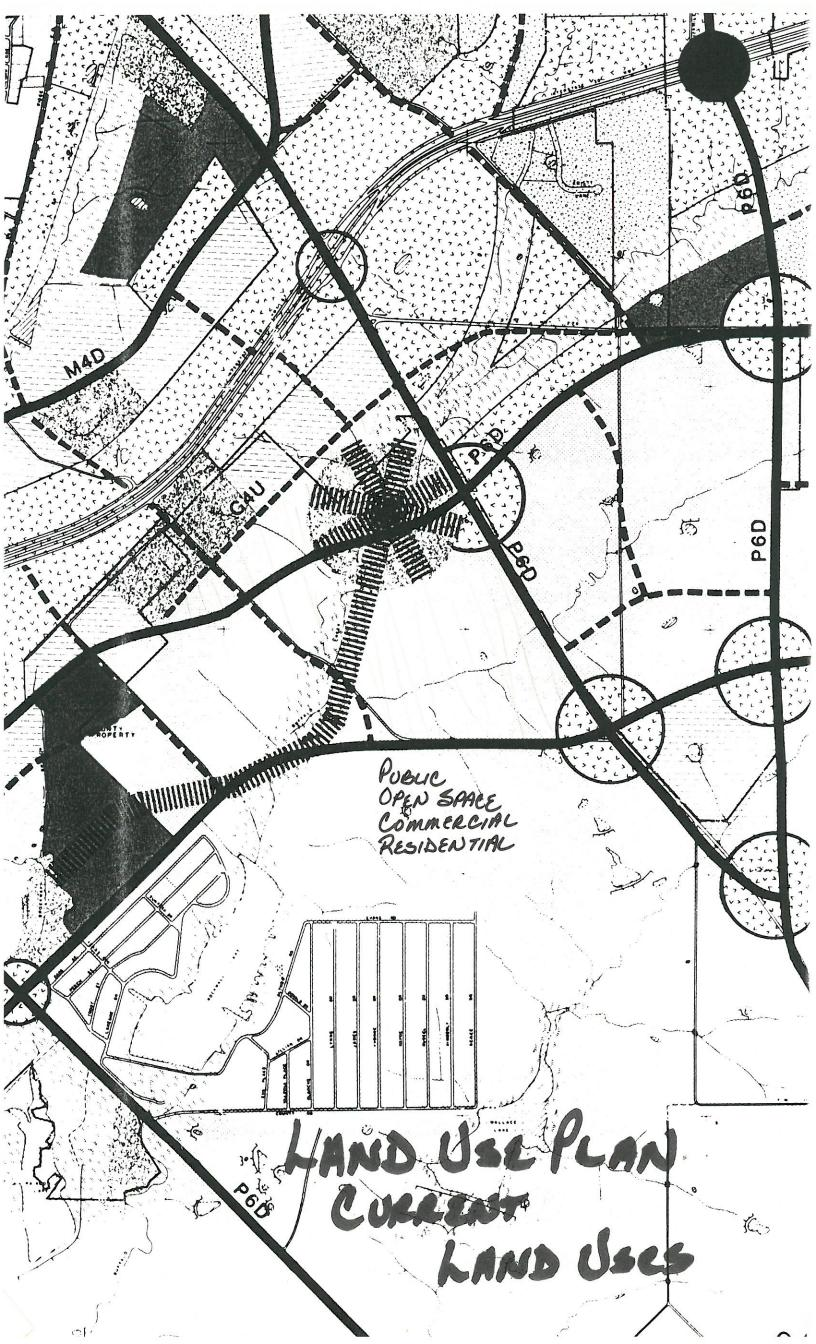
MN/mmp

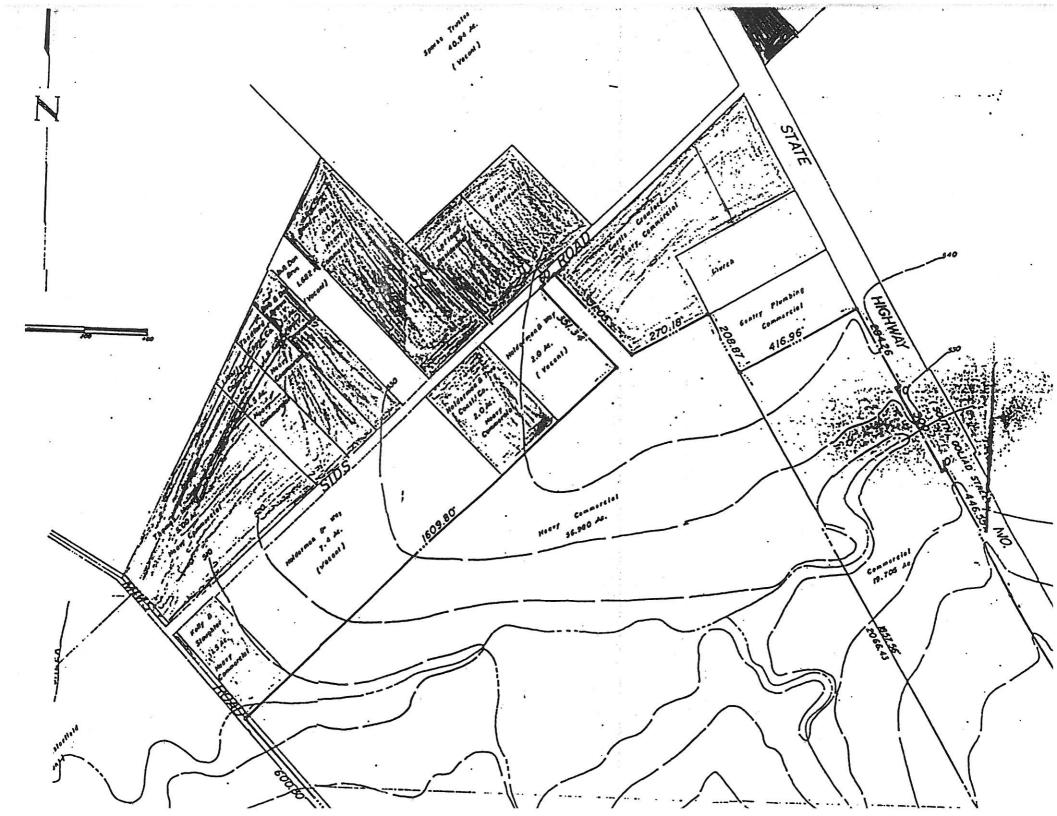
205 West Rusk

Rockwall, Texas 75087

(214) 771-1111







The Planning and Zoning Commission will hold a public hearing at\_\_\_\_\_\_ 7:30 o'clock P.M. on the 15th day of December, 1988 in the Rockwall City Hall, 205 West Rusk Street, Rockwall, Texas, at the request of Tony Rossi for a change in Zoning from "A" Agricultural to "HC" Heavy Commercial

on the following described property:

a 4.0 acre tract of land located on Sids Road west of SH-205 and further described on the attached.

As an interested property owner, it is important that you attend this hearing or notify the Commission of your feeling in regard to the matter by returning the form below. The decision of the Planning and Zoning Commission will be a recommendation for approval or denial which will be forwarded to the City Council for a final decision. In replying please refer to Case No. P&Z = 88-57-2

City of Rockwall, Texas

The following form may be filled out and returned as soon as possible to the City Planning and Zoning Commission, 205 West Rusk Street, Rockwall, Texas 75087.

Case No. P&Z 88-57-Z

I am in favor of the request for the reasons listed below.

I am opposed to the request for the reasons listed below.

- 1.
- 2.

3.

Signature	
-----------	--

Address

ap 145 Shart 8 First Bank of Rewlett P.O. Box 82 Rowlett 15088

Ab 145 Calea Burks TR 5 R+ 1 Bay 142-B Robert Lafland TRI Rt 1 Box 142-A TR 4 Ceroige Bayoud 2636 W Walnut Carland Tr 15042 TR 18 Rockwall Danwitment Cercup AV 103 n First Rockwall TR 8-2 Jack Thed ford Rente 23 Bay 15 Jylee TY 15703 Brown + Brown Bab & Daniel J. Brown P.O. Box 65 Buddy R & Cathy Haldeman Ab 24 P.O. Box 761 In 3-6 3-8 3-9 Wayeo Denelapment Rt 4 Bay 105A Rockwall, TX Edward B Somlinson III TR 3 6402 Broadway Cearland TY 45043

The Planning and Zoning Commission will hold a public hearing at

7:30 o'clock P.M. on the 15th day of December, 1988

in the Rockwall City Hall, 205 West Rusk Street, Rockwall, Texas, at the request of Tony Rossi

for a change in zoning from "A" Agricultural to "HC" Heavy Commercial

on the following described property:

a 4.0 acre tract of land located on Sids Road west of SH-205 and further described on the attached.

As an interested property owner, it is important that you attend this hearing or notify the Commission of your feeling in regard to the matter by returning the form below. The decision of the Planning and Zoning Commission will be a recommendation for approval or denial which will be forwarded to the City Council for a final decision. In replying please refer to Case No. P&Z 88-57-Z

City of Rockwall

The following form may be filled out and returned as soon as possible to the City Planning and Zoning Commission, 205 West Rusk Street, Rockwall, Texas 75087.

Case No. P&Z 88-57-Z

I am in favor of the request for the reasons listed below.

I am opposed to the request for the reasons listed below.

1.

2.

3.

Signature Boll Box 142E

The Planning and Zoning Commission will hold a public hearing at

7:30 o'clock P.M. on the 15th day of December, 1988

in the Rockwall City Hall, 205 West Rusk Street, Rockwall, Texas, at the request of Tony Rossi

for a change in zoning from "A" Agricultural to "HC" Heavy Commercial

on the following described property:

a 4.0 acre tract of land located on Sids Road west of SH-205 and further described on the attached.

As an interested property owner, it is important that you attend this hearing or notify the Commission of your feeling in regard to the matter by returning the form below. The decision of the Planning and Zoning Commission will be a recommendation for approval or denial which will be forwarded to the City Council for a final decision. In replying please refer to Case No. P&Z 88-57-Z

City of Rockwall, Texas

The following form may be filled out and returned as soon as possible to the City Planning and Zoning Commission, 205 West Rusk Street, Rockwall, Texas 75087.

Case No. P&Z 88-57-Z

I am in favor of the request for the reasons listed below.

I am opposed to the request for the reasons listed below.

- 1.
- 2.

3.

Signature<u>, 12 mm</u> Address <u>P.O. Bay 761</u> Rockwall, Deyas 75087 Signature

The Planning and Zoning Commission will hold a public hearing at

7:30 o'clock P.M. on the 15th day of December, 1988

in the Rockwall City Hall, 205 West Rusk Street, Rockwall, Texas, at the request of Tony Rossi

for a change in zoning from "A" Agricultural to "HC" Heavy Commercial

on the following described property:

a 4.0 acre tract of land located on Sids Road west of SH-205 and further described on the attached.

As an interested property owner, it is important that you attend this hearing or notify the Commission of your feeling in regard to the matter by returning the form below. The decision of the Planning and Zoning Commission will be a recommendation for approval or denial which will be forwarded to the City Council for a final decision. In replying please refer to Case No. P&Z = 88-57-Z

The following form may be filled out and returned as soon as possible to the City Planning and Zoning Commission, 205 West Rusk Street, Rockwall, Texas 75087.

**Case No.** P&Z 88-57-Z

I am in favor of the request for the reasons listed below.

I am opposed to the request for the reasons listed below.

1. Rockwoll Meeds some heavy Communid acrea 2. This is off all Main highways & roads. 3. This acrea has sufficient power + Water for this type soning Signature Address