

**GIS Supervisor Lance Singleton** lsingleton@rockwall.com



**GIS Analyst** Olesya Powers opowers@rockwall.com



**GIS Technician** Curtis Aanerud caanerud@rockwall.com



**GPS Technician** John Garrett jgarrett@rockwall.com

#### **Citywide GIS Users Group**

Olesya Powers gis Curtis Aanerud gis John Garrett GPS

Lance Singleton GIS Angelica Gamez Planning Henry Lee Planning Amy Williams Engineering Jeremy White Engineering Ryan Miller Planning Sarah Johnston Engineering

David Gonzales Planning




Open Data Portal

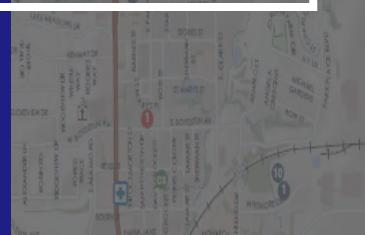
Rockwall GIS



WWW.ROCKWALL.COM/GIS

For questions or concerns, please contact: City of Rockwall GIS Division 385 S Goliad St, Rockwall, TX 75087 Ph. 972-771-7745 Fax. 972-771-7748 GISGroup@rockwall.com

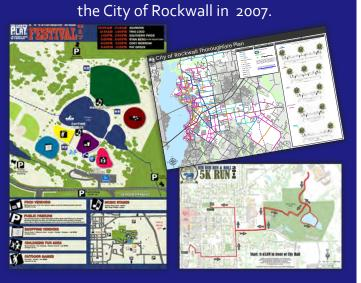




### **WHAT IS GIS?**

Geographic Information Systems (GIS) is an integrated computer system that links topography, demographic, utility network, imagery, and other data geographically. This system allows for storage, spatial analysis, and querying of data for accurate and efficient City decision making.

The City of Rockwall's GIS is a decision-making tool that enables access to data, maps, and images. This promotes innovative solutions and improves customer service to citizens. The GIS Department Staff uses GIS to assist all departments within the city. GIS completed over 530 core projects for 2019-20, making it one of the busiest years since the start of GIS at



## **Rockwall GIS Online**

www.rockwall.com/gis



tilities

Terrain &

Floodplain

Registered

Offenders

nap that includes variety of layers rom all aspects of ocal government

his interactive man

contains current

SUPs, Future Land

Use, and more.

Use this map to

the city. You can

PDF and print at

also download the

your convenience.

Jse this map to determine property wner and lot

nformation, All nformation is from ne RCAD.

This interactive map includes all city

utilities. Click on any

ine to bring up the

As Builts for you to

eference map

or the city.

Use this map to see and read about

current/proposed

his map allows

itizens to obtain nformation about

urbside and dropoff services in their

his map displays

all child safety

zones within the city, as well as

current registered

Use this interactive map to learn about

he different soil

ypes located in the

ity. You can search

improvement orojects within

contains contours,

ake bathymetry,

and floodplain data

view all plats within



This is a map of the City of Rockwall Memorial Cemetery Great for ancestral research and genealogy projects.



Use this map to find the locations of all shopping centers and information



shows current and future development within the district





all the restaurants within the city. Use this to help find the best spot to satisfy your cravings.



the topography of LRH and the takeline leases within the city along the lake.



guide to all things medical that you may need in the City of Rockwall and surrounding areas.



A guide to all animal services and husinesses within the City of Rockwall and surrounding



This map shows all city parks, nformation about he amenities



ind the location of Districts, and the response box areas



The City of Rockwall currently has 5 Trimble GPS units that will allow gathering of feature locations from sub-meter to centimeter accuracy GPS supports the accurate mapping and modeling of the physical world — from terrain to streets and buildings to utilities and other resources. Features measured with GPS can be displayed on maps and in geographic information systems (GIS) that store, manipulate, and display geographically referenced data.



# **GIS 911 Addressing**



#### IF WE CAN'T FIND YOU QUICKLY, THEN WE CAN'T HELP YOU QUICKLY

We strive to implement a uniform addressing system, along with accurate assignment of street names and address numbers to aid the response of the City public safety departments and for

www.rockwall.com/gis