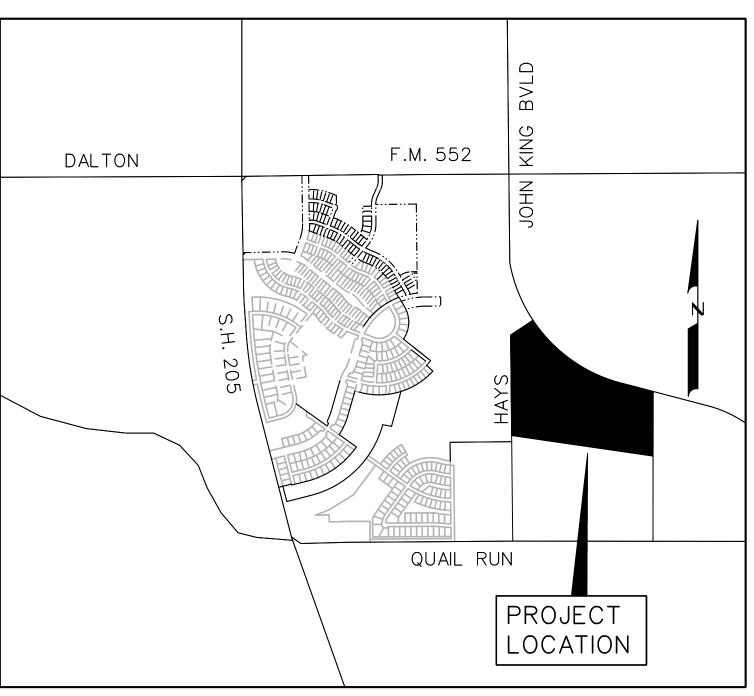
## DEVELOPMENT PLANS

FOR

## QUAIL HOLLOW PHASE

CITY OF ROCKWALL, TEXAS



LOCATION MAP

## PREPARED FOR QUAIL HOLLOW SF, LTD. 8214 WESTCHESTER DRIVE., SUITE 710, DALLAS, TEXAS 75225

## CORWIN ENGINEERING, INC. — CONSULTING ENGINEERS

200 W. BELMONT, SUITE E

TBPELS FIRM #F-5951

ALLEN, TEXAS 75013

INDEX

1 TITLE

2 PLAT (2 SHEETS)

5 HAYS LANE

3 CITY GENERAL NOTES

4 CITY GENERAL NOTES

8 APPLE TREE DRIVE

13 MIRAMONT DRIVE

15 GRADING PLAN 16 GRADING PLAN 17 GRADING PLAN 18 GRADING PLAN

18B GRADING PLAN

6 FOREST CREEK DRIVE STA. 0+00 TO 12+00

9 SHADY OAKS DRIVE STA. 0+00 TO 12+00

11 MONTROSE DRIVE STA. 0+00 TO 12+00

14 JOHN KING BOULEVARD LEFT TURN LANE

12 MONTROSE DRIVE STA. 12+00 TO END

19 WATER AND SANITARY SEWER PLAN

24 PRE-PROJECT CONDITIONS DRAINAGE AREA MAP

25 PRE-PROJECT CONDITIONS DRAINAGE AREA MAP

30 STORM SEWER PLAN AND PROFILE LINE 'D-2' 31 STORM SEWER PLAN AND PROFILE LINE 'D-4'

35 NORTHWEST RETENTION/DETENTION POND PLAN

26 POST-PROJECT CONDITIONS DRAINAGE AREA MAP 27 POST-PROJECT CONDITIONS DRAINAGE AREA MAP

29 STORM SEWER PLAN AND PROFILE LINES 'D-1' AND 'D-3'

32 STORM SEWER PLAN AND PROFILE LINES 'D-5' AND 'D-6'

33 STORM SEWER PLAN AND PROFILE LINES 'D-7 AND 'D-8'

20 SANITARY SEWER PROFILES 21 SANITARY SEWER PROFILES 22 SANITARY SEWER PROFILES 23 SANITARY SEWER PROFILES

28 DRAINAGE CALCULATIONS

34 STORM SEWER PROFILES

37 EROSION CONTROL PLAN

38 EROSION CONTROL PLAN


39 EROSION CONTROL PLAN

40 SIGN AND LIGHT PLAN


36 SOUTH DETENTION POND PLAN

7 FOREST CREEK DRIVE STA 12+00 TO END, RANDAS WAY

10 SHADY OAKS DRIVE STA. 12+00 TO END, ALOTIAN DRIVE



NOTE: CITY OF ROCKWALL STANDARDS AND NCTCOG 5th ADDITION STANDARDS SHALL BE USED FOR REFERENCE.



	NO.	REVISIONS	DATE

FEBRUARY 2023