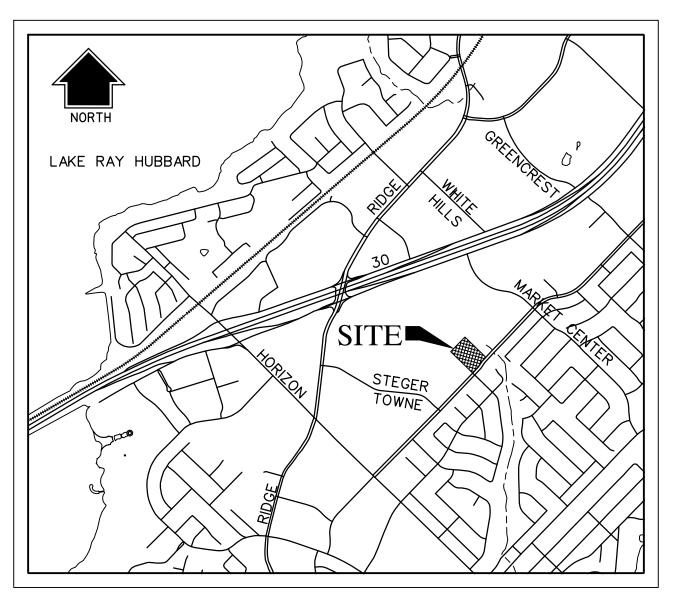



# ENGINEERING CONSTRUCTION PLANS FOR LAKE POINTE CHURCH SOUTHEAST PARKING LOT EXPANSION LOT 3, BLOCK A CITY OF ROCKWALL, ROCKWALL COUNTY, TEXAS



LOCATION MAP N.T.S. MAPSCO NO. 30C-G



3803 PARKWOOD BLVD., SUITE 800 FRISCO, TEXAS 75034-8640 TEL (214) 618-4570 FAX (214) 618-4574 TBPÈ FIRM #F-312



# POINTE CHURCH VO 35866

## SHEET INDEX

	COVER SHEET FINAL PLAT
C0.02	GENERAL NOTES
C1.01	SITE LOCATION PLAN
C1.02	SITE PLAN
C2.01	EROSION CONTROL PLAN
C2.02	<b>EROSION CONTROL NOTES &amp; DETAILS</b>
C3.01	PAVING & GRADING PLAN
C3.02	PAVING DETAILS
L1.01	TREESCAPE PLAN
L2.01	LANDSCAPE PLAN
L3.01	LANDSCAPE DETAILS
*C1.01	DRAINAGE AREA MAP

#### NOTES:


\*FOR REFERENCE ONLY FROM RECORD DRAWINGS

### RECORD DRAWING

HALFF ASSOCIATES, INC. HEREBY STATES THAT THIS PLAN IS A RECORD DRAWING. THESE RECORD DRAWINGS HAVE BEEN PREPARED BASED ON FIELD OBSERVATIONS, ON 09/10/2019, AND FIELD SURVEY WORK CONDUCTED AT THE SITE. THE ORIGINAL SEALED CONSTRUCTION DRAWINGS ARE ON FILE AT THE OFFICES HALFF ASSOCIATES, INC., TBPE FIRM #312

Am M.M. Marfuel DANIEL W. WARFIELD, P.E. 95947 HALFF ASSOC. TBPE FIRM #312 DATE 09/30/2019

Rev	ision/		
No.	Date	Description	
1	09/30/2019	RECORD DRAWINGS	



The seal appearing on this document was authorized by Daniel W. Warfield, P.E. 95947 on (05/15/19). Alteration of a sealed document without proper notification to the responsible engineer is an offense under the Texas Engineering Practice Act. The record copy of this drawing is on file at the offices of Halff Associates, Inc., 3803 Parkwood Blvd., Frisco, Texas 75034. TBPE FIRM #F-312.