(I) CALL TO ORDER

(II) OPEN FORUM

This is a time for anyone to address the Historic Preservation Advisory Board (HPAB) on any topic that is not already listed on the agenda for a public hearing. Per the policies of the City of Rockwall, public comments are limited to three (3) minutes out of respect for the time of other citizens. On topics raised during the OPEN FORUM, please know that the Historic Preservation Advisory Board (HPAB) is not permitted to respond to your comments during the meeting per the Texas Open Meetings Act.

(III) CONSENT AGENDA

These agenda items are administrative in nature or include cases that meet all of the technical requirements stipulated by the Unified Development Code (UDC) and Chapter 38, Subdivisions, of the Municipal Code of Ordinances, and do <u>not</u> involve discretionary approvals.

(1) Approval of Minutes for the <u>May 16, 2024</u> Historic Preservation Advisory (HPAB) meeting.

(IV) PUBLIC HEARING ITEMS

This is a time for anyone to speak concerning their issues with a public hearing case. If you would like to speak regarding an item listed in this section, please submit a <u>Request to Address the Historic Preservation Advisory Board (HPAB)</u> (i.e. the yellow forms available at the podium or from staff). The Historic Preservation Advisory Board Chairman will call upon you to come forward at the proper time or will ask if anyone in the audience would like to speak. Please limit all comments to three (3) minutes out of respect for the time of other citizens.

(2) **H2024-005 (HENRY LEE)**

Hold a public hearing to discuss and consider a request by Tim Herriage of Jennifer's Homes, Inc. for the approval of a <u>Certificate</u> <u>of Appropriateness (COA)</u> for the replacement of a roof on a <u>High Contributing Property</u> being a 0.7096-acre parcel of land identified as Lot 1-R, Block 2, Buttgen Addition, City of Rockwall, Rockwall County, Texas, zoned Single-Family 7 (SF-7) District, situated within the Old Town Rockwall (OTR) Historic District, addressed as 501 Kernodle Street, and take any action necessary.

(3) **H2024-006 (HENRY LEE)**

Hold a public hearing to discuss and consider a request by Tim Herriage of Jennifer's Homes, Inc. for the approval of a <u>Small Matching Grant</u> in conjunction with a request for the replacement of a roof on a <u>High Contributing Property</u> being a 0.7096-acre parcel of land identified as Lot 1-R, Block 2, Buttgen Addition, City of Rockwall, Rockwall County, Texas, zoned Single-Family 7 (SF-7) District, situated within the Old Town Rockwall (OTR) Historic District, addressed as 501 Kernodle Street, and take any action necessary.

(4) **H2024-011 (ANGELICA GUEVARA)**

Hold a public hearing to discuss and consider a request by Gary and Carol Byrd for the approval of a <u>Certificate of Appropriateness (COA)</u> for the demolition of an existing single-family home and three (3) existing accessory buildings on a <u>Medium Contributing Property</u> being a 0.2850-acre parcel of land identified as Lot 5B, Block 5, Griffith Addition, City of Rockwall, Rockwall County, Texas, zoned Single Family 7 (SF-7) District, situated within the Old Town Rockwall (OTR) Historic District, addressed as 403 E. Kaufman Street, and take any action necessary.

(V) ADJOURNMENT

The City of Historic Preservation Advisory Board (HPAB) reserves the right to adjourn into executive session at any time to discuss any matters listed on the agenda above, as authorized by Texas Local Government Code §55.071 (Consultation with City Attorney) or any other exception allowed under Chapter 551 of the Texas Local Government Code.

This facility is wheelchair accessible and accessible parking spaces are available. Request for accommodations or interpretive services must be made 48 hours prior to this meeting. Please contact the City Secretary's Office at (972) 772-6406 for further information.

I, Melanie Zavala, Planning and Zoning Coordinator for the City of Rockwall, Texas, do hereby certify that this Agenda was posted at City Hall, in a place readily accessible to the general public at all times, on <u>June 14</u>, <u>2024</u> at 5:00 PM, and remained so posted for at least 72 continuous hours preceding the scheduled time of said meeting.

I.CALL TO ORDER

Chairman Tiffany Miller brought the meeting to order at 6:00 PM. Board members present were Haydon Frasier, Sarah Freed, Alison McNeely, Ben Lewis and Steve Gaskin. Board members absent were Brandon Litton. Staff members present were Director of Planning and Zoning Ryan Miller, Senior Planner Henry Lee, Planner Bethany Ross, Planning Technician Angelica Guevara and Planning Coordinator Melanie Zavala.

II.OPEN FORUM

This is a time for anyone to address the Historic Preservation Advisory Board (HPAB) on any topic that is not already listed on the agenda for a public hearing. Per the policies of the City of Rockwall, public comments are limited to three (3) minutes out of respect for the time of other citizens. On topics raised during the OPEN FORUM, please know that the Historic Preservation Advisory Board (HPAB) is not permitted to respond to your comments during the meeting per the Texas Open Meetings Act.

Chairman Miller explained how the open forum is conducted and asked if anyone who wished to speak to come forward at this time; there being no one indicating such Chairman Miller closed the open forum.

III.CONSENT AGENDA

These agenda items are administrative in nature or include cases that meet all of the technical requirements stipulated by the Unified Development Code (UDC) and Chapter 38, Subdivisions, of the Municipal Code of Ordinances, and do <u>not</u> involve discretionary approvals.

1. Approval of Minutes for the March 21, 2024 Historic Preservation Advisory (HPAB) meeting.

Board member Freed made a motion to approve Consent Agenda. Board member Frasier seconded the motion which passed by a vote of 6-0

IV. PUBLIC HEARING ITEMS

This is a time for anyone to speak concerning their issues with a public hearing case. If you would like to speak regarding an item listed in this section, please submit a <u>Request to Address the Historic Preservation Advisory Board (HPAB)</u> (i.e. the yellow forms available at the podium or from staff). The Historic Preservation Advisory Board Chairman will call upon you to come forward at the proper time or will ask if anyone in the audience would like to speak. Please limit all comments to three (3) minutes out of respect for the time of other citizens.

2. **H2024-005 (HENRY LEE)**

Hold a public hearing to discuss and consider a request by Tim Herriage of Jennifer's Homes, Inc. for the approval of a <u>Certificate of Appropriateness (COA)</u> for the replacement of a roof on a <u>High Contributing Property</u> being a 0.7096-acre parcel of land identified as Lot 1-R, Block 2, Buttgen Addition, City of Rockwall, Rockwall County, Texas, zoned Single-Family 7 (SF-7) District, situated within the Old Town Rockwall (OTR) Historic District, addressed as 501 Kernodle Street, and take any action necessary.

Senior Planner Henry Lee provided a brief summary in regards to the request. The applicant is requesting a Certificate of Appropriateness (COA) for the replacement of the roof. Staff mailed out 32 notices to property owners and occupants within 200 feet of the subject property. At this time staff had not received any notices in regards to the request.

Chairman Miller opened the public hearing and asked if anyone who wished to speak to come forward at this time, there being no one indicating such Chairman Miller closed the Public Hearing and brought the item back for discussion or action.

Chairman Miller made a motion to table H2024-005 till next meeting on June 20th. Board member Gaskin seconded the motion which passed by a vote of 5-1. With Board Member Freed dissenting.

52 3. **H2024-006 (HENRY LEE)**

Hold a public hearing to discuss and consider a request by Tim Herriage of Jennifer's Homes, Inc. for the approval of a <u>Small Matching Grant</u> in conjunction with a request for the replacement of a roof on a *High Contributing Property* being a 0.7096-acre parcel of land identified as Lot 1-R, Block 2, Buttgen Addition, City of Rockwall, Rockwall County, Texas, zoned Single-Family 7 (SF-7) District, situated within the Old Town Rockwall (OTR) Historic District, addressed as 501 Kernodle Street, and take any action necessary.

Chairman Miller made a motion to table H2024-006 till next meeting on June 20th. Board member Gaskin seconded the motion which passed by a vote of 5-1. With Board Member Freed dissenting.

60 4. **H2024-007 (BETHANY ROSS)**

Hold a public hearing to discuss and consider a request by Fernando Hernandez on behalf of Clay Shipman for the approval of a <u>Certificate of Appropriateness (COA)</u> for exterior alterations to a fence on a <u>Medium Contributing Property</u> being a 0.4590-acre parcel of land identified as Lot B, Block 5, Farmer & Merchants Addition, City of Rockwall, Rockwall County, Texas, zoned Single Family 7 (SF-7) District, situated within the Old Town Rockwall (OTR) Historic District, addressed as 406 Williams Street, and take any action necessary.

Planner Bethany Ross provided a brief summary in regards to the request. The applicant is requesting a Certificate of Appropriateness (COA) for the purpose of constructing an 8-foot cedar fence on the west and a 4-foot rod iron fence for the remaining portion of the backyard. This will require a building permit and a COA. On may 3rd staff mailed out notices to property owners and occupants within 200 feet of the subject property. Staff at this time had not received any notices in return.

Chairman Miller opened the public hearing and asked if anyone who wished to speak to come forward at this time

Clay Shipman 742 Ridge Hollow Rd Rockwall, TX 75032

Mr. Shipman came forward and provided additional details in regards to the request.

Board member McNeely asked what the height was for the fence.

Chairman Miller asked if anyone else who wished to speak to come forward at this time, there being no one indicating such Chairman Miller closed the Public Hearing and brought the item back for discussion or action.

Board member Frasier made a motion to approve H2024-007. Board member Freed seconded the motion which passed by a vote of 6-1.

86 5. **H2024-008 (ANGELICA GUEVARA)**

Hold a public hearing to discuss and consider a request by Rebekah Barakat for the approval of a <u>Certificate of Appropriateness (COA)</u> for an addition to an existing driveway on a <u>Medium Contributing Property</u> being a 0.2800-acre parcel of land identified as Lot C, Block 2, Farmer & Merchants Addition, City of Rockwall, Rockwall County, Texas, zoned Single-Family 7 (SF-7) District, situated within the Old Town Rockwall (OTR) Historic District, addressed as 303 Williams Street, and take any action necessary.

Planning Technician Angelica Guevara provided a brief summary in regards to the request. The applicant is requesting a Certificate of Appropriateness (COA) for expanding an existing concrete driveway. Will match existing driveway. The applicant scope of work generally confirms to the guidelines. Staff mailed out notices to property owners and occupants within 200-feet of the subject property. Staff has received one (1) email in opposition of the applicants request.

Rebekah Barakat 303 Williams Street Rockwall, TX 75087

Mrs. Barakat came forward and provided additional details in regards to the request.

James Seregow 503 N. Fannin Street Rockwall, TX 75087

Mr. Seregow came forward and expressed his concerns in regards to the request.

109 Kathy Seregow
 110 503 N. Fannin Street
 111 Rockwall, TX 75087
 112

Mrs.Seregow came forward and expressed her concerns in regards to the request.

Board member Gaskin asked about the rule on the driveway

Chairman Miller asked if anyone else who wished to speak to come forward at this time, there being no one indicating such Chairman Miller closed the Public Hearing and brought the item back for discussion or action.

Chairman Miller made a motion to deny H2024-008. Board member Frasier seconded the motion to deny which passed by a vote of 6-0.

122 6. **H2024-009 (ANGELICA GUEVARA)**

Hold a public hearing to discuss and consider a request by Rebekah Barakat for the approval of a <u>Building Permit Fee Waiver</u> in conjunction with a request for an addition to an existing driveway on a <u>Medium Contributing Property</u> being a 0.2800-acre parcel of land identified as Lot C,

Block 2, Farmer & Merchants Addition, City of Rockwall, Rockwall County, Texas, zoned Single-Family 7 (SF-7) District, situated within the Old Town Rockwall (OTR) Historic District, addressed as 303 Williams Street, and take any action necessary.

Chairman Miller made a motion to deny H2024-009. Board member Freed seconded the motion to deny which passed by a vote of 6-0.

130 7. **H2024-010 (ANGELICA GUEVARA)**

Hold a public hearing to discuss and consider a request by Rebekah Barakat for the approval of a <u>Small Matching Grant</u> in conjunction with a request for an addition to an existing driveway on a <u>Medium Contributing Property</u> being a 0.2800-acre parcel of land identified as Lot C, Block 2, Farmer & Merchants Addition, City of Rockwall, Rockwall County, Texas, zoned Single-Family 7 (SF-7) District, situated within the Old Town Rockwall (OTR) Historic District, addressed as 303 Williams Street, and take any action necessary.

Chairman Miller made a motion to deny H2024-010. Board member Freed seconded the motion to deny which passed by a vote of 6-0.

V.DISCUSSION ITEMS

These items are for discussion between staff and the Historic Preservation Advisory Board (HPAB) and relate to administrative information and/or cases that will come forward for action or public hearing at a future Historic Preservation Advisory Board meeting. Public comment on these cases can take place when these items are considered for action by the Historic Preservation Advisory Board.

8. Update from Historic Preservation Officer (HPO) regarding historic projects. (RYAN MILLER)

Director of Planning and Zoning Ryan Miller indicated there are currently no ongoing historic projects.

148 VI.ADJOURNMENT

Chai	rman Miller adjourned the meeting at 6:38PM
PASS OF_	SED AND APPROVED BY THE HISTORICAL PRESERVATION ADVISORY BOARD OF THE CITY OF ROCKWALL, TEXAS, THIS THEDA'
TIFF	ANY MILLER, CHAIRMAN
ATTES	ST: MEI ANIE ZAVAI A. PI ANNING COORDINATOR



CITY OF ROCKWALL

HISTORIC PRESERVATION ADVISORY BOARD CASE MEMO

PLANNING AND ZONING DEPARTMENT

385 S. GOLIAD STREET • ROCKWALL, TX 75087

PHONE: (972) 771-7745 • EMAIL: PLANNING@ROCKWALL.COM

TO: Historic Preservation Advisory Board

DATE: June 20, 2024 **APPLICANT:** Tim Herriage

CASE NUMBER: H2024-005; Certificate of Appropriateness (COA) for 501 Kernodle Street

SUMMARY

Hold a public hearing to discuss and consider a request by Tim Herriage of Jennifer's Homes, Inc. for the approval of a <u>Certificate of Appropriateness (COA)</u> for the replacement of a roof on a <u>High Contributing Property</u> being a 0.7096-acre parcel of land identified as Lot 1-R, Block 2, Buttgen Addition, City of Rockwall, Rockwall County, Texas, zoned Single-Family 7 (SF-7) District, situated within the Old Town Rockwall (OTR) Historic District, addressed as 501 Kernodle Street, and take any action necessary.

BACKGROUND

The structure at 501 Kernodle Street was constructed in 1885 by M. H. McCoy. Mr. McCoy was a local businessman who also owned Rockwall's first hardware store and later became a prominent banker. According to the 2017 Historic Resource Survey, the house was constructed in a Modified L-Plan with Folk Victorian style influences and is classified as a High Contributing Property. According to the Rockwall Central Appraisal District (RCAD), situated on the subject property is the 2,152 SF single-family home that was constructed in 1885, two (2) covered porches -- being 176 SF and 476 SF -- constructed in 1885, a 100 SF gazebo constructed in 1980, and a 480 SF detached garage constructed in 1986. On April 21, 2022, the applicant was granted a Certificate of Appropriateness (COA) [Case No. H2022-004] for the demolition of the 176 SF porch situated on the north side of the primary structure. On June 16, 2022, the Historic Preservation Advisory Board (HPAB) approved a Certificate of



CITY OF ROCKWALL

FIGURE 1: AUGUST 10, 2012

Appropriateness (COA) [Case No. H2022-011] to allow the demolition of a greenhouse on the subject property.

PURPOSE

The applicant -- *Time Herriage* -- is requesting approval of a Certificate of Appropriateness (COA) to allow for the replacement of the roof on the existing single-family home situated on the subject property.

ADJACENT LAND USES AND ACCESS

The subject property is located at 501 Kernodle Street. The land uses adjacent to the subject property are as follows:

North:

Directly north of the subject property is Margaret Street, which is identified as a R2U (residential, two [2] lane, undivided roadway) on the Master Thoroughfare Plan contained in the OURHometown Vision 2040 Comprehensive Plan. Beyond this is a vacant 0.43-acre parcel of land (i.e. 601 Kenodle Street) zoned Single-Family 7 (SF-7) District, and identified as a Non-Contributing Property. Beyond this are the boundaries of the Old Town Rockwall (OTR) Historic District followed by several parcels of land developed with single-family homes that are zoned Single-Family 7 (SF-7) District.

South: Directly south of the subject is Williams Street, which is identified as a Minor Collector on the City's Master Thoroughfare Plan contained in the OURHometown Vision 2040 Comprehensive Plan. Beyond this are three (3) parcels of land (i.e. 306, 308, and 310 Williams Street) developed with single-family homes that are zoned Single-Family 7 (SF-7) District. 306 & 310 Williams Street are classified as Low Contributing Properties and 308 Williams Street is classified as Low Contributing Property. Beyond this is Lofland Park, which is a 1.377-acre public park.

East: Directly east of the subject property Kernodle Street, which is identified as a R2U (residential, two [2] lane, undivided roadway) on the Master Thoroughfare Plan contained in the OURHometown Vision 2040 Comprehensive Plan. Beyond this are three (3) parcels of land (i.e. 502 and 506 Kernodle Street and 501 Austin Street) developed with single-family homes. All of these properties are zoned Single-Family 7 (SF-7) District, are located within the Old Town Rockwall Historic District, and are designated as Non-Contributing Properties. Beyond this is Austin Street, which is identified as a R2U (residential, two [2] lane, undivided roadway) on the Master Thoroughfare Plan contained in the OURHometown Vision 2040 Comprehensive Plan. Beyond this is 501 Williams Street, which is zoned Single-Family 7 (SF-7) District and is classified as a Non-Contributing Property.

<u>West</u>: Directly west of the subject property are two (2) parcels of land (*i.e.* 302 and 303 N. Fannin Street) developed with single-family homes zoned Single-Family 7 (SF-7) District. 303 N. Fannin Street is classified as a Medium Contributing Property and 302 N. Fannin Street is classified as a High Contributing Property. Beyond this is N. Fannin Street, which is identified as a Minor Collector on the Master Thoroughfare Plan contained in the OURHometown Vision 2040 Comprehensive Plan. Beyond this are three (3) parcels of land (*i.e.* 405, 503 & 601 N. Fannin Street) developed with single-family homes and zoned Single-Family 7 (SF-7) District. 405 & 503 N. Fannin Street are classified as Non-Contributing Properties and 601 N. Fannin Street is classified as a High Contributing Property. Beyond this is the boundary of the Old Town Rockwall (OTR) Historic District.



FIGURE 5: LOCATION MAP

CHARACTERISTICS OF THE PROJECT

The applicant is requesting approval of a Certificate of Appropriateness (COA) to allow the replacement of the roof on the existing single-family home. Currently the two (2) story portion of the single-family home has metal roofing, the sunroom and garage have asphalt shingles, and the covered porch has roll roofing. In this case, the applicant is requesting to [1] replace the existing metal roof with a new standing seam metal roof that will closely match the color of the existing roof, [2] replace the existing asphalt shingles with new asphalt shingles, and [3] replace the roll roofing with the same standing seam material. In addition, the applicant indicated to staff that the replacement of the roll roofing with standing seam depends "... on the condition of the underlying structure, which we [i.e. the applicant] can only assess once the existing material is removed."

CONFORMANCE TO THE HISTORIC DISTRICT GUIDELINES & CITY'S CODES

According to Subsection 06.03(F), Certificate of Appropriateness (COA) for Alteration or New Construction, of Article 05, District Development Standards, of the Unified Development Code (UDC), "(t)he provisions of this ordinance [Historic Overlay (HOV) District] shall apply only to those properties ... which meet the following criteria: [1] either be a designed historical landmark or be wholly or partially located within a designated historic district, and [2] either be a contributing property as defined by Subsection B or be located within 200-feet of a contributing property." In this case, the subject property meets all of the criteria for a property that would require a Certificate of Appropriateness (COA). Specifically, it is situated wholly within the Old Town Rockwall (OTR) Historic District, is designated as a High Contributing Property, and is directly adjacent to two (2) contributing properties (i.e. 302 Margaret Street which is a High Contributing Property and 303 N. Fannin Street which is a Medium Contributing Property). In addition, Section 06, Certificate of Appropriateness (COA), of Article 11, Development Applications and Review Procedures, of the Unified Development Code (UDC) states that "(a)ny person carrying out any work that requires a building permit for exterior alteration, restoration, reconstruction, new construction, moving or demolition of a property within a historic district that is visible must first obtain a Certificate of Appropriateness (COA) from the Historic Preservation Advisory Board (HPAB)..." Based on this, the applicant's scope of work requires a Certificate of Appropriateness (COA) from the Historic Preservation Advisory Board (HPAB).

According to Section 07(D), *Building Standards*, of Appendix D, *Historic Preservation Guidelines*, of the Unified Development Code (UDC), "(r)oof materials/colors should be visually compatible and compliment the style and period of the structure. Where historically typical materials are no longer available, compatible alternatives will be allowed." In this case, the applicant is proposing to replace asphalt shingles with like and kind asphalt shingles, and upgrade the roll roofing on the covered patios with standing seam. In addition, the applicant is proposing to replace the existing metal roof with a new standing seam roof that is similar in color. Given this, the applicant's request appears to meet the intent of Section 07(D); however, a Certificate of Appropriateness (COA) request is a discretionary decision for the Historic Preservation Advisory Board (HPAB).

NOTIFICATIONS

On May 3, 2022, staff mailed 32 property owner notifications to all property owners and occupants within 200-feet of the subject property. At the time this case memo was prepared, staff had not received any notices returned regarding the applicant's request.

CONDITIONS OF APPROVAL

If the Historic Preservation Advisory Board (HPAB) chooses to approve the request for a Certificate of Occupancy (COA), staff would propose the following conditions of approval:

(1) Any construction resulting from the approval of this request shall conform to the requirements set forth by the Unified Development Code (UDC), the International Building Code (IBC), the Rockwall Municipal Code of Ordinances, city adopted engineering and fire codes and with all other applicable regulatory requirements administered and/or enforced by the state and federal government.



HISTORIC PRESERVATION ADVISORY BOARD APPLICATION

City of Rockwall Planning and Zoning Department 385 S. Goliad Street Rockwall, Texas 75087

1	STAFF USE ONLY	
	CASE NUMBER:	
	NOTE: THE APPLICATION IS NOT C THE CITY UNTIL THE PLANNING DI	
	DIRECTOR OF PLANNING:	
	DATE RECEIVED:	
	DECEMED DV.	

APPLICATION: X CERTIFICATE OF A LOCAL LANDMARK BUILDING PERMIT V SMALL MATCHING O SPECIAL DISTRICTS IS OLD TOWN ROCKW PLANNED DEVELOR SOUTHSIDE RESID DISTRICT DOWNTOWN (DT) D	EVALUATION & D WAIVER & REDUC GRANT APPLICATI ELECT APPLICABLEJ: /ALL HISTORIC (C PMENT DISTRICT ENTIAL NEIGHBO	ESIGNATION ITION PROGRAM ON ITR) DISTRICT		CONTRIBUTING STATUS [SELECT APPLICABLE]: LANDMARKED PROPERTY HIGH CONTRIBUTING PROPERTY MEDIUM CONTRIBUTING PROPERTY LOW CONTRIBUTING PROPERTY NON-CONTRIBUTING PROPERTY CURRENT LAND USE OF THE SUBJECT PROPERTY: RESIDENTIAL COMMERCIAL						
PROPERTY INFO	RMATION [P	LEASE PRINT]								
ADDRESS		Street, Rockwall, TX 75087								
SUBDIVISION	Buttgen A	Addition			LOT	1 BLOCK 1				
OWNER/APPLICA	ANT/AGENT	INFORMATION [PLEASE PR	RINT/CHEC	K THE PRIMARY CONT	ACT/ORIGINAL SIGNA	ATURES ARE REQUIRED]				
IS THE OWNER OF THE	PROPERTY THE F	PRIMARY CONTACT? X YES 1	NO A	PPLICANT(S) IS/ARE:	■ OWNER □ TEN	NANT NON-PROFIT RESIDENT				
☐ CHECK THIS BOX	IF OWNER AND	APPLICANT ARE THE SAME.		OTHER, SPECIFY:						
OWNER(S) NAME	Jennifer's Hom	es, Inc	Α	PPLICANT(S) NAME						
ADDRESS	2701 Whisperi	ng Oaks		ADDRESS						
el la Della delena	Rockwall, TX 7	5087								
PHONE	214-607.122	Y		PHONE						
E-MAIL	tim@timher	iage.com		E-MAIL						
SCOPE OF WOR		FOR EVALUATION REQ		LEASE PRINT] / CONSTRUCTION	☐ ADDITION	☐ DEMOLITION				
		RELOCATIONS	□ отн	ER, SPECIFY:						
ESTIMATED COST OF C	ONSTRUCTION/D	EMOLITION OF THE PROJECT (IF A	PPLICABLE	\$ 74,799.4	0					
FOR LOCAL LANDMARK	K EVALUATION & NT CONDITIONS, S	DESIGNATION REQUESTS INDICAT STATUS, CURRENT OR PAST USE(S	TE ANY AD	DITIONAL INFORMATI	ON YOU MAY HAVE O	ORK THAT WILL BE PERFORMED ON SITE. CONCERNING THE PROPERTY, HISTORY, OF THE INTERIOR AND EXTERIOR OF THE				
Indian season for interest commented to		nd soft spots. Remove all gutters. Re	place metal	roof sections with The	Berridge Cee-Lock Pan	el Preweathered Galvalume.				
Replace shingle po	ortion of roof with 3	0 year shingle of closest match								
Replace gutters with										
	•									
I ACKNOWLEDGE TH	HAT I HAVE REA FURTHERMORE		AT ALL IN	FORMATION CONTA		RUE AND CORRECT TO THE BEST O D BE PRESENT AT A PUBLIC HEARIN				
OWNER'S SIGNATU	IRE	N P		APPLICANT'S SIGNA	ATURE (A P				





City of Rockwall Planning & Zoning Department 385 S. Goliad Street Pagebarall Targe 75007

Rockwall, Texas 75087 (P): (972) 771-7745 (W): www.rockwall.com

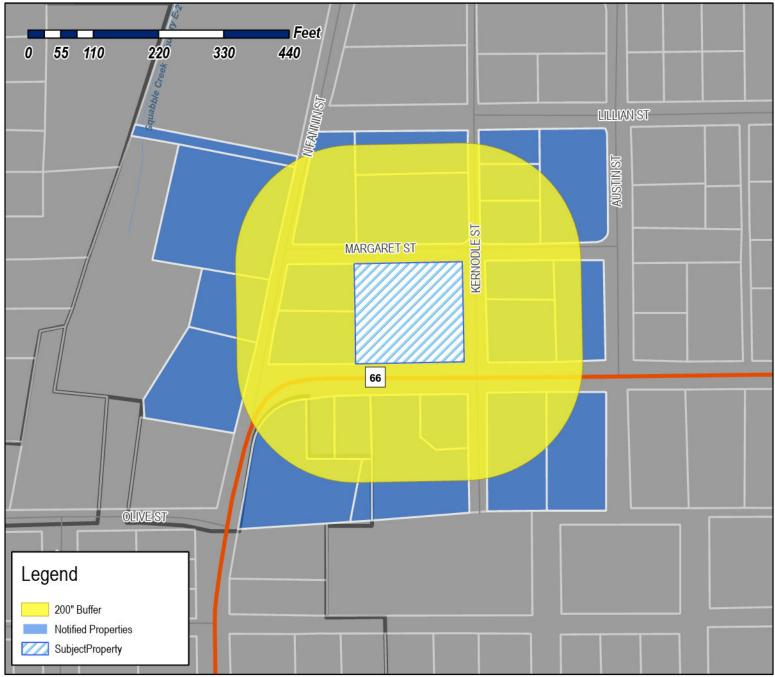
The City of Rockwall GIS maps are continually under development and therefore subject to change without notice. While we endeavor to provide timely and accurate information, we make no guarantees. The City of Rockwall makes no warranty, express or implied, including warranties of merchantability and fitness for a particular purpose. Use of the information is the sole responsibility of the user.





The City of Rockwall GIS maps are continually under development and therefore subject to change without notice. While we endeavor to provide timely and accurate information, we make no guarantees. The City of Rockwall makes no warranty, express or implied, including warranties of merchantability and fitness for a particular purpose. Use of the information is the sole responsibility of the user.





Case Number: H2024-005

Case Name: Certificate of Appropriateness for

a High Contributing property

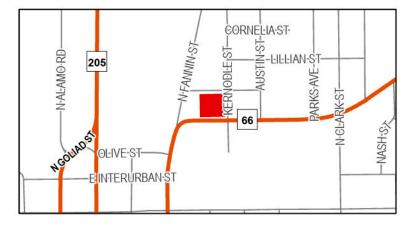
Case Type: Historic

Zoning: Single-Family 7 (SF-7) District

Case Address: 501 Kernodle Street

Date Saved: 4/25/2024

For Questions on this Case Call: (972) 771-7745



PRYOR MICA 1036 SIGNAL RIDGE PLACE ROCKWALL, TX 75032 HILLTOP ESCAPES INC 2234 RANDAS WAY ROCKWALL, TX 75087 ORTAMOND DONALD J & JANA R 301 MARGARET ST ROCKWALL, TX 75087

LOFTUS GERALDINE J 302 E MARGARET ST ROCKWALL, TX 75087 RESIDENT 303 WILLIAMS ST ROCKWALL, TX 75087 RESIDENT 304 WILLIAMS ST ROCKWALL, TX 75087

RESIDENT 306 WILLIAMS ST ROCKWALL, TX 75087 SHIPMAN CLAY AKA BUDDY CLAYTON SHIPMAN 306 WILLIAMS ST ROCKWALL, TX 75087

RESIDENT 308 FANNIN ROCKWALL, TX 75087

DEBORAH C WINES FAMILY TRUST
DEBORAH C WINES - TRUSTEE
308 WILLIAMS ST
ROCKWALL, TX 75087

PATRICIA A MAY LIVING TRUST PATRICIA A MAY - TRUSTEES 308 WILLIAMS ST ROCKWALL, TX 75087

RESIDENT 310 WILLIAMS ST ROCKWALL, TX 75087

PEREIRA ASHLE RENEE 402 WILLIAMS ST ROCKWALL, TX 75087 NICHOLSON JACQUELYN SUE AND PAUL EDWARD 405 N FANNIN STREET ROCKWALL, TX 75087

RESIDENT 406 WILLIAMS ST ROCKWALL, TX 75087

CM FANNIN I LP 4514 TRAVIS ST STE 326 DALLAS, TX 75205 RESIDENT 501 AUSTIN ST ROCKWALL, TX 75087 RESIDENT 501 KERNODLE ROCKWALL, TX 75087

HERNANDEZ BLAS MEJIA AND ANA K 502 KERNODLE STREET ROCKWALL, TX 75087 SEREGOW JAMES AND KATHLEEN 503 N FANNIN ST ROCKWALL, TX 75087 SUMBLIN BEN III ESTATE OF TONI YEAGER, GUARDIAN 504 PRESIDIO DR ROCKWALL, TX 75087

SMITH ALAN E & JUDY ROPER SMITH 506 KERNODLE ST ROCKWALL, TX 75087 JENNIFER'S HOMES INC 519 E INTERSTATE 30 #442 ROCKWALL, TX 75087 BROWN JONATHAN R & CHRISTY A 601 KERNODLE ST ROCKWALL, TX 75087

ODOM JAY L & ALISON N 601 N FANNIN ST ROCKWALL, TX 75087 GASKIN STEVE AND MICHAEL FLANARY 602 KERNODLE STREET ROCKWALL, TX 75087

LOFLAND JANA J 603 AUSTIN ST ROCKWALL, TX 75087

FUNK TED FREDRICK AND REBECCA LYNN 604 KERNODLE ROCKWALL, TX 75087 POINTER PRICE 605 NAKOMA DR ROCKWALL, TX 75087 RESIDENT 606 KERNODLE ST ROCKWALL, TX 75087 MULLINS CHRISTOPHER CHARLES AND ARYN
ELISE
607 KERNODLE ST
ROCKWALL, TX 75087

SHIPMAN CLAY 742 RIDGE HOLLOW RD HEATH, TX 75032 Property Owner and/or Resident of the City of Rockwall:

You are hereby notified that the Historic Preservation Advisory Board will consider the following application:

Case No. H2024-005: Certificate of Appropriateness for 501 Kernodle Street

Hold a public hearing to discuss and consider a request by Tim Herriage of Jennifer's Homes, Inc. for the approval of a <u>Certificate of Appropriateness (COA)</u> for the replacement of a roof on a High Contributing Property being a 0.7096-acre parcel of land identified as Lot 1-R, Block 2, Buttgen Addition, City of Rockwall, Rockwall County, Texas, zoned Single-Family 7 (SF-7) District, situated within the Old Town Rockwall (OTR) Historic District, addressed as 501 Kernodle Street, and take any action necessary.

For the purpose of considering the effects of such a request, the Historic Preservation Advisory Board will hold a public hearing on <u>Thursday, May 16, 2024 at 6:00</u> <u>PM</u>. This hearing will be held in the City Council Chambers at City Hall, 385 S. Goliad Street.

As an interested property owner, you are invited to attend these meetings. If you prefer to express your thoughts in writing please return the form to:

Henry Lee

Rockwall Planning and Zoning Dept. 385 S. Goliad Street Rockwall, TX 75087

You may also email your comments to the Planning Department at planning@rockwall.com. If you choose to email the Planning Department please include your name and address for identification purposes.

Your comments must be received by <u>Thursday, May 16, 2024 at 4:00 PM</u> to ensure they are included in the information provided to the Historic Preservation Advisory Board.

Sincerely,

Ryan Miller, AICP Director of Planning & Zoning

PLEASE RETURN THE BELOW FORM
Case No. H2024-005: Certificate of Appropriateness for 501 Kernodle Street
Please place a check mark on the appropriate line below:
☐ I am in favor of the request for the reasons listed below.
☐ I am opposed to the request for the reasons listed below.
Name:
Address

<u>Tex. Loc. Gov. Code, Sec. 211.006 (d)</u> If a proposed change to a regulation or boundary is protested in accordance with this subsection, the proposed change must receive, in order to take effect, the affirmative vote of at least three-fourths of all members of the governing body. The protest must be written and signed by the owners of at least 20 percent of either: (1) the area of the lots or land covered by the proposed change; or (2) the area of the lots or land immediately adjoining the area covered by the proposed change and extending 200 feet from that area.

PLEASE SEE LOCATION MAP OF SUBJECT PROPERTY ON THE BACK OF THIS NOTICE

PURNELL ROOFING

3916 Cameron Ln Rockwall, TX 75087

Insured:

JENNIFER'S HOMES

Property:

501 KERNODLE ST

ROCKWALL, TX 75087

Estimator:

Nathan Purnell

Business:

(214) 236-6382

E-mail:

nathan@purnellroofingllc.

com

Claim Number: ARAH-00000638

Policy Number:

Type of Loss: Hail

Date of Loss: Date Inspected: 6/11/2023 9:54 AM

Date Received:

Date Entered:

11/7/2023 9:53 AM

Price List:

TXDF8X_NOV23

Restoration/Service/Remodel

Estimate:

JENNIFERSHOMES



3916 Cameron Ln Rockwall, TX 75087

JENNIFERSHOMES

Laminate Roof Removal

QUANTITY	UNIT	TAX	RCV	AGE/LIFE	COND.	DEP %	DEPREC.	ACV
1. Tear off, haul and dispose of comp. shingles - Laminated								
21.65 SQ	61.89	0.00	1,339.92	0/30 yrs	Avg.	NA	(0.00)	1,339.92
The laminate roof totals 21.65 squa	ares. See roof re	eport.						
Totals: Laminate Roof Removal		0.00	1,339.92				0.00	1,339.92

Metal Shake Roof Removal

QUANTIT	Y UNIT	TAX	RCV	AGE/LIFE	COND.	DEP %	DEPREC.	ACV
2. Remove Aluminum shake/s	slate - ridge or hip	- mill finish						
187.62 LF	3.46	0.00	649.17	0/75 yrs	Avg.	NA	(0.00)	649.17
3. Remove Aluminum shake/	slate - including fe	elt - mill finish						
25.50 SC	Q 92.83	0.00	2,367.17	0/75 yrs	Avg.	NA	(0.00)	2,367.17
The metal shake roof is 25.5 s	quares. See roof re	eport.						
4. Remove Aluminum shingle	e/shake valley flas	shing	*					
68.17 LH	F 0.66	0.00	44.99	0/75 yrs	Avg.	NA	(0.00)	44.99
5. Remove Aluminum sidewa	all/endwall flashin	g - mill finish						
42.00 LH	F 0.65	0.00	27.30	0/75 yrs	Avg.	NA	(0.00)	27.30
187.62 LF 3.46 0.00 649.17 0/75 yrs Avg. NA (0.00) 649.17 3. Remove Aluminum shake/slate - including felt - mill finish 25.50 SQ 92.83 0.00 2,367.17 0/75 yrs Avg. NA (0.00) 2,367.17 The metal shake roof is 25.5 squares. See roof report. 4. Remove Aluminum shingle/shake valley flashing 68.17 LF 0.66 0.00 44.99 0/75 yrs Avg. NA (0.00) 44.99 5. Remove Aluminum sidewall/endwall flashing - mill finish 42.00 LF 0.65 0.00 27.30 0/75 yrs Avg. NA (0.00) 27.30 6. Remove Aluminum rake/gable edge trim - mill finish 50.00 LF 0.65 0.00 32.50 0/75 yrs Avg. NA (0.00) 32.50 7. Remove Additional charge for steep roof - 10/12 - 12/12 slope								
50.00 LI	F 0.65	0.00	32.50	0/75 yrs	Avg.	NA	(0.00)	32.50
7. Remove Additional charge	for steep roof - 10	0/12 - 12/12 sl	ope					
25.50 SC	Q 24.20	0.00	617.10	0/NA	Avg.	NA	(0.00)	617.10
Totals: Metal Shake Roof R	Removal	0.00	3,738.23				0.00	3,738.23

Coated Mod Bit Roof Removal

Q	UANTITY	UNIT	TAX	RCV	AGE/LIFE	COND.	DEP %	DEPREC.	ACV	
8. Tear off, haul and dispose of modified bitumen roofing										
	5.61 SQ	55.80	0.00	313.04	0/20 yrs	Avg.	NA	(0.00)	313.04	
The mod bit roof is	5.61 squares. Se	ee roof report.								
Totals: Coated Mo	od Bit Roof Re	moval	0.00	313.04				0.00	313.04	

Gazebo Metal Shake Roof Removal

PURNELL ROOFING

3916 Cameron Ln Rockwall, TX 75087

QUANTITY	UNIT	TAX	RCV	AGE/LIFE	COND.	DEP %	DEPREC.	ACV			
10. Remove Aluminum shake/slate - including felt - mill finish											
77.75 LF	3.46	0.00	269.02	0/75 yrs	Avg.	NA	(0.00)	269.02			
1.92 SQ	92.83	0.00	178.23	0/75 yrs	Avg.	NA	(0.00)	178.23			
11. Remove Additional charge f	or steep roof grea	ater than 12/12	slope								
1.92 SQ	30.04	0.00	57.68	0/NA	Avg.	NA	(0.00)	57.68			
Totals: Gazebo Metal Shake F Removal	Roof	0.00	504.93				0.00	504.93			

Standing Seam Roof Replacement

12.	QUANTITY	UNIT							
12.		UIVII	TAX	RCV	AGE/LIFE	COND.	DEP %	DEPREC.	ACV
	Roofing felt - 15 lb.								
	55.24 SQ	35.92	40.01	2,024.23	0/20 yrs	Avg.	0%	(0.00)	2,024.23
13.	Remove Drip edge/gutter apron								
	708.08 LF	0.36	0.00	254.91	0/35 yrs	Avg.	NA	(0.00)	254.91
14.	Valley metal - (W) profile								
	81.83 LF	7.12	22.41	605.04	0/35 yrs	Avg.	0%	(0.00)	605.04
15.	Standing seam metal roofing								
	5,524.00 SF	8.91	1,877.61	51,096.45	0/75 yrs	Avg.	0%	(0.00)	51,096.45
16.	Hip / Ridge cap - metal roofing								
	351.33 LF	6.54	84.06	2,381.76	0/75 yrs	Avg.	0%	(0.00)	2,381.76
17.	Eave trim for metal roofing - 29	gauge							
	549.83 LF	3.72	64.41	2,109.78	0/75 yrs	Avg.	0%	(0.00)	2,109.78
18.	Aluminum rake/gable edge trim	- mill finisł	1						
	191.00 LF	5.29	26.00	1,036.39	0/75 yrs	Avg.	0%	(0.00)	1,036.39
19.	Neoprene pipe jack flashing for	metal roofin	ng						
	10.00 EA	64.62	24.82	671.02	0/75 yrs	Avg.	0%	(0.00)	671.02
20.	Flat roof exhaust vent / cap - go								
	4.00 EA	81.61	8.91	335.35	0/35 yrs	Avg.	0%	(0.00)	335.35
21.	R&R Flashing, 14" wide								
	23.00 LF	5.41	3.85	128.28	0/35 yrs	Avg.	0%	(0.00)	128.28
22.	Roof vent - turtle type - Metal								
	2.00 EA	68.52	3.80	140.84	0/35 yrs	Avg.	0%	(0.00)	140.84
23.	Step flashing								
	128.50 LF	10.60	20.88	1,382.98	0/35 yrs	Avg.	0%	(0.00)	1,382.98
24.	R&R Chimney flashing - average								
	1.00 EA	455.44	8.38	463.82	0/35 yrs	Avg.	0%	(0.00)	463.82
25.	R&R Chimney flashing - small								
	2.00 EA	354.34	9.42	718.10	0/35 yrs	Avg.	0%	(0.00)	718.10
26.	Additional charge for steep roof		•						
	25.50 SQ	75.11	0.00	1,915.31	0/NA	Avg.	0%	(0.00)	1,915.31
NN	IFERSHOMES						11/	7/2023	Page:

3916 Cameron Ln PURNELL ROOFING

PURNELL ROOFING

Rockwall, TX 75087

CONTINUED - Standing Seam Roof Replacement

	QUANTITY	UNIT	TAX	RCV	AGE/LIFE	COND.	DEP %	DEPREC.	ACV		
27. Additional charge for steep roof greater than 12/12 slope											
	1.92 SQ	94.98	0.00	182.36	0/NA	Avg.	0%	(0.00)	182.36		
Totals: Standing Replacement	Seam Roof		2,194.56	65,446.62				0.00	65,446.62		

Rear Elevation

QUANTITY	UNIT	TAX	RCV	AGE/LIFE	COND.	DEP %	DEPREC.	ACV
28. Seal & paint wood siding								
80.00 SF	2.42	3.43	197.03	0/15 yrs	Avg.	0%	(0.00)	197.03
29. Mask and prep for paint - plas	tic, paper, tape	(per LF)						
48.00 LF	1.84	1.07	89.39	0/15 yrs	Avg.	0%	(0.00)	89.39
30. R&R Overhead door panel - 1	3' to 18'							
2.00 EA	626.11	76.48	1,328.70	0/35 yrs	Avg.	0%	(0.00)	1,328.70
31. Patio/pool Enclosure - Rescre-	en							
204.00 SF	1.91	8.08	397.72	0/40 yrs	Avg.	0%	(0.00)	397.72
32. Scrape the surface area & prep	o for paint							
$80.00\mathrm{SF}$	0.89	0.07	71.27	0/15 yrs	Avg.	0%	(0.00)	71.27
33. Clean overhead door & hardw	are							
1.00 EA	60.63	5.02	65.65	0/NA	Avg.	0%	(0.00)	65.65
34. Paint overhead door - 2 coats	(per side)							
1.00 EA	155.09	3.97	159.06	0/15 yrs	Avg.	0%	(0.00)	159.06
35. Seal & paint single garage doo	or opening & tr	rim						
1.00 EA	137.97	0.80	138.77	0/15 yrs	Avg.	0%	(0.00)	138.77
Totals: Rear Elevation		98.92	2,447.59				0.00	2,447.59

Debris Removal

	QUANTITY	UNIT	TAX	RCV	AGE/LIFE	COND.	DEP %	DEPREC.	ACV		
36. Dumpster load - Approx. 12 yards, 1-3 tons of debris											
	1.00 EA	385.50	0.00	385.50	0/NA	Avg.	NA	(0.00)	385.50		
37. Dumpster load - Approx. 30 yards, 5-7 tons of debris											
	1.00 EA	623.57	0.00	623.57	0/NA	Avg.	NA	(0.00)	623.57		

JENNIFERSHOMES 11/7/2023 Page: 4

PURNELL ROOFING

3916 Cameron Ln Rockwall, TX 75087

CONTINUED - Debris Removal

QUANTITY	UNIT TA	K RCV	AGE/LIFE	COND.	DEP %	DEPREC.	ACV
Totals: Debris Removal	0.00	1,009.07				0.00	1,009.07
Line Item Totals: JENNIFERSHOMES	2,293.48	74,799.40				0.00	74,799.40

[%] - Indicates that depreciate by percent was used for this item

[M] - Indicates that the depreciation percentage was limited by the maximum allowable depreciation for this item

JENNIFERSHOMES

11/7/2023

Page: 5

PURNELL ROOFING

3916 Cameron Ln Rockwall, TX 75087

Summary for Dwelling

Line Item Total	72,505.92
Material Sales Tax	2,288.46
Cleaning Mtl Tax	0.02
Subtotal	74,794.40
Cleaning Sales Tax	5.00
Replacement Cost Value	\$74,799.40
Net Claim	\$74,799.40

Nathan Purnell

Berridge Cee-Lock Panel

STANDING SEAM SYSTEM





The Berridge Cee-Lock Panel is an architectural metal standing seam panel that incorporates an integral snap-lock seam and an optional patented vinyl weatherseal.

Materials

24 and 22 Gauge Steel 0.032 Aluminum

Specifications

Uses: Roof, Fascia Coverage: 16 ½" or 11 ½"**

Finishes: Smooth, optional striations

Fasteners: Concealed Applications: Solid sheathing Seam: 1½" snap-lock seam

Optional: Extruded vinyl weatherseal*

11½" (38 mm) Snap-Lock Seam* (with optional Vinyl Weatherseal: US Patent No. 4641475) 11½" Coverage (292 mm)** Snap-Lock Seam* (with optional Vinyl Weatherseal: US Patent No. 4641475)

Installation

- Panel is available from the factory in continuous lengths to a maximum of 40'
- 16½" profile may be site formed in continuous lengths with the Berridge CL-21 Roll Former
- 11½" profile may be site formed in continuous lengths with the Berridge CL-16 Roll Former
- Continuous Cee-Rib available with steel for higher uplift resistance
- Use Stainless Steel Cee-Lock Clip with Aluminum panels

Note:

- * Vinyl weatherseal required for watertight warranties
- ** Contact BMC for material availability. Not available with striations.

Pictured Above
Project: Childsafe
General Contractor: Guido Construction
Installing Contractor: Turner Roofing Company
Color: Charcoal Grey

All information subject to change without notice. See website for details, specifications and Watertightness Warranty requirements.

© Berridge Manufacturing Company 2023 • (800) 669-0009 • www.Berridge.com

BERRIDGE CEE-LOCK PANEL TESTING AND CERTIFICATION SUMMARY CHART

CATEGORY		CHARACTERISTIC	TEST METHOD	PURPOSE	RESULT
PERFORMANCE	0	Underwriters Laboratories	UL 580/UL 1897	Test method to determine uplift resistance of roof assemblies	See Load Chart on Berridge website
TEII OHIIANOE	•	Uplift Resistance	ASTM E-1592	Test method to determine uplift resistance of open framing systems	See Load Chart on Berridge website
		Room Fire Performance	UL 790	Test methods for fire tests of roof coverings	Class A Rating
FIRE	•	Room Fire Performance	UL 263	Fire tests of building construction and materials	Design Numbers: P225, P227, P230, P237, P250, P259, P508, P510, P512, P514, P518, P701, P711, P713, P717, P719, P720, P722, P723, P726, P731, P732, P734, P801, P815, P819, & P824
ENVIRONMENTAL		Impact Resistance	UL 2218	Impact resistance of prepared roof coverings	Class 4 Rating
AIR AND MOISTURE	-	Water Penetration	ASTM E-1646 ASTM E-331	Test method for water penetration of metal roofs by uniform static air pressure difference	No Leakage at 6.24 PSF Pressure Differential
	•	Air Leakage	ASTM E-1680 ASTM E-283	Test method for rate of air leakage through exterior metal roofs	Less than 0.01 CFM at 6.24 PSF Pressure Differential
	0	Florida Product Approval	TAS 125	Local and state approval of products and systems for compliance with the structural requirements of the Florida Building Code	FL #14210.1 (24 GA - Purlins) FL #11269.1 (24 GA - Plywood) FL #11269.2 (24 GA or 22 GA - Steel Deck) FL #11269.3 (0.032 AL - Plywood) FL #11269.4 (0.032 AL - Steel Deck) FL #14210.2 (22 GA - Purlins) FL #11241.2 HVHZ (22 GA - Steel Deck) FL #11241.1 HVHZ (24 GA - Plywood)
ROOF LISTINGS	٥	Underwriters Laboratories	UL 580 Uplift Class 90	Standard for Tests for Uplift Resistance of Roof Assemblies	Construction No. 334 (24 GA - Open Framing) Construction No. 381 (24 GA - Steel Deck) Construction No. 404 (24 GA - Plywood) Construction No. 474 (24 GA - OSB) Construction No. 689 (0.032 AL - Steel Deck) Construction No. 690 (0.032 AL - Plywood)
	•	Miami Dade	TAS 125 FMG 4471	Miami Dade County approval of building products directly related to the structural wind resistance	NOA #17-0808.04 (24 GA - Plywood) NOA #21.1213.02 (22 GA - Metal Deck)
		TDI Listed	UL 580 ASTM E-1592	Texas Department of Insurance Listing for wind capacities	RC-203 (22 GA - Purlins) RC-210 (22 GA - Steel Deck) RC-209 (24 GA - Plywood) RC-482 (0.032 AL - Steel Deck or Plywood)
	•	ICC-ES	UL 580	Capacity report by the International Code Counsel	ESR-3486 (24 GA - Plywood)

■ - Steel only □ - Steel and Aluminum
For further details please visit www.berridge.com



2610 Harry Wurzbach Road San Antonio, TX 78209 (800) 669-0009 www.Berridge.com



Standard Colors



Premium Colors

Premium colors require a nominal surcharge.



Award Blue



Metallic Colors

Champagne



Copper-Cote™



Antique Copper-Cote

Natural Metal Finish

Acrylic-Coated Galvalume® is a coated sheet product that combines the corrosion resistance of Galvalume® steel sheet with a clear, organic resin $applied \,to\,the\,top\,side\,and\,bottom$ side of Galvalume® substrate.



Acrylic-Coated Galvalume®



Zinc-Cote™



Lead-Cote™



Preweathered Galvalume®

Print Pattern Finishes

Consult BMC on print pattern pricing and availability.



COR-TEN AZP® Raw



Honey Walnut

Rosewood **Boston Cherry**

BERRIDGE STOCK AVAILABILITY AND COLOR DETAILS

S - Stock Color

N - Non-Stocking Color

N/A - Not Available

Oten dend Oelene	24 G	24 Gauge		auge*	0.032 Aluminum*		0.040 Aluminum*		0.0	F14	CDI
Standard Colors	48"	42"	48"	42"	48"	42"	48"	42"	SR	EM	SRI
Aged Bronze	S	S	S	N	N	N	N	N	0.31	0.85	31
Almond	S	S	S	N	N	N	N	N	0.65	0.86	77
Bristol Blue	S	S	N	N	N	N	N	N	0.33	0.85	33
Buckskin	S	S	S	N	N	N	N	N	0.43	0.83	46
Burgundy	S	S	N	N	N	N	N	N	0.32	0.84	32
Charcoal Grey	S	S	S	S	N	N	N	N	0.29	0.84	28
Cityscape	S	S	S	S	N	N	N	N	0.48	0.85	54
Colonial Red	S	S	N	N	N	N	N	N	0.35	0.83	35
Copper Brown	S	S	N	N	N	N	N	N	0.32	0.85	32
Dark Bronze	S	S	S	S	N	N	N	N	0.28	0.85	27
Deep Red	S	S	N	N	N	N	N	N	0.41	0.84	44
Evergreen	S	S	N	N	N	N	N	N	0.30	0.83	29
Forest Green	S	S	S	N	N	N	N	N	0.30	0.83	29
Hartford Green	S	S	N	N	N	N	N	N	0.27	0.83	25
Hemlock Green	S	S	N	N	N	N	N	N	0.31	0.84	31
Matte Black	S	S	S	S	N	N	N	N	0.26	0.83	24
Medium Bronze	S	S	S	S	N	N	N	N	0.31	0.85	31
Parchment	S	S	S	N	N	N	N	N	0.60	0.85	71
Patina Green	S	S	N	N	N	N	N	N	0.34	0.85	35
Royal Blue	S	S	N	N	N	N	N	N	0.27	0.85	26
Shasta White	S	S	S	N	N	N	N	N	0.61	0.85	73
Sierra Tan	S	S	S	N	N	N	N	N	0.39	0.85	42
Teal Green	S	S	N	N	N	N	N	N	0.26	0.84	25
Terra - Cotta	S	S	N	N	N	N	N	N	0.36	0.84	38
Zinc Grey	S	S	S	S	N	N	N	N	0.39	0.85	42
Acrylic-Coated Galvalume®	S	S	S	S	N/A	N/A	N/A	N/A	0.67	0.20	59
Premium Colors*											
Award Blue	S	S	N	N	N	N	N	N	0.17	0.83	11
Natural White	S	S	N	N	N	N	N	N	0.71	0.85	86
Metallic Colors*											
Antique Copper-Cote	S	S	N	N	N	N	N	N	0.33	0.84	34
Champagne	S	S	N	N	N	N	N	N	0.40	0.85	43
Copper-Cote™	S	S	N	N	N	N	N	N	0.51	0.85	59
Lead-Cote™	S	S	N	N	N	N	N	N	0.36	0.86	38
Preweathered Galvalume®	S	S	N	N	N	N	N	N	0.40	0.85	43
Zinc-Cote™	S	S	N	N	N	N	N	N	0.53	0.83	59
Print Pattern Finishes**											
COR-TEN AZP® Raw	S	N	N	N	N/A	N/A	N/A	N/A	0.32	0.89	34
Walnut	S	N	N	N	N/A	N/A	N/A	N/A	-	-	-
Honey Walnut	S	N	N	N	N/A	N/A	N/A	N/A	-	-	-
Rosewood	S	N	N	N	N/A	N/A	N/A	N/A	-	-	-
Boston Cherry	S	N	N	N	N/A	N/A	N/A	N/A	-	-	-

Testing results for Kynar 500° or Hylar 5000° PVDF Resin-Based Color Finishes coil coating applications:

- Specular Gloss: (ASTM D-523) Low and medium gloss only
- Color Uniformity: (ASTM D-2244) Color controlled both instrumentally and visually
- Dry Film Thickness: (ASTM D-7091, ASTM D-1005, NCCA 11-13, 11-14, 11-15) Primer 0.20 \pm 0.05 mil, topcoat 0.75 \pm 0.05 mil
- Hardness: (ASTM D-3363, NCCA 11-12, Eagle Turquoise Pencils) HB Minimum
- Adhesion (X-Cut): (ASTM D-3359) No adhesion loss
- Adhesion (Crosshatch): (ASTM D-3359) No adhesion loss
- Abrasion Coefficient: (ASTM D-968) 100 liters/mil topcoat
- Direct Impact Flexibility: (ASTM D-2794, Gardner Impact Tester, 1/10" Distortion) Excellent, no removal
- Reverse Impact Flexibility: (NCCA Spec. 11, ASTM D-2794, Gardner Impact Tester, 5/8" ball Impact force in inch pounds equal to metal thickness) Excellent, no cracking or loss of adhesion
- Formability: (ASTM D-4145, 180° T-Bend on 1/8 Mandrel) No cracks or loss of adhesion
- Erosion: (20 years, 45° South Florida) Maximum 15% loss
- Humidity Resistance: (ASTM D-2247) Passes 2000 hours on Galvalume® and 4000 hours on Aluminum
- Acid Resistance: (ASTM D-1308, Proc. 3.1.1, 10% Sulfuric Acid spot test, 24 hour exposure) Excellent, no effect
- Salt Spray Resistance: (ASTM B-117) Passes 2000 hours on Galvalume* and 4000 hours on Aluminum
- Alkali Resistance: (ASTM D-1308, Proc. 5.2, 10% Sodium Hydroxide, 24 hour exposure) Excellent, no effect
- Detergent Resistance: (ASTM D-2248, 72 hours immersion in 3% solution at 100°F) Excellent, no effect
- Resistance to Acid Pollutants: (ASTM D 1308 Proc. 3.1.1, 24 hour exposure 10% HNO³ vapors) Excellent, no effect
- Weathering Color Retention: (ASTM D-2244, 20 years, 45° South Florida) Maximum 5 NBS units color change
- Weathering Chalk Resistance: (ASTM D-4214, 20 years, 45° South Florida) Not worse than No. 8 rating

Notes:

- . ASTM American Society for Testing Materials
- 2. NCCA National Coil Coating Association
- 3. Galvalume® is 55% Aluminum-Zinc alloy coated sheet steel and is a registered trademark of BIEC International Inc.
- 4. Kynar 500° is a registered trademark belonging to Arkema,
- Hylar 5000° is a registered trademark belonging to Solvay Solexis, Inc.
- Stock Color; Not subject to a minimum order
- Non-Stock Color; Subject to inventory on hand; 4,500 sf minimum order for 22 Gauge and 0.032 & 0.040 Aluminum

A Not Available

- Consult BMC on product availability. Premium and Metallic finishes are subject to a nominal surcharge, contact BMC for additional information. Consult Berridge on pricing and availability for Print Pattern
 - Finishes.

BMC SAN ANTONIO

6515 Fratt Rd. San Antonio, TX 78218 (210) 650-3050 Fax (210) 650-0379

BMC PHOENIX

5717 W. Washington St. Phoenix, AZ 85043 (602) 385-1237 Fax (210) 650-0379

BMC HOUSTON

1720 Maury St. Houston, TX 77026 (713) 223-4971 Fax (210) 650-0379

BMC ATLANTA

2610 Harry Wurzbach Road

San Antonio, TX 78209

(210) 650-3050

Fax (210) 650-0379

319 Lee Industrial Blvd. Austell, GA 30168 (770) 941-5141 Fax (210) 650-0379

CORPORATE & SALES HEADQUARTERS

BMC DALLAS

2015 California Crossing Dallas, TX 75220 (972) 506-8496 Fax (210) 650-0379

BMC OKLAHOMA CITY

1400 Exchange Ave. Oklahoma City, OK 73108 (405) 248-7404 Fax (210) 650-0379

BMC DENVER

7505 E. 41st Ave. Denver, CO 80216 (303) 322-3703 Fax (210) 650-0379

BMC KANSAS CITY

MANUFACTURING FACILITY

1235 Southwest Blvd. Kansas City, KS 66103 (913) 227-0855 Fax (210) 650-0379

2201 Rudeloff Road Seguin, TX 78155 (830) 401-5200 Fax (210) 650-0379

BMC CHICAGO

1175 Carolina Dr. W. Chicago, IL 60185 (630) 231-7495 Fax (210) 650-0379

BERRIDGE CALIFORNIA SALES CORPORATION***

8442 Sultana Ave. Fontana, CA 92335 (562) 402-2081 Fax (210) 650-0379

*** Berridge California and Florida Sales Corporations are separate entities from Berridge Manufacturing Company.

BERRIDGE FLORIDA SALES CORPORATION***

8802 Venture Cove Tampa, FL 33637 (813) 335-4505 Fax (210) 650-0379



WWW.BERRIDGE.COM













CITY OF ROCKWALL

HISTORIC PRESERVATION ADVISORY BOARD CASE MEMO

PLANNING AND ZONING DEPARTMENT

385 S. GOLIAD STREET • ROCKWALL, TX 75087 PHONE: (972) 771-7745 • EMAIL: PLANNING@ROCKWALL.COM

TO: Historic Preservation Advisory Board

DATE: June 20, 2024 **APPLICANT:** Tim Herriage

CASE NUMBER: H2024-006; Small Matching Grant for 501 Kernodle Street

On April 17, 2024, staff received applications for a Certificate of Appropriateness (COA) [Case No. H2024-005] and a Small Matching Grant [Case No. H2024-006] from the property owner -- Tim Herriage -- for the purpose of replacing the roof on the existing single-family home situated on the subject property. The subject property is located at 501 Kernodle Street and is designated as a High-Contributing Property. According to Section 08, Small Matching Grants, of Article 11, Development Applications and Review Procedures, of the Unified Development Code (UDC), residential properties located within the Old Town Rockwall (OTR) Historic District or the Southside Residential Neighborhood Overlay (SRO) District that are Contributing (i.e. High, Medium, or Low Contributing) shall be eligible for a total grant amount up to \$1,000.00. In this case, the subject property is located within the Old Town Rockwall (OTR) District and is classified as a High-Contributing Property. The project includes improvements that will be visible from the street. More specifically, the applicant is requesting to [1] replace the existing metal roof with a new standing seam metal roof that will closely match the color of the existing roof, [2] replace the existing asphalt shingles with new asphalt shingles, and [3] replace the roll roofing with the same standing seam material. Based on the applicant's scope of work, the property is eligible for matching funds. The total valuation of the project provided by the applicant is \$74,799.40, which makes the project eligible for a Small Matching Grant of up to \$1,000.00; however, approval of this request is discretionary decision for the Historic Preservation Advisory Board (HPAB). To date, the Historic Preservation Advisory Board (HPAB) has approved three (3) Small Matching Grants for FY2024; however, only two (2) of these Small Matching Grants are eligible for the program (i.e. one [1] of the Small Matching Grants was revoked due to be work being done not in accordance to the approved building permit). Should this request be approved, the Small Matching Grants Fund would be reduced to \$2,500.00.



HISTORIC PRESERVATION ADVISORY BOARD APPLICATION

City of Rockwall Planning and Zoning Department 385 S. Goliad Street Rockwall, Texas 75087

STAFF USE ONLY	
CASE NUMBER:	
<u>NOTE:</u> THE APPLICATION IS NOT CO THE CITY UNTIL THE PLANNING DIR	
DIRECTOR OF PLANNING:	
DATE RECEIVED:	
RECEIVED BY:	

APPLICATION: CERTIFICATE OF A LOCAL LANDMARK BUILDING PERMIT SMALL MATCHING O SPECIAL DISTRICTS IS OLD TOWN ROCKW PLANNED DEVELOR SOUTHSIDE RESID DISTRICT DOWNTOWN (DT) L	CONTRIBUTING STATUS [SELECT APPLICABLE]: LANDMARKED PROPERTY SHIGH CONTRIBUTING PROPERTY MEDIUM CONTRIBUTING PROPERTY LOW CONTRIBUTING PROPERTY NON-CONTRIBUTING PROPERTY CURRENT LAND USE OF THE SUBJECT PROPERTY: COMMERCIAL					
PROPERTY INFO	RMATION [PLEASE PRINT]	Start Charles And a start of the Start One of				
ADDRESS	501 Kernodle Street, Rockwall, TX 75087					
SUBDIVISION	Buttgen Addition		LOT	1	BLOCK	1
	ANT/AGENT INFORMATION [PLEASE PRINT/CI	HECK THE PRIMARY C			-	RESIDENT
☐ CHECK THIS BOX	IF OWNER AND APPLICANT ARE THE SAME.	OTHER, SPECI	FY:			
OWNER(S) NAME	Jennifer's Homes, Inc	APPLICANT(S) NA	ME			
ADDRESS	2701 Whispering Oaks	ADDRE	SS .			
all deliberates and the second	Rockwall, TX 75087					
PHONE	214-607.1227	PHC	NE .			
E-MAIL	tim@timherriage.com	E-M	AIL			
SCOPE OF WOR		[PLEASE PRINT] NEW CONSTRUCTION OTHER, SPECIFY:	☐ ADDITION	Γ	DEMOLITION	
ESTIMATED COST OF C	CONSTRUCTION/DEMOLITION OF THE PROJECT (IF APPLICA	ABLE): \$ 74,79	9.40			
FOR LOCAL LANDMARI SIGNIFICANCE, PRESEI	N. IN THE SPACE PROVIDED BELOW OR ON A SEPARATE S K EVALUATION & DESIGNATION REQUESTS INDICATE AN NT CONDITIONS, STATUS, CURRENT OR PAST USE(S), ETC TTED WITH THIS APPLICATION.	ADDITIONAL INFORM	ATION YOU MAY I	HAVE CONCERNING	G THE PROPER	RTY, HISTORY,
Remove entire roof.	Repair decking and soft spots. Remove all gutters. Replace r	metal roof sections with 1	he Berridge Cee-Lo	ock Panel Preweathe	ered Galvalume.	
Replace shingle po	ortion of roof with 30 year shingle of closest match					
Replace gutters with	n white gutters					
	ICANT STATEMENT (ORIGINAL SIGNATURES REC					

I ACKNOWLEDGE THAT I HAVE READ THIS APPLICATION AND THAT ALL INFORMATION CONTAINED HEREIN IS TRUE AND CORRECT TO THE BEST OF MY KNOWLEDGE. FURTHERMORE, I UNDERSTAND THAT IT IS MECESSARY FOR ME OR A REPRESENTATIVE TO BE PRESENT AT A PUBLIC HEARING

FOR THIS CASE TO BE APPROVED.

OWNER'S SIGNATURE

APPLICANT'S SIGNATURE





City of Rockwall Planning & Zoning Department 385 S. Goliad Street Rockwall, Texas 75087

(P): (972) 771-7745 (W): www.rockwall.com


The City of Rockwall GIS maps are continually under development and therefore subject to change without notice. While we endeavor to provide timely and accurate information, we make no guarantees. The City of Rockwall makes no warranty, express or implied, including warranties of merchantability and fitness for a particular purpose. Use of the information is the sole responsibility of the user.





The City of Rockwall GIS maps are continually under development and therefore subject to change without notice. While we endeavor to provide timely and accurate information, we make no guarantees. The City of Rockwall makes no warranty, express or implied, including warranties of merchantability and fitness for a particular purpose. Use of the information is the sole responsibility of the user.





Case Number: H2024-006

Case Name: Small Matching Grant for

a High Contributing property

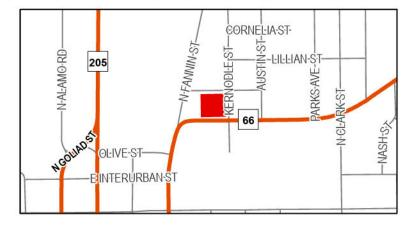
Case Type: Historic

Zoning: Single-Family 7 (SF-7) District

Case Address: 501 Kernodle Street

Date Saved: 5/2/2024

For Questions on this Case Call: (972) 771-7745



PRYOR MICA 1036 SIGNAL RIDGE PLACE ROCKWALL, TX 75032 HILLTOP ESCAPES INC 2234 RANDAS WAY ROCKWALL, TX 75087 ORTAMOND DONALD J & JANA R 301 MARGARET ST ROCKWALL, TX 75087

LOFTUS GERALDINE J 302 E MARGARET ST ROCKWALL, TX 75087 RESIDENT 303 WILLIAMS ST ROCKWALL, TX 75087 RESIDENT 304 WILLIAMS ST ROCKWALL, TX 75087

RESIDENT 306 WILLIAMS ST ROCKWALL, TX 75087 SHIPMAN CLAY AKA BUDDY CLAYTON SHIPMAN 306 WILLIAMS ST ROCKWALL, TX 75087

RESIDENT 308 FANNIN ROCKWALL, TX 75087

DEBORAH C WINES FAMILY TRUST
DEBORAH C WINES - TRUSTEE
308 WILLIAMS ST
ROCKWALL, TX 75087

PATRICIA A MAY LIVING TRUST PATRICIA A MAY - TRUSTEES 308 WILLIAMS ST ROCKWALL, TX 75087

RESIDENT 310 WILLIAMS ST ROCKWALL, TX 75087

PEREIRA ASHLE RENEE 402 WILLIAMS ST ROCKWALL, TX 75087 NICHOLSON JACQUELYN SUE AND PAUL EDWARD 405 N FANNIN STREET ROCKWALL, TX 75087

RESIDENT 406 WILLIAMS ST ROCKWALL, TX 75087

CM FANNIN I LP 4514 TRAVIS ST STE 326 DALLAS, TX 75205 RESIDENT 501 AUSTIN ST ROCKWALL, TX 75087 RESIDENT 501 KERNODLE ROCKWALL, TX 75087

HERNANDEZ BLAS MEJIA AND ANA K 502 KERNODLE STREET ROCKWALL, TX 75087 SEREGOW JAMES AND KATHLEEN 503 N FANNIN ST ROCKWALL, TX 75087 SUMBLIN BEN III ESTATE OF TONI YEAGER, GUARDIAN 504 PRESIDIO DR ROCKWALL, TX 75087

SMITH ALAN E & JUDY ROPER SMITH 506 KERNODLE ST ROCKWALL, TX 75087 JENNIFER'S HOMES INC 519 E INTERSTATE 30 #442 ROCKWALL, TX 75087 BROWN JONATHAN R & CHRISTY A 601 KERNODLE ST ROCKWALL, TX 75087

ODOM JAY L & ALISON N 601 N FANNIN ST ROCKWALL, TX 75087 GASKIN STEVE AND MICHAEL FLANARY 602 KERNODLE STREET ROCKWALL, TX 75087

LOFLAND JANA J 603 AUSTIN ST ROCKWALL, TX 75087

FUNK TED FREDRICK AND REBECCA LYNN 604 KERNODLE ROCKWALL, TX 75087 POINTER PRICE 605 NAKOMA DR ROCKWALL, TX 75087 RESIDENT 606 KERNODLE ST ROCKWALL, TX 75087 MULLINS CHRISTOPHER CHARLES AND ARYN
ELISE
607 KERNODLE ST
ROCKWALL, TX 75087

SHIPMAN CLAY 742 RIDGE HOLLOW RD HEATH, TX 75032 Property Owner and/or Resident of the City of Rockwall:

You are hereby notified that the Historic Preservation Advisory Board will consider the following application:

Case No. H2024-006: Small Matching Grant for 501 Kernodle Street

Hold a public hearing to discuss and consider a request by Tim Herriage of Jennifer's Homes, Inc. for the approval of a <u>Small Matching Grant</u> in conjunction with a request for the replacement of a roof on a High Contributing Property being a 0.7096-acre parcel of land identified as Lot 1-R, Block 2, Buttgen Addition, City of Rockwall, Rockwall County, Texas, zoned Single-Family 7 (SF-7) District, situated within the Old Town Rockwall (OTR) Historic District, addressed as 501 Kernodle Street, and take any action necessary.

For the purpose of considering the effects of such a request, the Historic Preservation Advisory Board will hold a public hearing on <u>Thursday, May 16, 2024 at 6:00</u> <u>PM</u>. This hearing will be held in the City Council Chambers at City Hall, 385 S. Goliad Street.

As an interested property owner, you are invited to attend these meetings. If you prefer to express your thoughts in writing please return the form to:

Henry Lee

Rockwall Planning and Zoning Dept. 385 S. Goliad Street Rockwall, TX 75087

You may also email your comments to the Planning Department at planning@rockwall.com. If you choose to email the Planning Department please include your name and address for identification purposes.

Your comments must be received by <u>Thursday, May 16, 2024 at 4:00 PM</u> to ensure they are included in the information provided to the Historic Preservation Advisory Board.

Sincerely,

Ryan Miller, AICP Director of Planning & Zoning

- · - PLEASE RETURN THE BELOW FORM - · - · - · - · - · - · - · - · - · -
Case No. H2024-006: Small Matching Grant for 501 Kernodle Street
Please place a check mark on the appropriate line below:
☐ I am in favor of the request for the reasons listed below.
☐ I am opposed to the request for the reasons listed below.
Name:
Address:

<u>Tex. Loc. Gov. Code, Sec. 211.006 (d)</u> If a proposed change to a regulation or boundary is protested in accordance with this subsection, the proposed change must receive, in order to take effect, the affirmative vote of at least three-fourths of all members of the governing body. The protest must be written and signed by the owners of at least 20 percent of either: (1) the area of the lots or land covered by the proposed change; or (2) the area of the lots or land immediately adjoining the area covered by the proposed change and extending 200 feet from that area.

PLEASE SEE LOCATION MAP OF SUBJECT PROPERTY ON THE BACK OF THIS NOTICE

PURNELL ROOFING

3916 Cameron Ln Rockwall, TX 75087

Insured:

JENNIFER'S HOMES

Property:

501 KERNODLE ST

ROCKWALL, TX 75087

Estimator:

Nathan Purnell

Business:

(214) 236-6382

E-mail:

nathan@purnellroofingllc.

com

Claim Number: ARAH-00000638

Policy Number:

Type of Loss: Hail

Date of Loss: Date Inspected: 6/11/2023 9:54 AM

Date Received:

Date Entered:

11/7/2023 9:53 AM

Price List:

TXDF8X_NOV23

Restoration/Service/Remodel

Estimate:

JENNIFERSHOMES



3916 Cameron Ln Rockwall, TX 75087

JENNIFERSHOMES

Laminate Roof Removal

QUANTITY	UNIT	TAX	RCV	AGE/LIFE	COND.	DEP %	DEPREC.	ACV
1. Tear off, haul and dispose of co	mp. shingles - I	Laminated					(0.00)	1 220 02
21.65 SQ	61.89	0.00	1,339.92	0/30 yrs	Avg.	NA	(0.00)	1,339.92
The laminate roof totals 21.65 squa	ares. See roof re	eport.						
Totals: Laminate Roof Removal		0.00	1,339.92				0.00	1,339.92

Metal Shake Roof Removal

QUANTIT	Y UNIT	TAX	RCV	AGE/LIFE	COND.	DEP %	DEPREC.	ACV
2. Remove Aluminum shake/s	slate - ridge or hip	- mill finish						
187.62 LF	3.46	0.00	649.17	0/75 yrs	Avg.	NA	(0.00)	649.17
3. Remove Aluminum shake/	slate - including fe	elt - mill finish						
25.50 SC	Q 92.83	0.00	2,367.17	0/75 yrs	Avg.	NA	(0.00)	2,367.17
The metal shake roof is 25.5 s	quares. See roof re	eport.						
4. Remove Aluminum shingle	e/shake valley flas	shing	*					
68.17 LH	F 0.66	0.00	44.99	0/75 yrs	Avg.	NA	(0.00)	44.99
5. Remove Aluminum sidewa	all/endwall flashin	g - mill finish						
42.00 LH	F 0.65	0.00	27.30	0/75 yrs	Avg.	NA	(0.00)	27.30
6. Remove Aluminum rake/g	able edge trim - m	ill finish						
50.00 LI	F 0.65	0.00	32.50	0/75 yrs	Avg.	NA	(0.00)	32.50
7. Remove Additional charge	for steep roof - 10	0/12 - 12/12 sl	ope					
25.50 SC	Q 24.20	0.00	617.10	0/NA	Avg.	NA	(0.00)	617.10
Totals: Metal Shake Roof R	Removal	0.00	3,738.23				0.00	3,738.23

Coated Mod Bit Roof Removal

Q	UANTITY	UNIT	TAX	RCV	AGE/LIFE	COND.	DEP %	DEPREC.	ACV
8. Tear off, haul and	d dispose of mo	dified bitumen	roofing						
	5.61 SQ	55.80	0.00	313.04	0/20 yrs	Avg.	NA	(0.00)	313.04
The mod bit roof is	5.61 squares. Se	ee roof report.							
Totals: Coated Mo	od Bit Roof Re	moval	0.00	313.04				0.00	313.04

Gazebo Metal Shake Roof Removal

PURNELL ROOFING

3916 Cameron Ln Rockwall, TX 75087

QUANTITY	UNIT	TAX	RCV	AGE/LIFE	COND.	DEP %	DEPREC.	ACV
9. Remove Aluminum shake/s	9. Remove Aluminum shake/slate - ridge or hip - mill finish							
77.75 LF	3.46	0.00	269.02	0/75 yrs	Avg.	NA	(0.00)	269.02
10. Remove Aluminum shake	slate - including	felt - mill finish						
1.92 SQ	92.83	0.00	178.23	0/75 yrs	Avg.	NA	(0.00)	178.23
11. Remove Additional charge	for steep roof gr	eater than 12/12	2 slope					
1.92 SQ	30.04	0.00	57.68	0/NA	Avg.	NA	(0.00)	57.68
Totals: Gazebo Metal Shake Removal	Roof	0.00	504.93				0.00	504.93

Standing Seam Roof Replacement

12.	QUANTITY	UNIT							
12.		UIVII	TAX	RCV	AGE/LIFE	COND.	DEP %	DEPREC.	ACV
	Roofing felt - 15 lb.								
	55.24 SQ	35.92	40.01	2,024.23	0/20 yrs	Avg.	0%	(0.00)	2,024.23
13.	Remove Drip edge/gutter apron								
	708.08 LF	0.36	0.00	254.91	0/35 yrs	Avg.	NA	(0.00)	254.91
14.	Valley metal - (W) profile								
	81.83 LF	7.12	22.41	605.04	0/35 yrs	Avg.	0%	(0.00)	605.04
15.	Standing seam metal roofing								
	5,524.00 SF	8.91	1,877.61	51,096.45	0/75 yrs	Avg.	0%	(0.00)	51,096.45
16.	Hip / Ridge cap - metal roofing								
	351.33 LF	6.54	84.06	2,381.76	0/75 yrs	Avg.	0%	(0.00)	2,381.76
17.	Eave trim for metal roofing - 29	gauge							
	549.83 LF	3.72	64.41	2,109.78	0/75 yrs	Avg.	0%	(0.00)	2,109.78
18.	Aluminum rake/gable edge trim	- mill finisł	1						
	191.00 LF	5.29	26.00	1,036.39	0/75 yrs	Avg.	0%	(0.00)	1,036.39
19.	Neoprene pipe jack flashing for	metal roofin	ng						
	10.00 EA	64.62	24.82	671.02	0/75 yrs	Avg.	0%	(0.00)	671.02
20.	Flat roof exhaust vent / cap - go								
	4.00 EA	81.61	8.91	335.35	0/35 yrs	Avg.	0%	(0.00)	335.35
21.	R&R Flashing, 14" wide								
	23.00 LF	5.41	3.85	128.28	0/35 yrs	Avg.	0%	(0.00)	128.28
22.	Roof vent - turtle type - Metal								
	2.00 EA	68.52	3.80	140.84	0/35 yrs	Avg.	0%	(0.00)	140.84
23.	Step flashing								
	128.50 LF	10.60	20.88	1,382.98	0/35 yrs	Avg.	0%	(0.00)	1,382.98
24.	R&R Chimney flashing - average								
	1.00 EA	455.44	8.38	463.82	0/35 yrs	Avg.	0%	(0.00)	463.82
25.	R&R Chimney flashing - small								
	2.00 EA	354.34	9.42	718.10	0/35 yrs	Avg.	0%	(0.00)	718.10
26.	Additional charge for steep roof		•						
	25.50 SQ	75.11	0.00	1,915.31	0/NA	Avg.	0%	(0.00)	1,915.31
NN	IFERSHOMES						11/	7/2023	Page:

3916 Cameron Ln PURNELL ROOFING

PURNELL ROOFING

Rockwall, TX 75087

CONTINUED - Standing Seam Roof Replacement

	QUANTITY	UNIT	TAX	RCV	AGE/LIFE	COND.	DEP %	DEPREC.	ACV
27. Additional charge for steep roof greater than 12/12 slope									
	1.92 SQ	94.98	0.00	182.36	0/NA	Avg.	0%	(0.00)	182.36
Totals: Standing Replacement	Seam Roof		2,194.56	65,446.62				0.00	65,446.62

Rear Elevation

QUANTITY	UNIT	TAX	RCV	AGE/LIFE	COND.	DEP %	DEPREC.	ACV
28. Seal & paint wood siding								
80.00 SF	2.42	3.43	197.03	0/15 yrs	Avg.	0%	(0.00)	197.03
29. Mask and prep for paint - plas	tic, paper, tape	(per LF)						
48.00 LF	1.84	1.07	89.39	0/15 yrs	Avg.	0%	(0.00)	89.39
30. R&R Overhead door panel - 1	3' to 18'							
2.00 EA	626.11	76.48	1,328.70	0/35 yrs	Avg.	0%	(0.00)	1,328.70
31. Patio/pool Enclosure - Rescre-	en							
204.00 SF	1.91	8.08	397.72	0/40 yrs	Avg.	0%	(0.00)	397.72
32. Scrape the surface area & prep	o for paint							
$80.00\mathrm{SF}$	0.89	0.07	71.27	0/15 yrs	Avg.	0%	(0.00)	71.27
33. Clean overhead door & hardw	are							
1.00 EA	60.63	5.02	65.65	0/NA	Avg.	0%	(0.00)	65.65
34. Paint overhead door - 2 coats	(per side)							
1.00 EA	155.09	3.97	159.06	0/15 yrs	Avg.	0%	(0.00)	159.06
35. Seal & paint single garage doo	or opening & tr	rim						
1.00 EA	137.97	0.80	138.77	0/15 yrs	Avg.	0%	(0.00)	138.77
Totals: Rear Elevation		98.92	2,447.59				0.00	2,447.59

Debris Removal

	QUANTITY	UNIT	TAX	RCV	AGE/LIFE	COND.	DEP %	DEPREC.	ACV
36. Dumpster load - Approx. 12 yards, 1-3 tons of debris									
	1.00 EA	385.50	0.00	385.50	0/NA	Avg.	NA	(0.00)	385.50
37. Dumpster load - Approx. 30 yards, 5-7 tons of debris									
	1.00 EA	623.57	0.00	623.57	0/NA	Avg.	NA	(0.00)	623.57

JENNIFERSHOMES 11/7/2023 Page: 4

PURNELL ROOFING

3916 Cameron Ln Rockwall, TX 75087

CONTINUED - Debris Removal

QUANTITY	UNIT TA	K RCV	AGE/LIFE	COND.	DEP %	DEPREC.	ACV
Totals: Debris Removal	0.00	1,009.07				0.00	1,009.07
Line Item Totals: JENNIFERSHOMES	2,293.48	74,799.40				0.00	74,799.40

[%] - Indicates that depreciate by percent was used for this item

[M] - Indicates that the depreciation percentage was limited by the maximum allowable depreciation for this item

JENNIFERSHOMES

11/7/2023

Page: 5

PURNELL ROOFING

3916 Cameron Ln Rockwall, TX 75087

Summary for Dwelling

Line Item Total	72,505.92
Material Sales Tax	2,288.46
Cleaning Mtl Tax	0.02
Subtotal	74,794.40
Cleaning Sales Tax	5.00
Replacement Cost Value	\$74,799.40
Net Claim	\$74,799.40

Nathan Purnell













CITY OF ROCKWALL

HISTORIC PRESERVATION ADVISORY BOARD CASE MEMO

PLANNING AND ZONING DEPARTMENT

385 S. GOLIAD STREET • ROCKWALL, TX 75087

PHONE: (972) 771-7745 • EMAIL: PLANNING@ROCKWALL.COM

TO: Historic Preservation Advisory Board

DATE: June 20, 2024

APPLICANT: Gary and Carol Byrd

CASE NUMBER: H2024-011; Certificate of Appropriateness (COA) for 403 E. Kaufman Street

SUMMARY

Hold a public hearing to discuss and consider a request by Gary and Carol Byrd for the approval of a <u>Certificate of Appropriateness (COA)</u> for the demolition of an existing single-family home and three (3) existing accessory buildings on a <u>Medium Contributing Property</u> being a 0.2850-acre parcel of land identified as Lot 5B, Block 5, Griffith Addition, City of Rockwall, Rockwall County, Texas, zoned Single Family 7 (SF-7) District, situated within the Old Town Rockwall (OTR) Historic District, addressed as 403 E. Kaufman Street, and take any action necessary.

BACKGROUND

The 792 SF single-family home -- situated on the subject property at 403 E. Kaufman Street -- was constructed circa 1965 utilizing the Bungalow architectural style within the Old Town Rockwall (OTR) Historic District. According to the 2017 Historic Resource Survey, the home was constructed with Minimal Traditional style influences and is classified as a Medium Contributing Property. A property that is assigned the Medium Contributing classification is defined as having most, but not all, of the historical character and integrity of a Contributing Property with some of this being lost through alterations to the home. In this case, the exterior of the home -- specifically the siding, roof, and windows -- all appear to be materials that are not original to the home. The subject property was annexed prior to 1911 based on the April 1911 Sanborn Maps. According to the January 3, 1972 zoning map the subject property was zoned Single-Family 3 (SF-3) District. At some point between January 3, 1972 and May 16, 1983 the subject property was rezoned from a Single-



FIGURE 1: MAY 2024

Family 3 (SF-3) District to Single-Family 7 (SF-7) District. The property has remained zoned Single Family (SF-7) District since this date. According to the Rockwall Central Appraisal District (RCAD), situated on the subject property is the 792 SF single-family home that was constructed in 1965, one (1) detached garage, and one (1) accessory structure -- being 300 SF and 240 SF -- constructed in 1979. In addition, the 2017 Historic Resource Survey indicates that there was an additional garage constructed circa 1965 on the subject property.

PURPOSE

The applicants -- Gary and Carol Byrd -- are requesting approval of a Certificate of Appropriateness (COA) for the demolition of the existing single-family home and three (3) existing accessory buildings situated on the subject property.

ADJACENT LAND USES AND ACCESS

The subject property is located at 403 E. Kaufman Street. The land uses adjacent to the subject property are as follows:

North: Directly north of the subject property is Lofland Park, which is a 1.377-acre public park owned by the City of Rockwall. Beyond this is are two (2) parcels of land (i.e. 308 & 310 Williams Street) developed with single-family

homes and zoned Single-Family 7 (SF-7) District. While 308 Williams Street is classified as a *Non-Contributing Property*, 310 Williams Street is classified as a *Low Contributing Property*. North of this is Williams Street, which is identified as a *Minor Collector* on the City's Master Thoroughfare Plan contained in the OURHometown Vision 2040 Comprehensive Plan.

South: Directly south of the subject is E. Kaufman Street, which is identified as a R2U (i.e. residential, two [2] lane, undivided roadway) on the City's Master Thoroughfare Plan contained in the OURHometown Vision 2040 Comprehensive Plan. Beyond this is the boundary of the Old Town Rockwall (OTR) Historic District. South of this is a 0.5740-acre parcel of land (i.e. 406 E. Kaufman Street) developed with a commercial business (i.e. AT&T) and zoned General Retail (GR) District.

East: Directly east of the subject property is one (1) vacant parcel of land (i.e. 405 E. Kaufman Street) and seven (7) parcels of land (i.e. 501, 503, 505, 601, 605 E. Kaufman Street and 201, 203 N. Clark Street) developed with single-family homes. All of these parcels are classified as Non-Contributing Properties and are zoned Single-Family 7 (SF-7) District. Beyond this is N. Clark Street, which is identified as a Minor Collector on the Master Thoroughfare Plan contained in the OURHometown Vision 2040 Comprehensive Plan.

<u>West</u>: Directly west of the subject property is the boundary for the Old Town Rockwall (OTR) Historic District. Beyond this are three (3) parcels of land (*i.e.* 305, 307, 401 E. Kaufman Street) developed with single-family homes and zoned Downtown (DT) District. West of this is are two (2) parcels of land (*i.e.* 202 & 204 N. Fannin Street) developed with commercial businesses (*i.e.* Watersedge Counseling and T&T Color Supply) and zoned Downtown (DT) District. Beyond this is N. Fannin Street, which is identified as a Minor Collector on the Master Thoroughfare Plan contained in the OURHometown Vision 2040 Comprehensive Plan.




FIGURE 2: LOCATION MAP

CHARACTERISTICS OF THE PROJECT

On May 23, 2024, the applicants -- *Gary and Carol Byrd* -- submitted a request for a Certificate of Appropriateness (COA) proposing to demolish the existing 792 SF single-family home along with the three (3) existing accessory structures situated on the subject property. The applicants have indicated that the purpose of this request is to allow for the future construction of a new craftsman style single-family home. The photos below have been provided by the applicants and show the current condition of all the structures situated on the subject property.











FIGURE 3: APPLICANT PHOTOS

CONFORMANCE TO THE HISTORIC DISTRICT GUIDELINES & CITY'S CODES

According to Subsection 06.03(F), Certificate of Appropriateness (COA) for Alteration or New Construction, of Article 05, District Development Standards, of the Unified Development Code (UDC), "(t)he provisions of this ordinance [Historic Overlay (HOV) District] shall apply only to those properties ... which meet the following criteria: [1] either be a designed historical landmark or be wholly or partially located within a designated historic district, and [2] either be a contributing property as defined by Subsection B or be located within 200-feet of a contributing property." In this case, the subject property meets all of the criteria for a property that would require a Certificate of Appropriateness (COA). Specifically, it is situated wholly within the Old Town Rockwall (OTR) Historic District and is designated as a Medium Contributing Property. In addition, Section 06, Certificate of Appropriateness (COA), of Article 11, Development Applications and Review Procedures, of the Unified Development Code (UDC) states that "(a)ny person carrying out any work that requires a building permit for exterior alteration, restoration, reconstruction, new construction, moving or demolition of a property within a historic district that is visible must first obtain a Certificate of Appropriateness (COA) from the Historic Preservation Advisory Board (HPAB)..." Based on this, the applicant's scope of work requires a Certificate of Appropriateness (COA) from the Historic Preservation Advisory Board (HPAB).

Section 10, Demolition Criteria, of Appendix D, Historic Preservation Guidelines, of the Unified Development Code (UDC) states "(d)emolition of a structure would be allowed if: (A) The building has lost its architectural and historical integrity and importance, and its removal will not result in a negative, less appropriate visual effect on the Historic District; or (B) A structure does not contribute to the historical or architectural character and importance of the Historic District (e.g. a Non-Contributing structure), and its removal will result in a positive appropriate visual effect on the Historic District; or (C) There is an imminent threat to the health, safety and welfare to the surrounding residents and/or property because of an unsafe condition that constitutes an emergency ..." In this case, the structures: [1] do not appear to have any architectural or historical significance to the subject property, and [2] its removal will not result in a negative, less appropriate visual effect on the Historic District. Specifically, it appears that the majority of the historic integrity of the structures on the subject property have been lost due to renovations over the years. Based on this there does not appear to be any issues with granting the applicant's request to remove the existing home or accessory structures; however, a Certificate of Appropriateness (COA) request is a discretionary decision for the Historic Preservation Advisory Board (HPAB). Staff should note that an additional Certificate of Appropriateness (COA) and Specific Use Permit (SUP) for Residential Infill in an Established Subdivision will be required for the proposed new single-family home prior to the issuance of a building permit.

NOTIFICATIONS

On June 4, 2024, staff mailed 17 property owner notifications to all property owners and occupants within 200-feet of the subject property. At the time this case memo was prepared, staff had not received any notices returned regarding the applicant's request.

CONDITIONS OF APPROVAL

If the Historic Preservation Advisory Board (HPAB) chooses to approve the request for a <u>Certificate of Occupancy (COA)</u>, staff would propose the following conditions of approval:

- (1) The applicant will be required to apply for a demolition permit through the Building Inspections Department; and,
- (2) Any construction resulting from the approval of this request shall conform to the requirements set forth by the Unified Development Code (UDC), the International Building Code (IBC), the Rockwall Municipal Code of Ordinances, city adopted engineering and fire codes and with all other applicable regulatory requirements administered and/or enforced by the state and federal government.



HISTORIC PRESERVATION ADVISORY **BOARD APPLICATION**City of Rockwall

STAFF USE ONLY	
CASE NUMBER	C 384 1974 1974
<u>NOTE:</u> THE APPLICATION IS NO THE CITY UNTIL THE PLANNING	T CONSIDERED ACCEPTED BY DIRECTOR HAS SIGNED BELOW.
DIRECTOR OF PLANNING	
DATE RECEIVED	
RECEIVED BY	C BERNER STORE

Planning and Zoning Department 385 S. Goliad Street Rockwall, Texas 75087	DATE RECEIVED: RECEIVED BY:				
APPLICATION: CERTIFICATE OF APPROPRIATENESS (COA) LOCAL LANDMARK EVALUATION & DESIGNATION BUILDING PERMIT WAIVER & REDUCTION PROGRAM SMALL MATCHING GRANT APPLICATION SPECIAL DISTRICTS [SELECT APPLICABLE]: OLD TOWN ROCKWALL HISTORIC (OTR) DISTRICT PLANNED DEVELOPMENT DISTRICT 50 (PD-50) SOUTHSIDE RESIDENTIAL NEIGHBORHOOD OVERLAY (SRO) DISTRICT DOWNTOWN (DT) DISTRICT	CONTRIBUTING STATUS [SELECT APPLICABLE]: LANDMARKED PROPERTY HIGH CONTRIBUTING PROPERTY MEDIUM CONTRIBUTING PROPERTY LOW CONTRIBUTING PROPERTY NON-CONTRIBUTING PROPERTY CURRENT LAND USE OF THE SUBJECT PROPERTY: RESIDENTIAL COMMERCIAL				
PROPERTY INFORMATION [PLEASE PRINT]					
ADDRESS 403 E. Kaufman Ro	CKWall, TX 75087				
SUBDIVISION	LOT BLOCK				
OWNER/APPLICANT/AGENT INFORMATION [PLEASE PRINT/CHE	CK THE PRIMARY CONTACT/ORIGINAL SIGNATURES ARE REQUIRED]				
IS THE OWNER OF THE PROPERTY THE PRIMARY CONTACT? $rac{f M}{f M}$ YES $\; lue{\;$	APPLICANT(S) IS/ARE: ☑ OWNER ☐ TENANT ☐ NON-PROFIT ☐ RESIDENT				
CHECK THIS BOX IF OWNER AND APPLICANT ARE THE SAME.	OTHER, SPECIFY:				
OWNER(S) NAME GARY & Carol Byrd	APPLICANT(S) NAME Same				
RCCKWall, TX 75032	ADDRESS				
PHONE 214-850-3342	PHONE				
E-MAIL Carolann byrda gmail. com	E-MAIL				
SCOPE OF WORK/REASON FOR EVALUATION REQUEST [PLEASE PRINT]				
	W CONSTRUCTION ADDITION DEMOLITION HER, SPECIFY:				
ESTIMATED COST OF CONSTRUCTION/DEMOLITION OF THE PROJECT (IF APPLICABLE	E): \$ ~approx 7,000 demo. New house ~ 450.				
PROJECT DESCRIPTION. IN THE SPACE PROVIDED BELOW OR ON A SEPARATE SHE FOR <i>LOCAL LANDMARK EVALUATION & DESIGNATION</i> REQUESTS INDICATE ANY A SIGNIFICANCE, PRESENT CONDITIONS, STATUS, CURRENT OR PAST USE(S), ETC. S PROPERTY ARE SUBMITTED WITH THIS APPLICATION.	DDITIONAL INFORMATION YOU MAY HAVE CONCERNING THE PROPERTY, HISTORY,				
We have purchased the lot a	t 403. E. Kaufman. We are				
working with a builder for pr	ans on a craftman type				
working with a builder for pr house. We intend to demo	the existing house + the				
3 small sheds (no foundation) on the property, as				

OWNER & APPLICANT STATEMENT [ORIGINAL SIGNATURES REQUIRED]

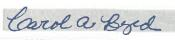
I ACKNOWLEDGE THAT I HAVE READ THIS APPLICATION AND THAT ALL INFORMATION CONTAINED HEREIN IS TRUE AND CORRECT TO THE BEST OF MY KNOWLEDGE. FURTHERMORE, I UNDERSTAND THAT IT IS NECESSARY FOR ME OR A REPRESENTATIVE TO BE PRESENT AT A PUBLIC HEARING FOR THIS CASE TO BE APPROVED.


OWNE	R'S	SIGI	VΔ	TU	IRF

well.



APPLICANT'S SIGNATURE







City of Rockwall Planning & Zoning Department 385 S. Goliad Street Rockwall Towns 75097

Rockwall, Texas 75087 (P): (972) 771-7745 (W): www.rockwall.com

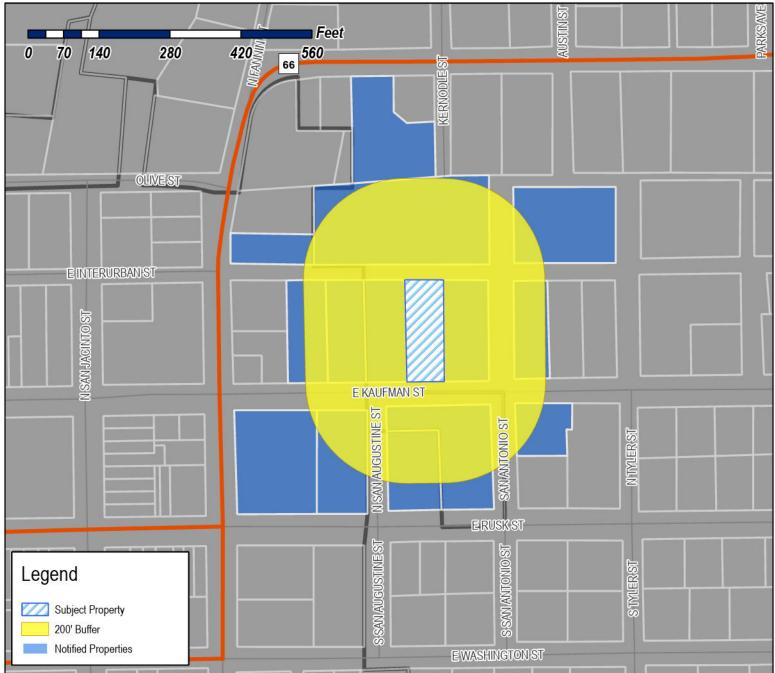
The City of Rockwall GIS maps are continually under development and therefore subject to change without notice. While we endeavor to provide timely and accurate information, we make no guarantees. The City of Rockwall makes no warranty, express or implied, including warranties of merchantability and fitness for a particular purpose. Use of the information is the sole responsibility of the user.





The City of Rockwall GIS maps are continually under development and therefore subject to change without notice. While we endeavor to provide timely and accurate information, we make no guarantees. The City of Rockwall makes no warranty, express or implied, including warranties of merchantability and fitness for a particular purpose. Use of the information is the sole responsibility of the user.





Case Number: H2024-011

Case Name: COA for Medium Contributing Property

Case Type: Historic

Zoning: Single-Family 7 (SF-7) District

Case Address: 403 E. Kaufman Street

Date Saved: 6/3/2024

For Questions on this Case Call: (972) 771-7745



RESIDENT 102 N FANNIN ST ROCKWALL, TX 75087

MORGAN MARY FRANCES COLEY 180 SAN ANTONIO STREET ROCKWALL, TX 75087

RESIDENT 302 N FANNIN ST ROCKWALL, TX 75087

HIS COVENANT CHILDREN INC 303 E RUSK ROCKWALL, TX 75087 KRONTZ CHRISTIAN MICHAEL & JILLIAN ABIGAIL WRIGHT 305 E KAUFMAN ST ROCKWALL, TX 75087

ERUDITE INCORPORATED 305 E RUSK ST ROCKWALL, TX 75087

WILLESS JAMES L 307 E KAUFMAN ST ROCKWALL, TX 75087 PATRICIA A MAY LIVING TRUST PATRICIA A MAY - TRUSTEES 308 WILLIAMS ST ROCKWALL, TX 75087

GODINEZ RAUL K AND 401 E KAUFMAN ST ROCKWALL, TX 75087

WEST CHRISTOPHER AND 401 EAST RUSK ROCKWALL, TX 75087 KNIGHT MOONEY VICKIE SUE & HERMAN KNIGHT 403 E KAUFMAN ST ROCKWALL, TX 75087

RESIDENT 405 E KAUFMAN ST ROCKWALL, TX 75087

RESIDENT 406 E KAUFMAN ROCKWALL, TX 75087 BOSS MORRIS E & DEBRA KAY 408 RIDGEVIEW DR ROCKWALL, TX 75087 BARTON SHANNON G 501 E. KAUFMAN ROCKWALL, TX 75087

SOUTHWESTERN BELL TELEPHONE CO ATTN: PROPERTY TAX DEPT 1010 PINE, 9E-L-01 ST. LOUIS, MO 63101 RUTH DOWER LIVING TRUST DATED JUNE 3,
2014
RUTH DOWER TRUSTEE
PO BOX 871239
MESQUITE, TX 75187

Property Owner and/or Resident of the City of Rockwall:

You are hereby notified that the Historic Preservation Advisory Board will consider the following application:

Case No. H2024-011: Certificate of Appropriateness for 403 E. Kaufman Street

Hold a public hearing to discuss and consider a request by Gary and Carol Byrd for the approval of a <u>Certificate of Appropriateness (COA)</u> for the demolition of an existing single-family home and three (3) existing accessory buildings on a Medium Contributing Property being a 0.2850-acre parcel of land identified as Lot 5B, Block 5, Griffith Addition, City of Rockwall, Rockwall County, Texas, zoned Single Family 7 (SF-7) District, situated within the Old Town Rockwall (OTR) Historic District, addressed as 403 E. Kaufman Street, and take any action necessary.

For the purpose of considering the effects of such a request, the Historic Preservation Advisory Board will hold a public hearing on <u>Thursday, June 20, 2024 at 6:00</u> <u>PM</u>. This hearing will be held in the City Council Chambers at City Hall, 385 S. Goliad Street.

As an interested property owner, you are invited to attend these meetings. If you prefer to express your thoughts in writing please return the form to:

Angelica Guevara

Rockwall Planning and Zoning Dept. 385 S. Goliad Street Rockwall, TX 75087

You may also email your comments to the Planning Department at planning@rockwall.com If you choose to email the Planning Department please include your name and address for identification purposes.

Your comments must be received by <u>Thursday, June 20, 2024 at 4:00 PM</u> to ensure they are included in the information provided to the Historic Preservation Advisory Board.

Sincerely,

Ryan Miller, AICP Director of Planning & Zoning

- · - PLEASE RETURN THE BELOW FORM - · - · - · - · - · - · - · - · - · -
Case No. H2024-011: Certificate of Appropriateness for 403 E. Kaufman Street
Please place a check mark on the appropriate line below:
☐ I am in favor of the request for the reasons listed below.
☐ I am opposed to the request for the reasons listed below.
Name:
Address:

Tex. Loc. Gov. Code, Sec. 211.006 (d) If a proposed change to a regulation or boundary is protested in accordance with this subsection, the proposed change must receive, in order to take effect, the affirmative vote of at least three-fourths of all members of the governing body. The protest must be written and signed by the owners of at least 20 percent of either: (1) the area of the lots or land covered by the proposed change; or (2) the area of the lots or land immediately adjoining the area covered by the proposed change and extending 200 feet from that area.

PLEASE SEE LOCATION MAP OF SUBJECT PROPERTY ON THE BACK OF THIS NOTICE







LEGEND

FENCE POST

CM CONTROLLING

AC AIR CONDITIONER

PE POOL EQUIPMENT

POWER POLE

IRON FENCE

BARBED WIRE

EDGE OF ASPHALT

EDGE OF GRAVEL

SALAS

STONE

CONCRETE

COVERED AREA

Harly Land

△ OVERHEAD ELECTRIC

- O 1/2" ROD FOUND ⊗ 1/2" ROD SET T' ROD FOUND
- 1" PIPE FOUND
- T TRANSFORMER PAD COLUMN
- ▲ UNDERGROUND

OVERHEAD ELECTRIC OVERHEAD ELECTRIC SERVICE

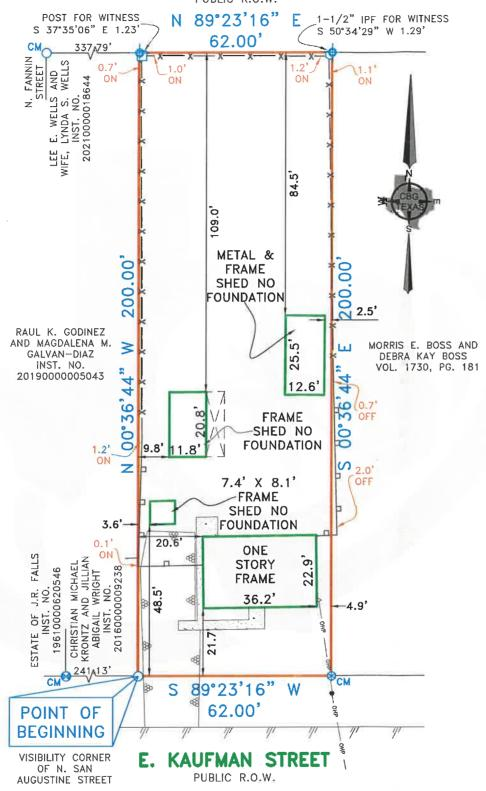
CHAIN LINK WOOD FENCE 0.5' WIDE TYPICAL

DOUBLE SIDED WOOD FENCE

EXCEPTIONS:

E. INTERURBAN STREET

PUBLIC R.O.W.



This survey is made in conjunction with the information provided by Allegiance Title Drawn By: Company. Use of this survey by any other parties and/or for other purposes shall be at user's own risk and any loss resulting from other use shall not be the responsibility of the undersigned. This is to certify that I have on this date made a careful and accurate survey on the ground of the subject property. The plat hereon is a correct and accurate representation of the property lines and dimensions are Scale: 1" = 30'

Date: 05/17/2024 as indicated; location and type of buildings are as shown; and EXCEPT AS SHOWN, there are no visible and appare

nt encroachinents of proffusions of the ground.	<
Accepted by:	GF NO.: ALG-1705-
Purchaser	_3017052400350-J
Purchaser	Job No. 2407462

Being a tract of land situated in the Benjamin F. Boydston Survey, Abstract No. 14, Rockwall County, Texas, same being a tract of land conveyed to Vickie Sue Knight-Mooney, by deed recorded in Volume 306, Page 180, Deed Records of Rockwall County, Texas, and being more particularly described by metes and bounds as follows:

403 E. Kaufman Street

BEGINNING at a 1/2 inch iron rod found for corner, said corner being in the North line of East Kaufman Street (Public Right-of-Way), same being the Southeast corner of that tract of land conveyed to Raul K. Godinez and Magdalena M. Galvan-Diaz, by deed recorded in instrument No. 2019000005043, Deed Records of Rockwall County, Texas, from which a 1 inch iron rod found at the southern common corner of that tract of land conveyed to J.R. Falls, by deed recorded in Instrument No. 19610000620546. Deed Records of Rockwall County, Texas, and that tract of land conveyed to Christian Michael Krontz and Jillian Abigail Wright, by deed recorded in Instrument No. 2016000009238, Deed Records of Rockwall County, Texas, bears South 89 degrees 23 minutes 16 seconds West, a distance of 241.13

THENCE North 00 degrees 36 minutes 44 seconds West, along the East line of said Godinez/Galvan-Diaz Tract, a distance of 200.00 feet to a point for corner, said corner being in the South line of East Interurban Street (Public Right-of-Way), from which a 1/2 inch iron rod found for witness at the Northwest corner of that tract of land conveyed to Lee E. Wells and wife, Lynda S. Wells, by deed recorded in Instrument No. 20210000018644. Deed Records of Rockwall County, Texas, bears South 89 degrees 23 minutes 16 seconds West, a distance of 337.79 feet, and from which a post found for witness bears South 37 degrees 35 minutes 06 seconds East, a distance of

THENCE North 89 degrees 23 minutes 16 seconds East, along the South line of said East Interurban Street, a distance of 62.00 feet to a point for corner, said corner being the Northwest corner of that tract of land conveyed to Morris E. Boss and Debra Kay Boss, by deed recorded in Volume 1730, Page 181, Deed Records of Rockwall County, Texas, from which a 1-1/2 inch iron pipe found for witness bears South 50 degrees 34 minutes 29 seconds East, a distance of 1.29 feet;

THENCE South 00 degrees 36 minutes 44 seconds East, along the West line of said Boss tract, a distance of 200.00 feet to a 1 inch iron pipe found for corner, said corner being in the North line of said East Kaufman Street, same being the Southwest corner of said Boss Tract;

THENCE South 89 degrees 23 minutes 16 seconds West, along the North line of said East Kaufman Street, a distance of 62.00 feet to the POINT OF BEGINNING and containing 12,400.00 square feet or 0.28 acres of land.

419 Century Plaza Dr., Ste. 210 Houston, TX 77073 214.349.9485

F 214.349.2216 Firm No. 10194280 ww.chatxllc.com



BEARINGS, EASEMENTS AND BUILDING LINES ARE BY RECORDED PLAT UNLESS

FLOOD NOTE: According to the F.I.R.M. No. 48397C0040L, this property does lie in Zone X and DOES NOT lie within the 100 year flood zone

Date:

WRV



















